Durham Rare Plant Register 2013 Covering VC66 and the Teesdale part of VC65



JOHN L. DURKIN MSc. MCIEEM BSBI Recorder for County Durham 25 May Avenue. Winlaton Mill, Blaydon, NE21 6SF durkinjl@aol.com www.durhamnature.co.uk

Contents

Introduction to the rare plants register

Notes on plant distribution and protection

The individual species accounts in alphabetical order

Site Index

First published 2010. This is the 2013, third edition. Improvements in this edition include-

- An additional 10% records, most of these more recent and more precise.
- ✤ New colour coded maps produced from DMAP.
- This edition is "regionally aligned", that is, several species which are county rare in Northumberland, but were narrowly rejected for the Durham first edition, are now included.

Cover picture—Spring Gentian at Widdybank Fell.

Introduction

Many counties are in the process of compiling a County Rare Plant Register, to assist in the study and conservation of their rare species. The process is made easier if the county has a published Flora and a strong Biological Records Centre, and Durham is fortunate to have Gordon Graham's Flora and the Durham Wildlife Trust's "Recorder" system. We have also had a Biodiversity project, based at Rainton Meadows, which until 2013 carried out conservation projects to protect the rare species. It is hoped that the "RPR" will act as a stimulus for local botanists to make special efforts to improve the database by recording these species. The register will be used to increase our understanding of the status and distribution of the rare species, and to aid and promote their conservation.

This account is based mainly on the "Flora and Vegetation of County Durham", the recording effort that has gone into the Botanical Society of the British Isles "Atlas 2000" project, the considerable survey effort at the Durham Biodiversity Partnership, and recent records by the Darlington and Teesdale Naturalists Field Club, the Northumbria natural History Society and the author. New records, amendments and updates are very welcome.

Species Covered

Two groups of vascular plant species are included. Firstly, the nationally rare species listed in the BSBI/IUCN list. These are classified as "Critically Endangered", "Endangered", "Near Threatened", "Rare", "Vulnerable" and "Scarce". Durham has an exceptionally large number of these, 136 in all, because of the importance of the Teesdale flora. These species are mainly those that were listed in the "Red Data Book "and in "Scarce Plants in Britain". These two publications give ecological information on the species covered, which will is not repeated here.

Secondly, to cover species of local rather than national importance, a species qualifies as "locally rare" if it has been recorded in three or less sites in the countyor "locally scarce" species with less than 10 sites in the county. This would include about 100 species in Durham.

For the purposes of the current edition, I am excluding some casual, hortal and/or introduced species, and some species that have not been recorded for some time. The lists would otherwise, for example, include many long-extinct ballast aliens.

"Critical"species of *Rubus* are not included in this edition.

A "site" has also been defined as a "Wells" site. A "Wells" site is a floating kilometre square, so that, for example, most of the rare species in Hawthorn Dene have a single Wells site there, even though plants may be on both sides of a kilometre grid line or may be present in two "tetrads". The number of Wells sites gives a better indication of a plant's scarcity.

Information Given

For all of BSBI/IUCN listed species and for some of the Locally Rare species the following details are given-

Common name Scientific Name National Status Local Status Range in Durham Significance of the Durham population. Site Records with location, recorder and year. Protection status of the current sites County map of locations

If appropriate for selected species-Photograph of plant in local habitat.

Geographical Area

The Durham Rare Plant Register covers the Watsonian Vice County of Durham, numbered as "66", plus the Teesdale area of VC65. The VC65 area is included because it is now part of the administrative county of Durham, and because the important Upper Teesdale National Nature Reserve is bisected by the VC boundary. This nationally important botanical area holds a large proportion of the British populations of a number of Red Data Book species, with most of these occurring on both sides of the Tees. The Upper Teesdale NNR also holds most or all of the English distribution of several species of predominantly Scottish distribution, such as Scottish Asphodel, Alpine Willowherb and Alpine Meadow Rue. Sites in VC65 are indicated as such in the text.

Contributors

The Register is compiled by John Liam Durkin, from about 500,000 records including many extracted from "Recorder" by Keith Cunningham, from Gordon Graham's Durham Flora, from Andy McLay's survey of Gateshead district, Darlington and Teesdale Naturalists Field Club, the Natural History Society of Northumbria, contributions from many recorders via the BSBI system, and from other written sources. These records have been compiled into the "Mapmate" recording system and the BSBI on-line database. There are about 6500 records of the selected are species.


The Alchemilla species notes follow the text of articles written recently by Dr Margaret Bradshaw. Many of the Upper Teesdale records are, of course, also from Dr Bradshaw.

Photographs that have no credits are by John Durkin. Several high quality photographs were kindly provided by UKWildflowers.com; these and other contributions are individually credited.

National Categories	
Critically Endangered	5
Endangered	14
Near Threatened	23
Rare	7
Scarce	50
Vulnerable	34
Total	133
Local Categories	
Locally rare	36
Locally scarce	75
Total	111

Range

Where the range is given as "Upper Teesdale NNR", this means that the entire range in Durham is within the National Nature Reserve. "Upper Teesdale" means Teesdale above Middleton, "Teesdale" means below Middleton. "Dales" means the plant occurs in the west of the county, in Teesdale, Weardale, and/or the Derwent Valley. "Lowland" covers the east of the county. "Both Limestones" means that the plant grows on both the Carboniferous Limestones of the west of the county, and the Magnesian Limestone of the east.



Oblong Woodsia, Woodsia ilvensis in Teesdale

The Species Accounts; Introduction

Text

The text is intentionally brief, and usually summarises distribution and highlights any trends. More details of historic records and recorders can be found in the Durham Flora. More details of the biology of these species can be found in the Vascular Plants Red Data Book and in Scarce Plants in Britain.

The species are listed in alphabetical order and mostly follow Stace 4.

The Records

For each species, a table of the most recent record for each grid reference is given. The grid references vary considerably in definition- most are to the nearest 100m, a few are only to 1 kilometre, and many of the most recent are GPS readings accurate to less than 10 metres. In time, all of the modern records will be at 10 metre accuracy, unless there is a good reason for not publicising this.

For most taxa, only records since 1980 are listed.

Some of tables are quite large, particularly for *Sesleria* and for the *Alchemillas*. The option of excluding these tables in favour of a map and description was rejected. Though they take up a lot of space, they reflect the importance of Durham for rare species.

Protected Status of Sites

Each row in the tables of records is background coloured according to the protected status of the site-

- Most of the records are from NNRs and SSSIs, and are uncoloured/white.
- Local Wildlife Sites, formerly known as County Wildlife Sites or Sites of Nature Conservation Importance, are coloured in green.
- Sites with no protected status are coloured red, for danger !

There are several uncertainties here. Some records, particularly older ones, could be inside or outside the designated site. For most of the LWSs, there are not easily accessible, up to date boundary maps. LWSs are currently being reviewed by local authorities, so there may be changes in the pipeline.

In the current assessment, about 60% of the listed records are in SSSIs/NNRs. Just over 20% are in Local Wildlife Sites, and just under 20% are in sites with no designation.

Being within a designated site is not the whole picture for the conservation of a rare species, but it's a good start. There are some discrepancies in the protection afforded to different species, and these are highlighted below and in the species accounts.

Recorders

Some of the	recorders' names have been abbreviated-
CNFC	Cleveland Naturalists Field Club
DTNFC	Darlington and Teesdale Naturalists Field Club
DWT	Durham Wildlife Trust
GGG	Rev. Gordon Graham
JWHH	Professor J W Heslop Harrison
NNU	Northern Naturalists Union

The Maps

All of the species are mapped at 1 km or 2km level, using DMAP. Dark green squares are records since 2000, light green squares are 1990-1999, and yellow squares are older records, from all periods. The squares are centred on the grid reference, and may overlap. Note that this is different, and more accurate, than the maps of earlier editions, which simply mapped monads and tetrads.

Sometimes the maps show quite distinct declines in the distribution of a species- see, for instance, *Primula farinosa* and *Astragalus danicus*. In the rare cases of expanding ranges, this is covered in the text.

Species with a distribution solely in the west "NY" part of the county or in the eastern part of County Durham are mapped with larger scale maps of the relevant part of the county, and on a one kilometre basis, again with dark green squares showing records since 2000.

Significant Populations

Durham has significant populations of a number of nationally rare and scarce species-

Species		Proportion in Durham
Alchemilla acutiloba	Starry Lady's Mantle	100%
Alchemilla glomerulans	Clustered Lady's Mantle	More than 15%
Alchemilla monticola	Velvet Lady's Mantle	100%
Alchemilla subcrenata	Large-toothed Lady's Mantle	100%
Bartsia alpine	Alpine Bartsia	More than 30%
Epipactis atrorubens	Dark Red Helleborine	More than 60%
Helianthemum	Teesdale Rockrose	100%
oelandicum levigatum		
Maianthemum bifolium	May Lily	More than 30%
Minuartia stricta	Teesdale Sandwort	100%
Potentilla fruticosa	Shrubby Cinquefoil	About 70%
Saxifraga hirculus	Marsh Saxifrage	More than 50%
Sesleria caerulea	Blue Moor Grass	More than 20%
Viola rupestris	Teesdale Violet	More than 30%

Significant Sites

Several sites within the county have numbers of nationally rare and scarce species. The Upper Teesdale NNR is large and species-rich, and is easily the best area in the county for these species, and perhaps the best in England.

Area	Status	Rare & Scarce Species
Upper Teesdale	NNR/SSSI	46
Durham Coast	NNR/SSSI	14
Castle Eden	NNR	7
Dene		
Thrislington	NNR	6
Cassop Vale	NNR	6
Winch Bridge	No status (see	5
Crags	below)	
Hawthorn Dene	SSSI	5
Bishop	SSSI	4
Midddleham		
Quarry		
Deepdale Wood	LWS	3
Other SSSIs	SSSI	1 or 2.



Upper Teesdale, confluence of the River Tees and the Harwood Beck

Deficient Site Protection

Several species have site protection which seems inadequate for their status. The most notable are Rock Whitebeam *Sorbus rupicola* and May Lily *Maianthemum bifolium*.

The main site for Rock Whitebeam, with two thirds of its North Pennine population, has no protection at all, though the cliffs on which it grows also have four other RPR species; *Sesleria caerulea*, *Asplenium pachyrachis*, *Potentilla fruticosa* and *Juniperus communis*.

The only site for May Lily is just a Local Wildlife Site, with the boundary drawn too tightly around the plant's location, so that it could easily be adversely affected by forestry operations nearby. *Crepis mollis* is found in the adjoining woodlands.

Several species, notably Wood Barley, Downy Currant, Dog Violet, Greater Butterfly Orchid and Intermediate Wintergreen are well covered at the Local Wildlife Site level, but lacking in SSSI sites. The Intermediate Wintergreen LWSs in Hamsterley Forest are drawn too tightly around the currently known locations.



The county's least protected rare species site, the Rock Whitebeam cliffs at Winch Bridge.

Local Authority areas

Most of the area covered in this register lies in the modern county of Durham. There are also six smaller local authority areas, in the more urban areas. These are Gateshead, South Tyneside, Sunderland, Hartlepool, Stockton and Darlington. Each has its own selection of plants that are national and county rarities.

South Tyneside National

- Blue Moor Grass *Sesleria caerulea* and Purple Milk Vetch *Astragalus danicus* are found on several magnesian limestone sites, though the latter seems to have declined.
- Perennial Flax *Linum perenne* is abundant at its longestablished Harton Downhill site, and occasional on the nearby coastal cliff grasslands.
- Tubular Water Dropwort *Oenanthe fistulosa* is frequent at its Boldon Flats site, and has established well at several other sites to which it was introduced by transplanting turves from Boldon Flats around 1990.
- Wall Germander *Teucrium chamaedrys* has been known for over a century at Marsden Old Hall Quarry.
- Annual Knawel Scleranthus annuus grows at Souter Lighthouse.

County

- Sea Spleenwort *Asplenium marinum* is locally frequent on the sea cliffs at Marsden and Whitburn, with about half of its county population here.
- Water Chickweed *Myosoton aquaticum* has its only county site at Temple Park.
- Dropwort *Filipendula vulgaris* has its county HQ in the Cleadon Hills/Marsden area.

All of these sites with national or county rarities are SSSIs or LWSs.

Sunderland National

- Blue Moor Grass *Sesleria caerulea,* Pale St Johns Wort *Hypericum montanum,* Frog Orchid *Dactylorhiza viride* and Purple Milk Vetch *Astragalus danicus* are found on several magnesian limestone sites.
- Dark Red Helleborine *Epipactis atrorubens* was formerly recorded at High Moorsley, a site which has subsequently been in unfavourable management.
- Downy Currant *Ribes spicatum* is present at Herrington Hill Wood.
- Good King Henry Chenopodium bonus-henricus has several records.

County

• Common Broomrape Orobanche minor is present at two brownfield sites.

All of these sites with national or county rarities are SSSIs or LWSs.

Gateshead National

- Wood Barley *Hordelymus europaeus* and Downy Currant *Ribes spicatum* are both present, in a number of woodlands, particularly in the ancient semi-natural woods of the Derwent Valley.
- Narrow-lipped Helleborine *Epipactis leptochila* grows on the banks of the River Tyne between Wylam and Clara Vale. This is the only county site.
- Annual Knawel *Scleranthus annuus* grows on sandy soils around Pathhead Quarry.
- Stag's Horn Clubmoss *Lycopodium clavatum* grows on two lowland heath sites, at Gibside and at Marley Hill.
- White Mullein, Verbascum lychnitis, grows at Tyne Yard railway sidings.
- Field Garlic Allium oleraceum is occasional at Wylam and Ryton Willows.
- Good King Henry Chenopodium bonus-henricus has several records.

County

- Sheeps Bit *Jasione montana* has a precarious existence at its only site in North East England, on the edge of a sand quarry.
- Southern Marsh Orchid *Dactylorhiza praetermissa* can still just be detected at one of its two county sites, though the majority of orchids here are now hybrids with other *Dactylorhiza* orchids.
- Common Broomrape *Orobanche minor* is sometimes frequent in a field adjacent to former sand quarries.
- Knotted Hedge Parsley *Torilis nodosa* was recorded from a churchyard in east Gateshead.
- Royal Fern *Osmunda regalis* has been re-introduced to its historic site at Lintzford Wood.
- Greater Bladderwort *Utricularia vulgaris* has been known from the Glebe Pond, at Ryton Willows SSSI, for 200 years, and at Stargate Ponds more recently

All of these sites with national or county rarities are SSSIs or LWSs, with the exception of Common Broomrape, Knotted Hedge Parsley, and White Mullein.

Hartlepool National

- Purple Milk Vetch *Astragalus danicus* is found on several magnesian limestone and coastal sites.
- Dune Helleborine *Epipactis dunensis,* and Spring Cinquefoil *Potentilla tabernaemontani* are present at Hart Warren. For both of these species, this is the only county site. Burnt Orchid *Neottinea ustulata* is also present at Hart Warren, one of only two county sites.
- Tubular Water Dropwort *Oenanthe fistulosa* and *Viola canina* are present near the mouth of Crimdon Dene. The violet has also been recorded from Sunderland Lodge Wood.
- Birds Eye Primrose *Primula farinosa* grows at Beacon Hill.
- Pale St Johns Wort *Hypericum montanum* grows on the Hart Warren Railway Embankment.
- Frog Orchid Dactylorhiza viride grows at Hart Station.
- Atriplex longipes x prostrata has been recorded at Greatham Marsh.
- Sea-heath *Frankenia laevis* has been reported from the edge of Seal Sands. This has yet to be confirmed. This would be the only site in the region.
- Sand Soft Brome *Bromus hordaceus thominii* has been recorded from North Gare.

County

- Tufted Sedge *Carex elata* has been recorded at Black Wood Marsh, High Stotfold and Elwick Hall.
- Long-bracted Sedge Carex extensa has been recorded at Hartlepool Slake.
- Slender Spike-rush *Eleocharis uniglumis* has been recorded in the area around Seal Sands.
- Common Gromwell *Lithospermum officinale* grows at Hart Warren and around Crimdon Denemouth.
- Field Gromwell *Lithospermum arvense* grows at Hart Warren.

- Wild Clary *Salvia verbenaca* has been known for many years around the Horseshoe Tunnel area. This is the ony county site.
- Knotted Hedge Parsley *Torilis nodosa* has been recorded at Greatham.
- Spring Vetch *Vicia lathyroides* has been recorded at Seaton Sands, and there are older coastal records from north of Hartlepool. These are the only recent county sites.
- Southern Marsh Orchid *Dactylorhiza praetermissa* has been recorded at Seaton Sands, one of only two county sites.
- Sea Holly *Eryngium maritimum* has re-colonised North Sands, after an absence of 60 years.

All of these sites with national or county rarities are SSSIs or LWSs, except for Sea Heath and Slender Spike-rush.

Stockton

For historic reasons, this account only covers the area north of the River Tees and a few hectares south of the river at the Barrage.

National

- Purple Milk Vetch *Astragalus danicus* has been recorded at Greenabella Marsh.
- Frog Orchid *Dactylorhiza viride* has several records for Billingham Bottoms, though none are recent.
- Common Cudweed *Filago vulgaris* has been recorded from further up the Billigham Beck Valley.
- Tubular Water Dropwort *Oenanthe fistulosa* has several records from the Billingham Beck/Billingham Bottoms area.
- *Atriplex longipes x prostrata* has been recorded at Greatham Marsh and in the former bed of the Old Tees near the barrage.
- Field Garlic Allium oleraceum is occasional on the banks of the Tees.
- Good King Henry Chenopodium bonus-henricus has several records.

County

- Clustered Bellflower *Campanula glomerata* has been recorded at Thorpe Thewles, though few if any of the County's records of this plant are native sites.
- Knotted Hedge Parsley *Torilis nodosa* is found at several places at Cowpen Marsh.
- Slender Spike-rush *Eleocharis uniglumis* has been recorded in the area around Seal Sands.
- Orpine Sedum telephium grows at Urlay Nook.

All of these sites with national or county rarities are SSSIs or LWSs, except for *Atriplex longipes x prostrata* and Orpine.

- Tubular Water Dropwort Oenanthe fistulosa is present at Hell Kettles ponds.
- Downy Currant *Ribes spicatum* grows at the Tees Banks Woods at Coniscliffe.
- White Mullein, *Verbascum lychnitis*, grows on the old Stockton-Darlington railway track.
- Field Garlic Allium oleraceum has been recorded at Heighington.
- Good King Henry Chenopodium bonus-henricus has several records.

County

- Common Broomrape *Orobanche minor* has been recorded at a former railway brownfield site.
- Great Fen Sedge *Cladium mariscus* has been present at Hell Kettles, its only county site, for at least 200 years.
- Slender Spike-rush *Eleocharis uniglumis* is another species found at the very rich Hell Kettles SSSI.
- Brookweed *Samolus valerandi* has been recorded at Low Dinsdale. Though not recorded recently, it may still be there.

All of these sites with national or county rarities are SSSIs or LWSs, except for White Mullein, Common Broomrape site, and Field Garlic.

The Species Accounts, Alphabetical List

White background =SSSI, Green =LWS, Red = no status



Birds Eye Primroses, a very pale form at Widdybank.

Alchemilla acutiloba Starry Lady's Mantle

National Status	Vulnerable
County Status	Declining

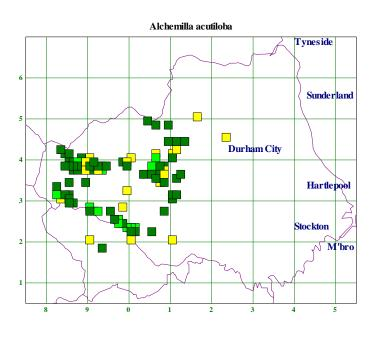
The account of this species follows the text of a recent review by Margaret Bradshaw.

A. acutiloba is a Northern Montane European species that grows in Teesdale and in Weardale. It has been known to be in Teesdale since 1946 but was not collected in Weardale until 1951 when Bradshaw found a dense colony, determined by Walters, on the disturbed ground near the new Burnhope reservoir dam.

In the 1950s it was very frequent in some meadows and on road and rail verges in Weardale but not as common in these habitats in Teesdale. It is also known in a scatter of sites, mostly roadsides to the east and north. There are several recent discoveries in the NZ14, Lanchester area.

Since the mid 20th century this species has become much scarcer in both Dales. In the meadows, the records of *A. acutiloba* in Teesdale have been reduced from 20 visited sites (of 27 originally identified) to 16 and in Weardale from 164 to 82, losses of 20% and 50% respectively.

These losses amount to 80% overall. There have been even greater losses in both Dales from roadside and rail-side habitats and from certain meadows.



Teesdale sites

reesuale	51105		
			K Bowie, K
		A689, High	Cunning-
		Burnt Hills, S	ham, Frank
2001	NY840417	verge	Daly.
			K Bowie, K
		A689, near	Cunning-
		Mill Hills, N	ham, Frank
2001	NZ117356	verge	Daly.
		А689, орр	K Bowie, K
		Mount	Cunning-
		Pleasant, N	ham, Frank
2001	NY840418	verge	Daly.
		А689, орр	K Bowie, K
		Mount	Cunning-
		Pleasant, S	ham, Frank
2001	NY837420	verge	Daly.
		B6277, S of	K Bowie, K
		Langdon	Cunning-
11-Jun-		Beck Bridge,	ham, Frank
03	NY854311	east verge	Daly.
		B6277, S of	K Bowie, K
		Langdon	Cunning-
		Beck Bridge,	ham, Frank
04-Jul-03	NY853310	west verge	Daly.
25-Jun-			Wigginton,
96	NY865396	Bellhill	Dr M.J.
		Harwood	
12/07/06	NY8529	Beck	G Young
25-Jun-	NY868395	Blackdene	Wigginton,
96	NY869393		Dr M.J.
01/09/02	NY84003195	Bowes Close	M Bradshaw
24-Jul-99		Rowlood	M Bradshaw
	NY905280	Bowlees Brockers Gill	
26/06/91	NY920271		GGG
09/09/03	NY91852725	Brockers Gill	M Bradshaw
		Brockers Gill	Graham,
Jun-89	NY921272	Meadow	Rev G.G.
		Burncroft	K Bowie, K
		Farm, near	Cunning-
		retaining	ham Frank
13-Jun-		wall, south	Daly, John
02	NY987241	verge	Durkin.
		Causeway	
07-Jul-05	NY85333868	Road	Jane Young
22/08/00	NZ07103573	Chatterley	M Bradshaw
31-Jul-07	NZ127360	Coal Road	K Cunningham
28/06/02	NY84924150	Cornriggs	M Bradshaw
,, -=		Cornriggs	
30-Jun-		Meadows	Baines,
09	NY846416	SSSI	Miriam
55		Towdy Potts,	
23-Jun-		edge of	J O'Reilly &
08	NZ064358	meadow	Fiona Corby
			-
29/06/07	NZ00892232	Eggleston	K Cunningham

31-Jul-99	NZ00902321	Eggleston	M Bradshaw
30-Jul-99	NZ00552345	Eggleston	М
	NZ00952320		Bradshaw
	NZ01002315		
20/02/00	NY97812468	Egglochurp	M Bradshaw
30/08/99		Egglesburn	
31-Jul-99 18/06/07	NY98252450	Egglesburn Field Head	M Bradshaw John
18/06/07	NY915375	гіеїй пеай	O'Reilly
	NY915377		Onemy
	NY916376		
	NY916377		
	NY917376		
	NY917377		
Jun-90	NZ011230	Folly Top	GGG
Jun-89	NZ012231	Folly Top	GGG
21/06/00	NZ01502265	Folly Top	M Bradshaw
		Hannah's	Cleveland
11-Jun-		Meadows	Naturalists
05	NY9318	SSSI	Field Club
			Natural
2009	NY82733324	Harwood	England
16-Jun-		Harwood	Μ
00	NY85973030	Beck	Bradshaw
		Heathery	M
28/06/02	NY84734162	Cleugh	Bradshaw
13-Jul-07	NY850418	High Greenfield	John O'Beiller
			O'Reilly
17-Jul-07 26-Jun-	NY879381	High Prys	J O'Reilly
26-Jun- 96	NY829315	Honey Pot	Wigginton, Dr M.J.
08/10/06	NZ05102264	Kinninvie	M Bradshaw
		Kinninvie	M Bradshaw
08/10/06 30-Jun-	NZ05102265	Langdon	M
00	NY85303113	Beck	Bradshaw
		Langdon	Natural
2009	NY841319	Beck	England
26-Jun-		Langdon	Wigginton,
96	NY853312	Beck	Dr M.J.
		Langdon	м
2000	NY85603450	Common	Bradshaw
		Low Rigg	
11-Jul-08	NY859392	meadow	Fiona Corby
			K Bowie, K
		Low Thatch	Cunning-
17-May-		Lea, north	ham F Daly,
02	NY963255	verge	J Durkin.
18-Jun-	NV006282	Meadow nr	John O'Bailly
07	NY996382	Bushy Flat	O'Reilly
		Middlehope Bank, north	K Bowie, K Cunningham
2001	NY885405	verge	Frank Daly.
		10.80	

27-Jun- 05		Middle End	
05		Middleton in	М
31-Jul-99	NY97052550	Teesdale	Bradshaw
25-Jun-			Wigginton,
96	NY871391	Newhouse	Dr M.J.
		Newhouse to	
		Burtreeford	
12-Jul-05	NY86793938	Road	Jane Young
		River Tees,	
		up-river	
		from	Ann &
_		Cronkley	Gordon
12-Jul-06	NY8629	Bridge	Young
		Road verge	John
03/06/08	NY909389	Scutter Hill	O'Reilly
		Stotley Hall,	K Bowie, K
		north verge E	Cunning-
		of metalled	ham F Daly,
20/06/02	NY969255	road.	J Durkin.
		Toby Hill	K Bowie, K
		Farm,	Cunning-
17/05/02	NIV002244	entrance, S	ham F Daly,
17/05/02	NY982244	verge	J Durkin.
20/00/00	NY84096	Verge E of Greenhills	John O'Reilly
26/06/09	31936		O'Reilly
08/07/92	NY990238	Eggleston	GGG
4004	NN/04 7272	West	Graham,
1991	NY917273	Brockers Gill	Rev G.G.
4000	NW04 022704	West	M
1999	NY91822721	Brockers Gill	Bradshaw
09/09/03	NY90452795	Winch Bridge	M Bradshaw

NY95052728 High Dyke to Jane Young

Wear Sites

	•	A689, W of	K Bowie,
		Stanhope,	K Bowle, Keith
		south	Cunningham
2001	NY985394	verge	Frank Daly.
2000	NZ10203149	Bedburn	M Bradshaw
2000	NZ10893142	Bedburn	M Bradshaw
24-Jul-99	NZ10853140	Bedburn	M Bradshaw
24-301-33	11210055140	Broadwood	John
16-Jun-08	NZ038363	Quarry	O'Reilly
			, Wigginton,
25-Jun-96	NY932376	Brotherlee	Dr M.J.
		Doctor's	
22-Aug-00	NZ07453535	Gate	M Bradshaw
24-Aug-00	NY94103805	Eastgate	M Bradshaw
2000	NY94103807	Eastgate	M Bradshaw
2000	NY94273808	Eastgate	M Bradshaw
24-Aug-00	NY94303808	Eastgate	M Bradshaw
24-Aug-00	NY94353812	Eastgate	M Bradshaw
25-Jun-96	NY932382	Eastgate	Wigginton, Dr M.J.
2000	NZ10023048	Hamsterley	M Bradshaw
02-Aug-03	NZ100305	Hamsterley	M Bradshaw
29/05/00	NZ101306	Hamsterley	M Bradshaw
2000	NZ11003100	Hamsterley	M Bradshaw
24-Jul-99	NZ11203135	Hamsterley	M Bradshaw
2000	NZ11203137	Hamsterley	M Bradshaw
24-Jul-99	NZ11303135	Hamsterley	M Bradshaw
18-Jun-07	NY910378	, Haswicks	J O'Reilly
18-Jun-07	NY911379	Haswicks	J O'Reilly
17-Jun-06	NY848384	Ireshopeburn	M Bradshaw
01/05/07	NY852389	Ireshopeburn	M Bradshaw
24-Jun-00	NY86583890	Ireshopeburn	M Bradshaw
28-Aug-99	NY869378	Ireshopeburn	M Bradshaw
24-Jun-00	NY84154170	Lanehead	M Bradshaw
02/09/10	NZ087385	Redgate Quarry	A McLay
05-Jul-07	NZ08603411	Shull	K Cunningham
2000	NY86913738	St John's	M Bradshaw
	NY87563746	Chapel	
	NY88733812		
		St John's	M Bradshaw
24-Jun-00	NY87303835	Chapel	
24-Jul-99	NY87553740	St John's	M Bradshaw
	NY886383	Chapel	
	NY87973822		
	NY88753810		
	NY88603845		
		St John's	M Bradshaw
09-Sep-03	NY88603830	Chapel	
10-Jun-00	NY89603452	Swinhope	M Bradshaw
		Burn	

		Swinhope	M Bradshaw
09-Sep-06	NY89573462	Burn	
2002	NY89583455	Swinhope	M Bradshaw
	NY89583460	Head	
		Tunstall	Graham,
19-Aug-97	NZ064408	Reservoir	Rev G.G.
		Tunstall	Wigginton,
25-Jun-96	NZ063408	Reservoir	Dr M.J.
25-Jun-96	NZ074377	Waskerley Burn	Wigginton, Dr M.J.
23-Jun-90 24-Jun-00	NY85413948	Wearhead	M Bradshaw
24-Jun-00	NY85503948	Wearhead	M Bradshaw
24-Jun-00	NY85573955	Wearhead	M Bradshaw
29/05/00	NY85453949	Wearhead	M Bradshaw
	NY85533952	Wearhead	M Bradshaw
29/05/00 2000		West	M Bradshaw
2000	NY86603900	Blackdene	IN DIAUSIIAW
	NY86653951		
	NY86733948		
27-Jul-99	NY86803931	Most	M Bradshaw
27-Jui-99	NY86653955	West Blackdene	IVI Bradsnaw
	NY86753950		
30-Jul-99	NY86803935	West Blackdene	M Bradshaw
1999	NY92353800	Westgate	M Bradshaw
	NY91153785	Westgate	M Bradshaw
30-Aug-99	NY91173790	Westgate	M Bradshaw
30-Aug-99 03-Sep-99		Westgate	M Bradshaw
03-3ep-33	NY91103785	Westgate	IVI DI aŭsilavv
	NY91533779	-	
	NY91703777	-	
2000	NY918377	Wostgata	M Bradshaw
2000 07-Jun-00	NY91153788	Westgate Westgate	M Bradshaw
07-Juli-00	NY90903801	wesigate	IVI DI aŭsilaw
	NY91003907	-	
24 4	NY91173785		M Due dels esse
24-Aug-00	NY90853880	Westgate	M Bradshaw
	NY90973869	-	
	NY91003905	-	
	NY91003915	-	
	NY91243788	-	
	NY92553802		
09-Sep-03	NY91153795	Westgate	M Bradshaw
09-Sep-03	NY91603770	Westgate	M Bradshaw
2000	NZ06713829	Wolsing-	M Bradshaw
	NZ07203619	ham	
	NZ07273570		
2002	NZ07493530	Wolsingham	M Bradshaw
03-Sep-99	NZ05723820	Wolsing-	M Bradshaw
	NZ06753828	ham	
	11200733828		
	NZ07053838		

naw
naw
naw
naw
ey 🛛
ey 🛛
ey 🛛
v
· y

Derwent Valley Sites

		Muggles-	_
		wick	John
24-Jul-07	NZ046490	Woods	O'Reilly
		Waskerley	
		way,	Northern
		Rowley to	Naturalists'
		Hownsgill	Union
21/05/04	NZ0948	Viaduct	Meetings
		Horsley-	Keith
		hope	Cunning-
05-Jul-11	NZ0648	Ravine	ham
			Keith
		Derwent	Cunning-
20-Jul-06	NZ05654905	Gorge NNR	ham

Alchemilla filicaulis filicaulis Slender Lady's Mantle

National Status	None
County Status	Rare

17 Jun 2006	NY9012	Crooks o'	Robson, Craig
	2495	Green Fell	

Alchemilla glomerulans Clustered Lady's Mantle

National Status	Vulnerable
County Status	Declining

The account of this species follows the text of a recent review by Margaret Bradshaw.

This species has an Arctic–Alpine distribution, in Scotland mostly above 615m and in the North of England near to the southern limit of its distribution as low as 250m. Walters found *A. glomerulans* when he visited Teesdale in 1947, it is now known in meadows, meadow-type vegetation by the Tees and hill grassland up to 676m in VC 69 and also in four adjacent meadows in Teesdale which were not included in the original survey and in a meadow and on a verge in VC 70. It was found by Bradshaw in one meadow and on a nearby railway cutting in Weardale in the 1950s and it is still at the latter site.

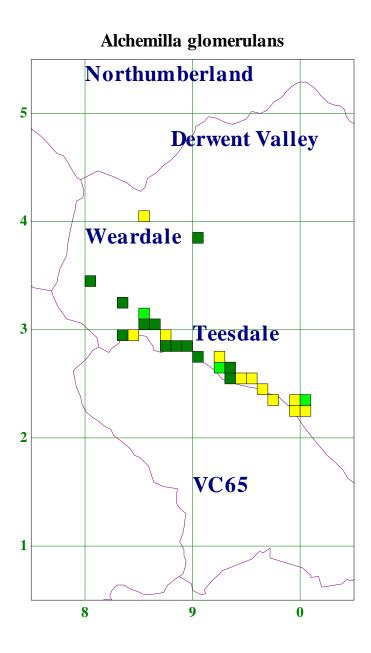
The main areas of distribution of *A. glomerulans* are in Scotland where it is scarce. In England it is on the southern fringe of its range.

It is absent from the Lakes and has become scarcer in both Craven and the Durham Dales. The loss of the Pennine plants would constitute a serious contraction of its range.

Like the meadow species the records of *A. glomerulans* in Teesdale have decreased, from 74 in the 1950s to 14 (including 4 recent finds in a group of fields not covered in the original survey), a loss of 82%. In Weardale it has gone from the meadow leaving just the railway cutting site, a loss of 50%. Some losses are from meadows, one due to ploughing, but it is the sites, usually with single plants, in close grazed hill pastures that have decreased the most.



Photographed in County Durham by UKWildflowers.com



Weardale	Site
----------	------

16-Oct-00 NY90903801	Westgate	M Bradshaw
----------------------	----------	------------

Teesdale Sites

09/09/03NY93602550BreckholmM Bradsh29-Aug-02NY83722956Cronkley ScarM Bradsh2009NY808341Dale HeadNatural English14-Jun-00NY93302634Dent BankM Bradsh09-Sep-03NY93302620Dent BankM Bradsh09-Sep-03NY93602590Dent BankM Bradsh08-Jun-00NY93152615Dent BankM BradshNY933261NY933262Dent BankM Bradsh	law gland law
2009NY808341Dale HeadNatural English14-Jun-00NY93302634Dent BankM Bradsh09-Sep-03NY93302620Dent BankM Bradsh09-Sep-03NY93602590Dent BankM Bradsh08-Jun-00NY93152615Dent BankM BradshNY933261NY933261NY933261NY933261	gland Naw
14-Jun-00NY93302634Dent BankM Bradsh09-Sep-03NY93302620Dent BankM Bradsh09-Sep-03NY93602590Dent BankM Bradsh08-Jun-00NY93152615Dent BankM BradshNY933261NY933261NBRADShNBRADSh	aw
09-Sep-03NY93302620Dent BankM Bradsh09-Sep-03NY93602590Dent BankM Bradsh08-Jun-00NY93152615Dent BankM BradshNY933261NY933261NBNB	
09-Sep-03NY93602590Dent BankM Bradsh08-Jun-00NY93152615Dent BankM BradshNY933261NY933261Dent BankM Bradsh	aw
09-Sep-03NY93602590Dent BankM Bradsh08-Jun-00NY93152615Dent BankM BradshNY933261NY933261NY933261NY933261	
08-Jun-00 NY93152615 Dent Bank M Bradsh NY933261	aw
NY933261	aw
141333202	
2009 NY863308 East Under Natural	
Hurth England	
111004300	
Eggleston 20-Sep-91 NZ001234 Burn M Bradsh	1214/
	-
Corth	
N10/302030	
09-Sep-03 NY88052860 Force Garth M Bradsh	
Force Garth M Bradsh 10-Jun-04 NY87752840 Pasture	aw
	N/
20-Jun-00 NY8332 Harwood Schober, Holwick M Bradsh	
27-Aug-07 NY88852828 Head Bridge	
Holwick M Bradsh	aw
20-Jun-02 NY89052830 Head Bridge	
Holwick M Bradsh	aw
28-Jun-02 NY89952825 Head Bridge Harwood	
12/07/06 NY8530 beck G Young	
Langdon	
Beck bridge, Jones,	
21-Jun-99 NY8531 near Vincent	
04-Jun-08 NY909273 River Tees John O'R	eilly
08-Jun-00 NY935262 Middleton M Bradsh	
NY93592593 in Teesdale	
07-Jun-00 NY93602555 Middleton M Bradsh	aw
NY93682553 in Teesdale	
Middleton M Bradsh	aw
16-Oct-00 NY93682595 in Teesdale	
Sedlington	_
Farm, Graham,	Rev
02-Jun-81 NY858400 Cowshill G G. Woodside	
1997 NY929269 Farm Sykes, M	
West Under M Bradsh	
09-Sep-03 NY86303090 Hurth	
31-May- Widdybank	
07 NY83842990 Farm John O'R	
16-Jul-07 NY89822821 Winch Bridge M Bradsh	-
09-Sep-03 NY90452775 Winch Bridge M Bradsh	aw

Alchemilla monticola Velvet Lady's Mantle

National Status Endangered County Status

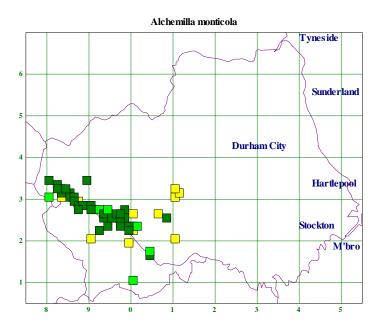
The account of this species follows the text of a recent review by Margaret Bradshaw.

A. monticola is a Northern Montane European species that grows in Teesdale and in Weardale.

The Teesdale presence of *A. monticola* was first known in 1922 and Walters (1947) found it to be frequent in meadows and on roadsides and this was still the case in the 1950s. In upper Weardale, Bradshaw found one colony on a verge in a side valley – still there in 2006 – and many plants to the east, around Hamsterley Village Green on the south side of the valley.

Since the mid 20th century this species has become much scarcer in both Dales. The records for *A. monticola* in Teesdale have declined from 330 to 63. At Hamsterley the plants have been destroyed due to tidying of the Green, but the very small colony of plants at the other Weardale site survive.

These losses amount to 97%. There have been even greater losses in both Dales from roadside and rail-side habitats and from certain meadows





Photographed in County Durham by UKWildflowers.com

Teesdale Sites

		B6277	
		Rdside W of	Margaret
01/09/02	NY84413186	Mile Post 14	Bradshaw
		B6277, adj	Ka itala
		to	Keith
		Greenhills	Bowie,
		road	Keith
		junction, N	Cunningham
11/06/03	NY841319	verge	Frank Daly.
		B6277,	
		Bowes	K Bowie, K
		Close, NE	Cunningham
04-Jul-03	NY834325	verge.	Frank Daly.
		B6277,	
		north of	
		Langdon	K Bowie, K
		Beck Bridge,	Cunningham
11/06/03	NY853310	east verge	F Daly.
		B6277, NW	Keith
		of Bowes	
		Close, NE	Bowie,
		verge above	Keith
		retaining	Cunningham
07-Jul-03	NY833326	wall	Frank Daly.
		B6277, NW	K David K
		of Peases	K Bowie, K
		Cottage, NE	Cunningham
04-Jul-03	NY824336	verge	F Daly.
		B6277, SE of	K Bowie, K
		Lingy Hill,	Cunningham
04-Jul-03	NY830329	NE verge.	F Daly.
		B6277, S of	
		Langdon	K Bowie, K
11-Jun-		Beck Bridge,	Cunningham
03	NY854311	east verge	F Daly.
24/06/00	NY94702385	Bowbank	M Bradshaw
,,			Dradonaw

31/08/02	NY83403230	Bowes Close	M Bradshaw
09/09/03	NY83403236	Bowes Close	M Bradshaw
24/06/00	NY90102873	Bowlees	M Bradshaw
16/10/00	NY90502795	Bowlees	M Bradshaw
24-Jul-99	NY905280	Bowlees	M Bradshaw
09/09/03	NY93602550	Breckholm	M Bradshaw
26/06/91	NY920271	Brockers Gill	GGG
09-Sep-	NY91702710	Brockers Gill	M Bradshaw
03	NY91852725	Meadow	
13-Jun- 02	NY987241	Burncroft Farm, near retaining wall, S verge	K Bowie, K Cunningham F Daly, J Durkin.
			Natural
2009	NY809340	Dale Head	England
02/06/79	NY937258	Dent Bank	M Bradshaw
05-Jun-	NV0222C2	Dont Doub	
08 16-Oct-	NY932263	Dent Bank Dent Bank	J O'Reilly M Bradshaw
00	NY93202613	Dent Bank	
	NY933261	Dent Bank	M Bradshaw
09-Sep- 03	NY93252610	Dent Bank	IVI Drausnaw
	NY93302620	Dest Dest	
14-Jun- 00	NY93102615	Dent Bank	M Bradshaw
00	NY93212655		
	NY93252630		
	NY93302634		
	NY934262		
	NY93452615		
	NY93522594		
	NY935262		
2009	NY863308	East Under	Natural
	NY864308	Hurth	England
	NY864309		
08-Oct- 06	NY97692480	Egglesburn Bridge	M Bradshaw
2002	NY98802403	Egglesburn Bridge	M Bradshaw
08-Jul-92	NY990238	Eggleston	GGG
22-Jul-99	NY983244	Eggleston	M Bradshaw
16/10/00	NY98802405	Eggleston	M Bradshaw
16/10/00	NY99952350	Eggleston	M Bradshaw
16/10/00	NZ00452355	Eggleston	M Bradshaw
16/10/00	NY98122545	Eggleston	M Bradshaw
	NY98152452	Burn	
20-Jul-03	NZ00222377	Eggleston Burn	M Bradshaw
			Upper
06 Ман		Elatte	Teesdale
06-May- 06	NZ043172	Flatts Wood	Botany Group
Jun-90	NZ043172 NZ011230	Folly Top	GGG
Juli-90	112011230	rolly top	000

27-Jun-			Wigginton,
96	NZ012231	Folly Top	Dr M.J.
	NZU12231	Folly Top	
26-Jun-			Wigginton,
96	NY823333	Force Foot	Dr M.J.
14-Jun-	NY87702878	Force	M Bradshaw
00	NY879286	Garth	
	NY87982858		
	NY88052855		
15-Jun-	11100052055	Force Garth	M Bradshaw
00	NY87902876		
17-Jul-03		Force	M Bradshaw
17-Jui-05	NY877273		IVI DI dUSI dW
	NY87932850	Garth	
	NY88022872		
09/09/03	NY88052860	Force Garth	M Bradshaw
09/09/03	NY87752835	Force Garth	M Bradshaw
03/03/03	11107752005	Force	M Bradshaw
10-Jun-		Garth	IN Braushaw
04	NY87752840	Pasture	
22-Jun-	11107732040		M Bradshaw
00	NY86103032	Forest-in-	IVI DI dUSI dW
		Teesdale Forest-in-	M Bradshaw
09-Sep-	NY86003030	Teesdale	IVI Bradshaw
03	NY86652990	reesuare	
	NY86803020		
		Forest-in-	Natural
2009	NY856302	Teesdale	England
2009	NY82533347	Harwood	Natural
	NY83043293		England
	11103043233	Harwood	Margaret
01 1.1.02	NIVODOCODO		Bradshaw
01-Jul-03	NY82353250	Beck	
16-Jun-		Harwood	Margaret
00	NY85973030	Beck	Bradshaw
		Heatherlea opposite	K Bowie, K
		view point	Cunningham
20-Jun-		car park, N	Frank Daly,
02	NY977248	verge.	John Durkin.
04-Jun-		Holwick -	John
08	NY903270	road verge	O'Reilly
22-Aug-		Langdon	M Bradshaw
22-Aug- 00	NY85303115	Beck	
00	1103303113	Langdon	Natural
2009	NY841319	Beck	
			England
26/06/09	NY83528	Meadow by beck SW of	John
	31822	Greenhills	O'Reilly
26.1	NUCCOS		
26-Aug-	NY96197	Meadow	John & Clare
06	25172	east of	O'Reilly
	NY962250	Middleton	
30/06/09	NY84272	Meadow	John
	32080	south of	O'Reilly
	NY84292	Red Wing	
	32050	_	
	NY84255	1	
	32054		
	52054	I	

26 1	NIV/00C77		Labor
26-Jun- 09	NY83677 32036	meadow west of	John O'Reilly
09	52050	Greenhills	OREIIIY
09-Jun-	NY943254	Meadow	Fiona Corby
08	111945254	west of	riona corby
•••	NY944255	Middleton	
24/06/00	NY93752630	Middle Side	M Bradshaw
26-Jun-		inidale side	Wigginton,
96	NY931268	Middle Side	Dr M.J.
01-May-	_	Middleton	
00	NY93522598	in Teesdale	M Bradshaw
14-Jun-		Middleton	M Bradshaw
00	NY936263	in Teesdale	
16-Oct-		Middleton	M Bradshaw
00	NY93682553	in Teesdale	
24-Jun-	NY93692614	Middleton	M Bradshaw
00	NY93702615	in Teesdale	
	NY937261		
23-Jun-	NY93682595	Middleton	M Bradshaw
00	NY93732626	in Teesdale	
09-Sep-	NY96002520	Middleton	M Bradshaw
03	NY96422515	in Teesdale	
	NY96202525		
15-Jun-	NY96212520	Middleton	M Bradshaw
00	NY96252515	in Teesdale	
	NY96352513		
	NY96452513		
	NY96452513		
	NY95952520		
16-Jun-	NY96252505	Middleton	M Bradshaw
00	NY96432507	in Teesdale	
	NY96452510		
	NY98152788		
22-Aug-		Middleton	M Bradshaw
00	NY96722613	in Teesdale	
16-Oct-	NY93602555	Middleton	M Bradshaw
00	NY97352520	in Teesdale	
23-Jun-		New House	John
09	NY85843022	meadow	O'Reilly
24/05/03	NY91702722	Newbiggin	M Bradshaw
2009	NY843318	Near	Natural
	NY843319	Langdon	England
	NY846317	Beck	
26-Aug-		Pasture E of	John & Clare
06	NY957252	Middleton	O'Reilly
2009	NY836320	Harwood	Natural
	NY839319	Beck	England
02-Jul-09	NY82721	Verge by	John
	33254	Peases	O'Reilly
		Cottage	
02-Jul-09	NY82408	Verge E of	John
	33324	Force Foot	O'Reilly

		Verge near	J O'Reilly, M
01-Jun-		Stotley	Bradshaw,
08	NY972264	Grange	L Robinson
02-Jul-09	NY82591	Verge S of	John
02-Jui-05	33444	Hill Top	O'Reilly
20 1		•	-
30-Jun-	NY84830	Verge	John
09	31712	south east	O'Reilly
	NY84803	of Red	
	31734	Wing	
	NY84769		
	31738		
	NY84703		
	31762		
	NY84665		
	31776		
	NY84615		
	31804		
	NY84497		
	31860 NY84463		
	NY84463 31872		
	NY84454		
	31876		
	51870		K Bowie, K
		Romaldkirk,	Cunningham
27-Jun-		north of	F Daly, J
02	NY992224	Beer Beck, south verge	Durkin.
02	111352224	South verge	Wigginton,
26/06/96	NY949275	Snaisgill	Dr M.J.
30-Jun-	NY96602623	Stotley	M Bradshaw
00	NY96722623	Grange	
16-Jun-		Stotley	M Bradshaw
00	NY96722625	Grange	
27-Aug-		Stotley	M Bradshaw
07	NY96732629	Grange	
		Stotley	
		Hall, north	K Bowie, K
		verge E of	Cunningham
20-Jun-		metalled	Frank Daly,
			FIALIK Daly,
02	NY969255	road.	John Durkin.
02 26/06/09	NY969255 NY84095	road. Verge E of	• •
			John Durkin.
	NY84095	Verge E of	John Durkin. John
	NY84095	Verge E of Greenhills	John Durkin. John O'Reilly
26/06/09 24/06/00	NY84095 31936 NY867299	Verge E of Greenhills West Blackdene West	John Durkin. John O'Reilly
26/06/09 24/06/00 16/10/00	NY84095 31936	Verge E of Greenhills West Blackdene	John Durkin. John O'Reilly M Bradshaw M Bradshaw
26/06/09 24/06/00 16/10/00 27-Jun-	NY84095 31936 NY867299 NY91822721	Verge E of Greenhills West Blackdene West Brockers Gill West Force	John Durkin. John O'Reilly M Bradshaw M Bradshaw John
26/06/09 24/06/00 16/10/00	NY84095 31936 NY867299	Verge E of Greenhills West Blackdene West Brockers Gill	John Durkin. John O'Reilly M Bradshaw M Bradshaw John O'Reilly
26/06/09 24/06/00 16/10/00 27-Jun-	NY84095 31936 NY867299 NY91822721	Verge E of Greenhills West Blackdene West Brockers Gill West Force Garth	John Durkin. John O'Reilly M Bradshaw M Bradshaw John O'Reilly K Bowie, K
26/06/09 24/06/00 16/10/00 27-Jun- 07	NY84095 31936 NY867299 NY91822721	Verge E of Greenhills West Blackdene West Brockers Gill West Force Garth N verge W	John Durkin. John O'Reilly M Bradshaw M Bradshaw John O'Reilly K Bowie, K Cunningham
26/06/09 24/06/00 16/10/00 27-Jun- 07 20-Jun-	NY84095 31936 NY867299 NY91822721 NY876288	Verge E of Greenhills West Blackdene West Brockers Gill West Force Garth N verge W of West	John Durkin. John O'Reilly M Bradshaw M Bradshaw John O'Reilly K Bowie, K Cunningham F Daly, J
26/06/09 24/06/00 16/10/00 27-Jun- 07 20-Jun- 02	NY84095 31936 NY867299 NY91822721 NY876288	Verge E of Greenhills West Blackdene West Brockers Gill West Force Garth N verge W	John Durkin. John O'Reilly M Bradshaw M Bradshaw John O'Reilly K Bowie, K Cunningham F Daly, J Durkin.
26/06/09 24/06/00 16/10/00 27-Jun- 07 20-Jun-	NY84095 31936 NY867299 NY91822721 NY876288 NY876288	Verge E of Greenhills West Blackdene West Brockers Gill West Force Garth N verge W of West Stotley	John Durkin. John O'Reilly M Bradshaw M Bradshaw John O'Reilly K Bowie, K Cunningham F Daly, J
26/06/09 24/06/00 16/10/00 27-Jun- 07 20-Jun- 02 24-Jul-99	NY84095 31936 NY867299 NY91822721 NY876288	Verge E of Greenhills West Blackdene West Brockers Gill West Force Garth N verge W of West Stotley West Underhurth	John Durkin. John O'Reilly M Bradshaw M Bradshaw John O'Reilly K Bowie, K Cunningham F Daly, J Durkin. M Bradshaw
26/06/09 24/06/00 16/10/00 27-Jun- 07 20-Jun- 02	NY84095 31936 NY867299 NY91822721 NY876288 NY876288	Verge E of Greenhills West Blackdene West Brockers Gill West Force Garth N verge W of West Stotley West	John Durkin. John O'Reilly M Bradshaw M Bradshaw John O'Reilly K Bowie, K Cunningham F Daly, J Durkin.

		West	M Bradshaw
09/09/03	NY85703080	Underhurth	
			K Bowie, K
		Whistle	Cunningham
20-Jun-		Crag, north	F Daly, J
02	NY974251	verge	Durkin.
		Winch	
09/09/03	NY90452795	Bridge	M Bradshaw

Weardale Sites

		Meadow S	John & Clare
20-Aug-06	NZ084253	of Copley	O'Reilly
		Swinhope	M Bradshaw
09-Sep-06	NY896344	Burn	
		Swinhope	M Bradshaw
2000	NY89603442	Head	
		B6277, W	
		of St Johns	Keith
		Chapel	Bowie,
		road	Keith
		junction, N	Cunningham
11-Jun-03	NY843318	verge.	Frank Daly.

Alchemilla subcrenata Large-toothed Lady's Mantle

National Status	Endangered
County Status	Declining

The account of this species follows the text of a recent review by Margaret Bradshaw.

A subcrenata is the scarcest of the four Northern Montane European species of Alchemilla vulgaris agg found in Britain. It was first discovered in 1951 by Bradshaw near Newbiggin-in-Teesdale and identified by Walters. Its main area of distribution is restricted to Newbiggin and Holwick in Teesdale. In 2007 a few plants were found in a meadow near Allendale, in Northumberland (VC 67) a considerable distance from its centre in Teesdale.

In the early 1950s Bradshaw mapped its distribution in Teesdale and Weardale, revisiting the sites of the records in 2000 and subsequent years to 2007. Since the first survey the number of fields in which it has been recorded in Teesdale has fallen from 22 to 10 (49 to 25 dots) and it is now only in one road verge site. Most records are in meadows, where it is scarce, and two sites are in pastures. Plants found in two fields north of Stanhope in the 1950s could not be found in 2000 or 2002, the fields having been 'agriculturally improved'.

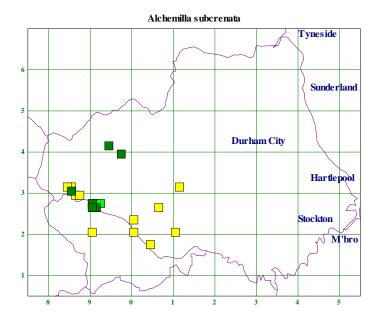
Only the plants in one pasture are within the Moor House - Upper Teesdale NNR. Margaret Bradshaw's estimate of the number of individual plants is less than 100.

Wear Sites

18-Jun-09	NY97223977	Small triangular field south of Allerton Riggs	John O'Reilly
		Rookhope	Keith
03-Jun-09	NY946413	Burn	Cunningham

Tees sites

26-Jun-91	NY918273	Brockers Gill	GGG
		Brockers	
		Gill	Graham,
Jun-90	NY9227	Meadow	Rev G.G.



1979	NZ043172	Flatts Wood	Sykes, M.
		Harwood	G Young
12/07/06	NY8530	Beck	
24-Jul-99	NY90752724	Holwick	M Bradshaw
22-Aug-00	NY90752705	Holwick	M Bradshaw
	NY90852715		
	NY90902723		
	NY91122668		
	NY91252662		
	NY91282659		
	NY91382655		
24-Aug-00	NY91342656	Holwick	M Bradshaw
09-Sep-03	NY90802715	Holwick	M Bradshaw
25-Jun-05	NY90962675	Holwick	M Bradshaw
25-Jun-05	NY91032671	Holwick	M Bradshaw
26-Jun-91	NY912273	Newbiggin	GGG
24/05/03	NY91552723	Newbiggin	M Bradshaw
08-Jun-03	NY91552728	Newbiggin	M Bradshaw
08-Jun-03	NY91572718	Newbiggin	M Bradshaw
24/05/03	NY91602735	Newbiggin	M Bradshaw
24/05/03	NY916272	Newbiggin	M Bradshaw
04-Jun-08	NY909268	Seats Hill	J O'Reilly
22-Aug-00	NY91752710	West	M Bradshaw
		Brockers	
	NY91822721	Gill	
09-Sep-03	NY91852725	West	M Bradshaw
	NIV01702740	Brockers	
	NY91702710	Gill	
22-Aug-07	NY90352775	Winch Bridge	M Bradshaw
09-Sep-03	NY90452775	Winch Bridge	M Bradshaw

Alchemilla wichurae

National Status Endangered County Status

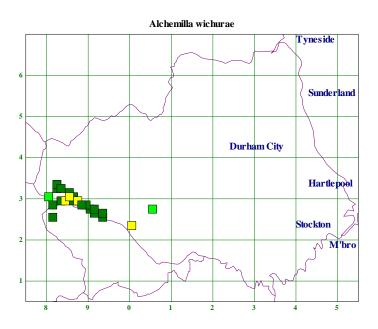
The account of this species follows the text of a recent review by Margaret Bradshaw.

This species has an Arctic–Sub-arctic distribution, found in Scotland mostly above 615m and in the North of England near to the southern limit of its distribution as low as 250m.

A wichurae was collected by Walters on Ingleborough (VC 64) in 1946 and in Teesdale in 1947 (VC 66 & 69). It has been found mainly as single plants in a few meadows, upland pastures and on limestone outcrops. Several records occur by waterfalls over the whin sill.

The main areas of distribution of *A. wichurae* are in Scotland where it is scarce. In England it is on the southern fringe of its range. *A. wichurae* is thinly scattered in Teesdale, Craven and The Lakes. The loss of the Pennine and Lakes District plants would constitute a serious contraction of range.

The changes in the records of *A. wichurae* are from 27 to 15. Most of the losses are from the meadow sites. *A. wichurae* has survived in the hill pastures better than *A. glomerulans,* though most records are of single plants.



		Plackling	McCutcheon
28-Apr-98	NZ052273	Blackling Hole	D.E.
09-Sep-03	NY83343223	Bowes	M Bradshaw
03-3Cp-03		Close	IVI DI aŭstiavv
	NY83483219		
09-Sep-03	NY93602550	Breckholm	M Bradshaw
31-Aug-02	NY814255	Cauldron	M Bradshaw
	NY814286	Snout	
29-Aug-02	NY83652945	Cronkley	M Bradshaw
	NY83722956	Scar	
09-Sep-03	NY93252610	Dent Bank	M Bradshaw
24-Aug-00	NY933261	Dent Bank	M Bradshaw
2009	NY862308	East Under	Natural
	NY863308	Hurth	England
		Forest in	Natural
2009	NY865290	Teesdale	England
2009	NY82893338	Harwood	M Bradshaw
31-Jul-99	NY91752650	Holwick	M Bradshaw
24-Aug-00	NY90902738	Holwick	M Bradshaw
09-Sep-03	NY90802715	Holwick	M Bradshaw
09-Sep-03	NY91852725	Holwick	M Bradshaw
		Holwick	M Bradshaw
24-Aug-00	NY891283	Head Bridge	
		Holwick	M Bradshaw
20-Jun-02	NY89052830	Head Bridge	
26-Jul-03	NY88842828	Holwick Head Bridge	M Bradshaw
20-Jui-03	IN 100042020	Holwick	M Bradshaw
27-Aug-07	NY88862828	Head Bridge	
		Langdon	
07-Jun-03	NY8531	Beck	Hume, A.O.
31-Aug-02	NY82443222	Low End	M Bradshaw
		Peases	M Bradshaw
28-Aug-99	NY829334	Cottage	
		Peases	M Bradshaw
24-Aug-00	NY82913336	Cottage	
		Peases	M Bradshaw
09-Sep-03	NY82903340	Cottage	
		Brockers	M Bradshaw
24-Aug-00	NY91752650	Gill, near	la ha
21 /0E /07	NY838298	Widdybank	John O'Reilly
31/05/07	1030230	Farm Widdybank	M Bradshaw
24-Aug-00	NY83842990	Farm	
J		Widdybank	M Bradshaw
22-Aug-07	NY83982990	Farm	
09-Sep-03	NY90452775	Winch Bridge	M Bradshaw
24-Aug-00	NY90382770	Winch Bridge	M Bradshaw

Actaea spicata

Baneberry

National Status Scarce County Status Extinct

Recorded only once, at Bowes, at the future site of the Bowes Museum, in 1597 by Gerard. This was the first British record for this species.

Adiantum capillus-veneris Maidenhair Fern

National Status	Scarce
County Status	Rare hortal

Allium schoenoprasum

Chives

National Status Scarce County Status Extinct

Rocky pastures.

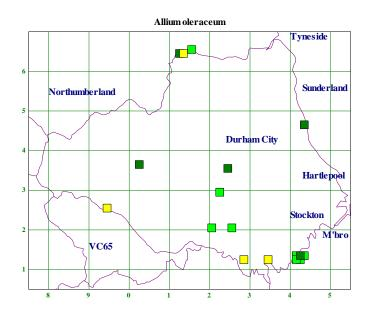
There are no recent records.

Allium oleraceum Field Garlic

National Status Vulnerable County Status Occasional

Mainly on riverbanks.

22 Jun 98	NZ223296	Bishop	Graham, Rev
		Auckland	G.G.
07 Jul 90	NZ416132	Eaglescliffe	Bungard, Dr S.J.
1990	NZ426124	Eaglescliffe	Bungard, Dr S.J.
1990	NZ430133	Eaglescliffe	Bungard, Dr S.J.
08 Jul 90	NZ416128	Eaglescliffe	Bungard, Dr S.J.
12 Jul 06	NZ4213	Egglescliffe	CNFC
21 Jun 98	NZ252202	Heighington	Graham, G.G.
2006	NZ0236	NZ0236	Shimwell, Dr
			D.W.
28 Jul 91	NZ152651	Ryton Willows	Rewcastle, L.
10 Apr 10	NZ1264	Tyne riverbanks,	John Liam
		Wylam	Durkin



Alopecurus magellanicus Alpine Foxtail

National Status Scarce County Status Extinct

Formerly rare in Upper Teesdale.

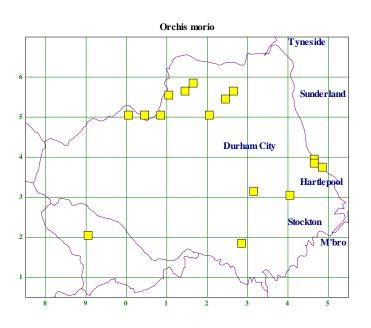
Found in 1945 on sheep cropped mounds of short turf near to the Tees by JKM (K) determined by CE Hubbard. The site is now under the Cow Green Reservoir.

			Morton,
1945	NY8030	Cow Green Reservoir	Dr J.K.

Anacamptis morio Green winged Orchid

National Status Near Threatened County Status Rare

Formerly widespread in old meadows and pastures, mostly in the Derwent Valley and at Blackhall Rocks. There are no recent records, though there may be undocumented reintroductions.



Aphanes australis Slender Parsley Piert

National Status None County Status Rare

		North of Park	
05/06/08	NY9226	End Wood	John O'Reilly
12/08/06	NZ01U	Tetrad NZ01U	John O'Reilly
			Graham, Rev
08-Jun-96	NZ05A	Tetrad NZ05A	G.G.
			Graham, Rev
29/05/95	NZ113251	Cockfield Fell	G.G.
			Graham, Rev
09/06/95	NZ133311	Edge Knoll Farm	G.G.
Jul-99	NZ134251	Low Lands	Kay, G.M.

Apera spica-venti Loose Silky-bent

National Status County Status Near Threatened Extinct

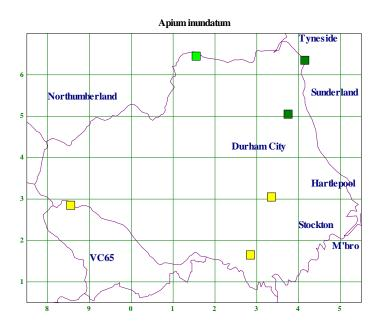
There are no recent records.

1925	NZ1055	Ebchester	JWHH
1927	NZ2818	Myer's Flatts	Nowers, J.E.
1950	NZ3131	Mainsforth	Cafe, R E N
1960	NZ4639	Blackhall Rocks	Taylor, Sir G.

Apium inundatum Fool's Water Cress

National StatusNoneCounty StatusScarce, declining.

21/06/84	NZ285164	Faverdale	Burnip, M.
			David
1984	NZ284164	Horse-field pond	Green
		Ryton Willows,	A & G
18/06/99	NZ156649	Gut Pond	Young
			Newbold,
30-Jul-81	NY853287	Tarn Dub	С.
			Andy
11/08/09	NZ370505	Warden law LNR	Mclay
			John
06/09/07	NZ418633	Whitburn Point	O'Reilly



Arctostaphylos uva-ursi Bear Berry

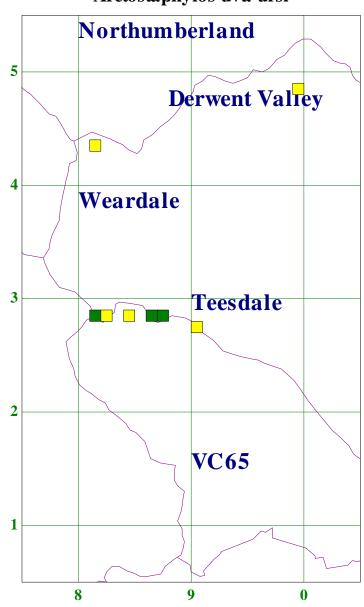
National StatusNoneCounty StatusScarce, declining.

Mainly at Falcon Clints, the listed sites are patches of several square metres, visible from the Pennine Way footpath. There are probably more small sites on the crags.

2005	NY867282	Dineholm	J L Durkin
		East Force	
08/01/04	NY8728	Garth	Schober. M
		Falcon	
28/09/11	NY82052813	Clints	J L Durkin
		Falcon	
28/09/11	NY81972822	Clints, west	J L Durkin
		River Tees	
		Banks, High	
		Force	
Jul-06	NY871281	Quarry	J L Durkin



Typical crag habitat (right of tree)

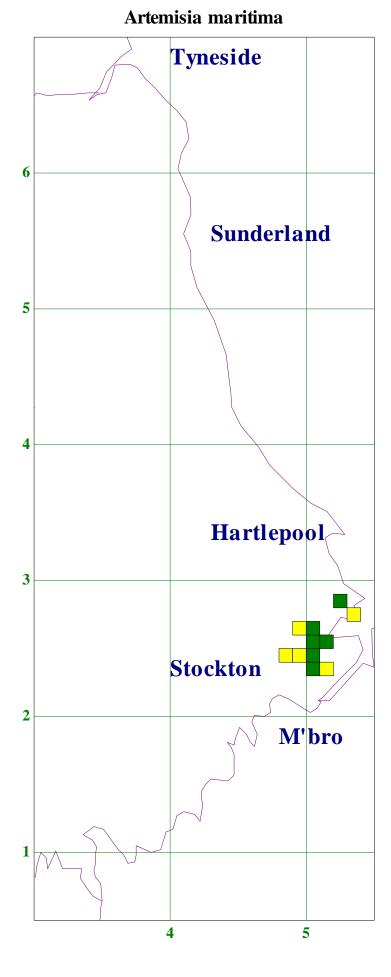


Arctostaphylos uva-ursi

Artemisia maritima Sea Wormwood

National StatusNoneCounty StatusScarce, declining.

		Cowpen	McAndrew
1989	NZ42X	Marsh	R.T.
		Cowpen	
24/05/00	NZ5024	Marsh	A & G Young
		Greatham	GGG
05-Oct-81	NZ504258	Creek	
	NZ5125	Greatham	lan Bond
2009	NZ5025	Creek	
		Greenabella	
2009	NZ5026	Marsh	lan Bond



Asplenium marinum Sea Spleenwort

National Status None Scarce, declining. County Status

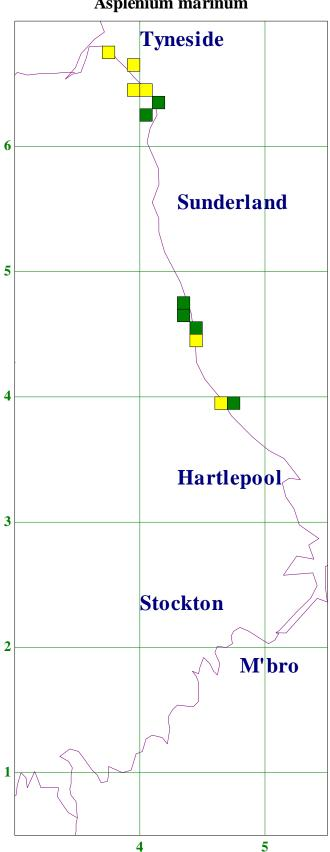
In three groups along the coast, where the magnesian limestine is particularly hard and "pock-marked".

In South Tyneside, the main site is at Potter's Hole and Byers Hole, with several smaller groups in bays south as far as the bird observatory. Sites further north may have been lost to coastal erosion.

The Chourdon Bay sites (1, 1, 5 and 40 plants, north to south in 2011) have all declined recently, due to competition with other plants, particularly ivy. The nearby Shippersea site has recently been reduced from 80 to 5 plants, by a rock fall. The site north of Noses Point, however, had 8 old plants and 32 very young ones in 2012.

The Blackhall sites are 3 groups in the bays north of the cave headland, with one or two plants in the roof of the caves, the latter not seen recently. The total here was 340 plants in 2012.

1988	NZ3966	The Leas	P. Collins
		Whitburn	
		Coastal	
1997	NZ412633	Park	J L Durkin
June 11	NZ410639	Byers Hole	N Butler
		Potter's	J L Durkin
12/08/05	NZ411637	Hole	
07/07/12	NZ437479	N of Noses	J L Durkin
		Point	
07/06/11	NZ43574757	Chourdon	J L Durkin
		Bay	
	NZ4367047342		
04/06/11	NZ43945	Chourdon	J L Durkin
	46823	Вау	
		Shippersea	J L Durkin
20/04/11	NZ44374514	Вау	
04/07/11	NZ4706839188	Blackhall	J L Durkin
	NZ4710739133	Rocks	
	to		
	NZ4711939120		
	NZ4712339124		



Asplenium marinum

Asplenium pachyrachis (Asplenium csikii) Lobed Maidenhair Spleenwort

National StatusNear ThreatenedCounty StatusRare

This fern has only recently been separated from *Asplenium trichomanes quadrivalens* in Britain. Most of the records are from castle walls in Wales. In Durham it is known from three sites in Teesdale. The Durham plants are less ornately lobed than the Welsh and Northumberland plants, "Var subequale".

		Winch	Wild Flower
21/06/05	NY90702765	Bridge Crags	Society
		Barnard	
12/06/13	NZ05121642	Castle	J L Durkin
		Bluestone	
		Grange	
		railway	John Liam
Jun-03	NZ05702002	cutting LWS	Durkin



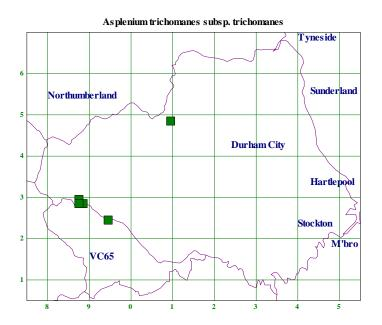
Asplenium trichomanes trichomanes Delicate Maidenhair Spleenwort

National Status None County Status Scarc

Scarce, declining

On whin sill exposures and hard sandstones, but absent from the higher altitude whin sill at Falcon Clints and Cronkley.

		Dufton Moss	
Jul-06	NY871291	Quarry	J L Durkin
May-07	NZ0948	Hown's Gill	J L Durkin
		Middleton	J L Durkin
27-Jun-08	NY948245	Quarry SSSI	
		River Tees	J L Durkin
		banks, High	
Aug-07	NY885285	Force	



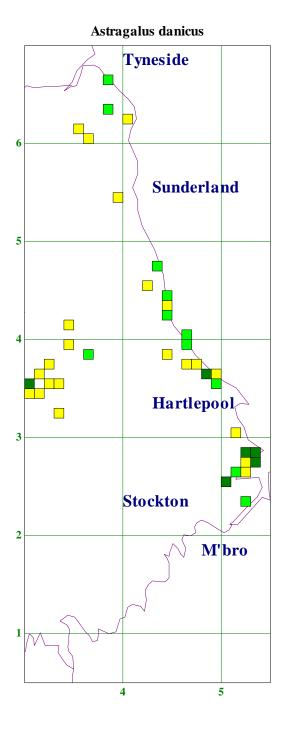


Astralagus danicus Purple Milk-vetch

National Status	Endangered
County Status	Scarce, declining

Found in two habitats, inland on the Magnesian Limestone, where it is usually sparse, and at the coast, both on the limestone and on sandy soils, where it is sometimes frequent. It is quite common at Seaton Dunes, particularly in short turf along the paths behind the dunes, so the sites here are indicative rather than comprehensive.

It has recently declined quite substantially at the inland sites, and slightly at the coastal sites, as can be seen from the map.



May-94	NZ5223	BASF plc	Chester P
		Blackhall	Graham,
24/06/96	NZ4640	Colliery	Rev G.G.
		Blue House	Mitchell
29-Jul-90	NZ4639	Gill	D
May-96	NZ3863	Cleadon Hills	Hedley, S.
1995	NZ388633	Cleadon Hills	Durkin, J.
		Coast at	
20/06/96	NZ4347	Horden	GGG
08/06/08	NZ4836	Crimdon Dene	J O'Reilly
		Greenabella	
12/11/93	NZ517263	Marsh	Lowe C.J.
13/06/98	NZ497359	Hart Warren	Dines Dr T.
09/06/80	NZ499355	Hart Warren	Appleyard P R
08-Jul-01	NZ535285	North Gare	Lawrence I
1988	NZ53602822	Seaton Dunes	Radley G P
07/08/11	NZ5369927439	Seaton Dunes	J Durkin
	NZ5371027464		
	NZ5371027733		
	NZ5368028029		
	NZ5366428094		
	NZ5367728207		
	NZ5372028398		
		The Bottoms	English
1999	NZ3638	SSSI	Nature
15/06/91	NZ3866	Trow Point	Collins, P.
		Tunstall Hills	English
1988	NZ392545	SSSI	Nature
		Warren	Graham,
25/06/96	NZ4442	House Gill	Rev G.G.

Atriplex longipes x prostrata (Atriplex longipes Long-Stalked Orache)

National Status Scarce County Status Rare

Saltmarsh

The hybrid *Atriplex longipes x prostrata* was recorded at Greatham Creek on 24th September 1977 by Russell McAndrew, and determined by Taschereau. Similar plants were found at the Old River Tees, Stockton. *Atriplex longipes* was suspected to be present nearby, but was not found.

24-Sep-77 NZ4927 Greatham McAndrew R T

Atriplex pedunculata Annual Sea Purslane

National StatusCritically EndangeredCounty StatusExtinct

A single record, as a ships' ballast hill casual, "near Sunderland" WW Robson 1794. There is a specimen in the Hancock Museum.

There are no recent records.

Bartsia alpina Alpine Bartsia

National Status	Nationally Rare
County Status	Scarce

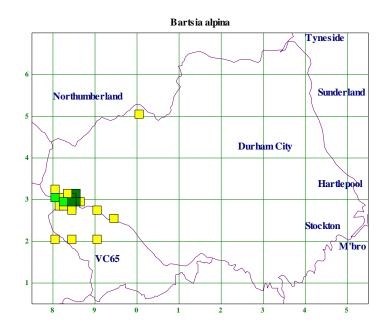
In upper Teesdale, mainly on Widdybank, but also on road verges. There is a single, old record from the Derwent Valley. Most sites have few plants, and appear to be declining.

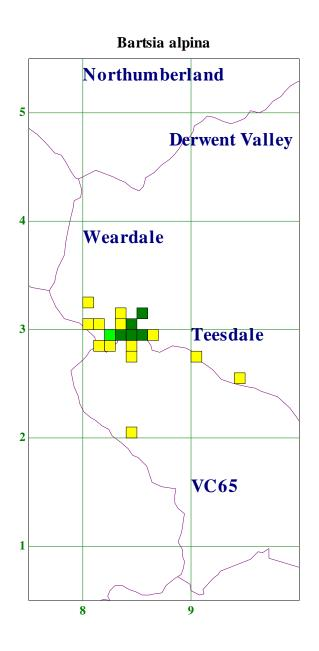
Conservation- Most of the sites are in the Upper Teesdale National Nature Reserve.

			Wood, D&
30-Jun-06	NY843298	Cetry Bank	Woods, M
			Moses,
Jun-04	NY8531	Langdon Beck	GW
			Natural
2009	NY852298	Whey Sike	England
		Widdybank	
02-Jul-93	NY8229	Fell	Wood, D.C
		Widdybank	Graham,
01-Jul-84	NY839299	Pasture	Rev G G.
15/09/81	NY842301	Widdybank	Graham,
	NY846302	Pasture	Rev G G.
06/06/11	NY84273028	Widdybank	J Richards
	NY841302]	
2008	NY847304	Wildscar Sike	Jeremy
	NY837299		Roberts



Photographed in County Durham by UKWildflowers.com





Betula nana Dwarf Birch

National Status Scarce County Status Rare

Teesdale 1772, Camden. Re-found, possibly at the same site in 1965 by T. C. Hutchinson. In 1979 J. Blakemore counted six plants.

Conservation- The site is in the Upper Teesdale Nature Reserve.

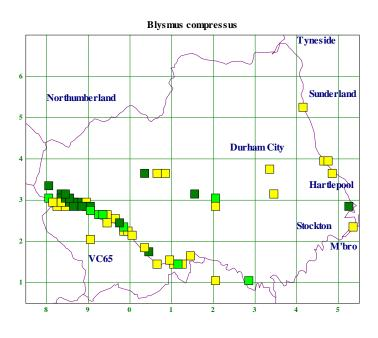
		Widdybank	
15/09/09	NY8202128805	Fell	M Schober

Blysmus compressus Flat Sedge

National StatusVulnerableCounty StatusRare

Found mainly in Teesdale, but also on some coastal and magnesian limestone sites.

It has declined quite considerably, especially from the east of the county.



		Bishop	
21/06/96	NZ209303	Auckland	GGG
28/06/08	NY907284	Bowlees	J & C O'Reilly
20,00,00	111307204	Bowlees	
22/06/96	NY907283	Quarry	Jones, Vincent
			Wood, D &
30/06/06	NY8429	Cetry Bank	Woods, M
28-Jun-	NY862293	Cronkley	J & C O'Reilly
08	NY861294	Bridge	
17-Jul-93	NY9326	Dent Bank	GGG
		Egglesburn	
		Shingle Bank	Valerie
1992	NY983237	CWS 6.19	Standen
Jul-80	NY982236	Eggleston	GGG
11-Sep-		Flatts Wood	
06	NZ0417	CWS 6.36	DTNFC
01/08/08	NZ0336	Frosterley	Andy Mclay
28/06/08	NY861295	Haugh Hill	J & C O'Reilly
07/08/10	NY860296	Haugh Hill	A McLay
06/06/95	NZ281109	Hell's Kettles	Tom Spowart
			Wood, D &
30/06/06	NY8828	High Force	Woods, M
19-Jun-	NY8542	Hunter's	John O'Reilly
09	3033 NY85284	Close Bank	
	30484		
16/06/99	NY904278	Low Force	Sykes, Mrs M.
10/00/33	111304270	Meadow by	Sykes, 1413 141.
		beck S of	
30-Jun-	NY8477	Langdon	
09	3101	Beck Ptn	John O'Reilly
18-Jul-08	NY8529	Meadows W of High House	Fiona Corby
		Middleton	
1986	NY948245	Quarry SSSI	English Nature
07/08/09	NY853305	Opposite	John O'Reilly
		Hunter's	-
	NY854304	Close Bank	
		R Tees,	
20/05/05		Cronkley	
28/06/08	NY862294	Bridge	J & C O'Reilly
20/06/07	NY9757 2462	R Tees bank near Ornella	A & G Young
20/00/07	2702	Beck bank in	
		meadow SW	
	NY8467	of Langdon	
30/06/09	3116	Beck Ptn	John O'Reilly
04/07/09	NY86376	Riverbank	John O'Reilly
	29114	south and	
	NY86290	west of Wat Garth	
	29296 NY86290	Garth	
	29310		
	23310	I	

	NY86398		
	29004		
	NY86489		
	28890		
	NY8488	Beck bank S	John O'Reilly
30/06/09	3107	of Langdon Beck Ptn	
12/08/09	NY839309	Sand Sike	John O'Reilly
	NY840309		
	NY841309		
04/07/09	NY84188	Sand Sike	John O'Reilly
04/07/09	30968	Sanu Sike	John O Keniy
	NY84444		
	30992		
	NY84346		
	30934		
	NY84299		
	30918		
	NY84239		
	30936		
17/09/06	NZ52J	Seaton	DTNFC
	NY80956	South of Hill	
18/08/09	33874	End	John O'Reilly
29-Jul-08	NY897282	Tees bank	John O'Reilly
			Wood, D &
30/06/06	NY8530	Sayer Hill	Woods, M
	NY8559	Wheysike	
19/06/09	2985	House	J O'Reilly
07-Jul-92	NZ110146	Whorlton	Peacock, H.
		Widdybank	
28/06/08	NY840300	Farm	J & C O'Reilly
		Widdybank	
03-Jul-09	NY8331	Fell	M Schober
15/09/81	NY846302	Widdybank	GGG
	NY842301	Pasture	
28/06/08	NY842300	Widdybank	J & C O'Reilly
	NY841300	Pasture	
		Widdybank	J O'Reilly &
03-Jul-08	NY841300	Pasture	J Quinonez

Brassica oleracea oleracea Wild Cabbage

National StatusScarceCounty StatusRare casual

No recent records.

The former Wearmouth colony no longer exists, but the VC67 site in similar coastal cliff habitat at Tynemouth is still there.

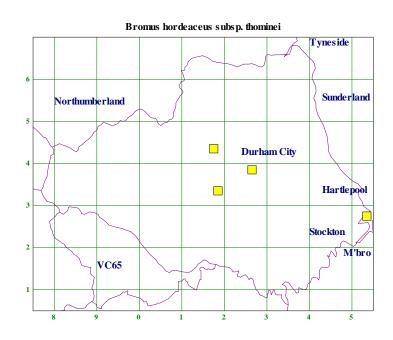
Bromus hordeaceus thominei Coastal Soft-Brome

National StatusScarceCounty StatusRare

Rare on fixed sand dunes at Teesmouth.

Found in 1970 by Gordon Graham, on fixed dunes at the North Gare, determined by P M Smith.

28-Jun-79	NZ173431	Cornsay Colliery	GGG
27-Jun-79	NZ187335	Helmington Hall hayfield, Hunwick	GGG
13-Jul-79	NZ263381	River Browney, Sunderland Bridge	GGG
09-Jun-70	NZ535278	North Gare	GGG



Bromus commutatus Meadow Brome

National Status None County Status Rare

2000	NZ334151	Stockton	David Green
		and	
		Darlington	
		Railway	
		Track	
03 Sep	NZ3350	Houghton le	Bullen Consultants
2003		Spring	

Bupleurum tenuissimum Slender Hare's Ear

National Status	Vulnerable
County Status	Extinct

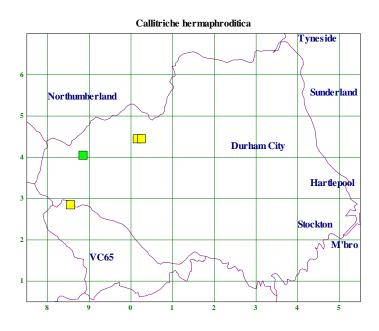
No recent records

Callitriche hermaphroditica Autumnal Water-starwort

National StatusNoneCounty StatusScarce, declining.

Starworts are not yet very well-recorded in the county.

08/07/97	NY8840	Middlehope Moor	McCutcheon, D.E.
30/07/81	NY853287	Tarn Dub	Newbold, C.
		Waskerley	Morton, Dr
1946	NZ0244	Reservoir	J.K.



Campanula patula Spreading Bellflower

National Status County Status

Endangered Extinct.

No recent records.

Cardamine impatiens Narrow Leaved Bitter Cress

National Status	Near Threatened
County Status	Extinct

No recent records.

Carduus tenuiflorus Slender Thistle

National Status	None
County Status	Rare

28/07/93	NZ3964	Marsden Hall	Ann & Gordon
		Quarry	Young
1991	NZ15	Derwent Walk	Boyce, Mr R.
05/06/04	NZ347138	The Whinnies	DTNFC
		LNR	

Calystegia soldanella Sea Bindweed

National Status	None
County Status	Rare

18 Aug 1996	NZ383666	Trow Point	McCutcheon DE
08 Jun 2008	NZ43Y	Crimdon	John O'Reilly
		Dene	

Carex aquatilis

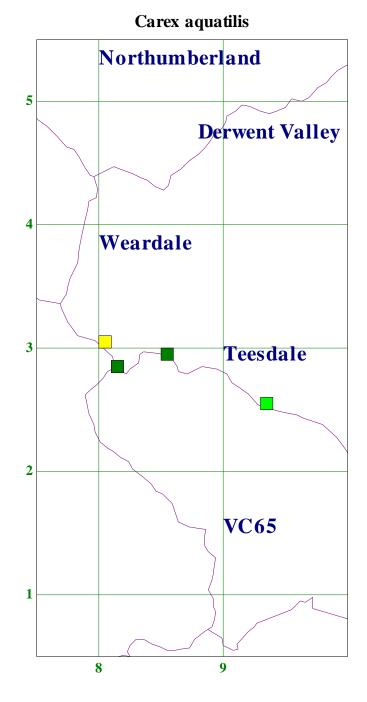
Water Sedge

National StatusA "Scottish" speciesCounty StatusRare

Teesdale has a large proportion of the English distribution of this sedge.

Possibly still under-recorded along the upper Tees.

Aug-91	NY937254	Breckholme S Bank of Tees, CWS 6.04	Valerie Standen
			Wood, D&
01/07/06	NY818283	River Tees	Woods, M
		Swamp NW of	
	NY85649	Wheysike	John
23/06/09	29718	House	O'Reilly
			Proctor,
1968	NY83	Cow Green	Rev H.G.

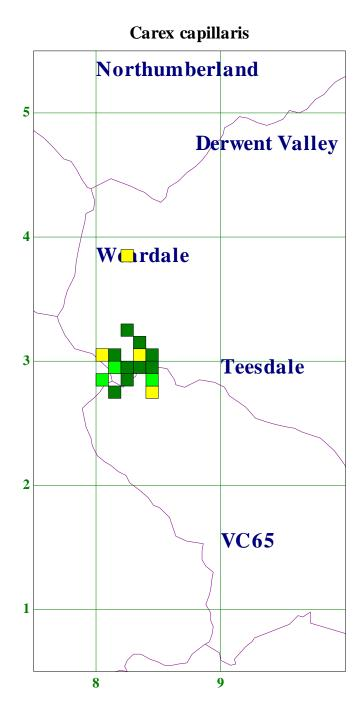


Carex capillaris Hair Sedge

National Status Scarce County Status Rare

In base-rich flushes and on damp sugarlimestone at Widdybank and nearby in Upper Teesdale.

Conservation- The sites are all in the Upper Teesdale Nature Reserve and adjacent SSSIs.



		Cow Green	A & G
31/08/05	NY815303	Nature Trail	Young
			David,
Jun-90	NY818294	Cow Green	RW
1974	NY81372794	Cetry Bank	Gibbons,
	NY818291		Dr R.B.
	NY843297		
			Natural
2009	NY848296	Cetry Bank	England
		Merrygill	Robson,
11/06/06	NY819278	Moss	Craig
		Falcon	Gibbons,
1974	NY820281	Clints	Dr R.B.
		Forest-in-	Natural
2009	NY823326	Teesdale	England
		Harwood	Natural
2009	NY835318	Beck	England
		Wildscar	Jeremy
2008	NY837299	Sike	Roberts
04-Jul-09	NY8436130922	Sand Sike	John
	NY8434730936		O'Reilly
	NY8434130938		
	NY8435430924		
	NY8432030926		
	NY8423130938		
	NY8423330938		
	NY8440930948		
		Sand Sike	John
08/07/09	NY8433830938		O'Reilly
		Widdybank	
01-Jul-84	NY839299	Pasture	GGG
		Widdybank	
1976	NY8330	Pasture	GGG
		Widdybank	Natural
2009	NY844308	Pasture	England
		Above Wild	M Schober
15/09/09	NY824295	Scar	
			J & C
02/07/06	NY8328	Cronkley Fell	O'Reilly
24/06/96	NY8428	Cronkley Fell	Jones, V

Carex diandra Lesser Tussock Sedge

National StatusNear ThreatenedCounty StatusExtinct

Recorded once at Eastgate in Weardale by Heslop-Harrison in 1939. This is possibly a doubtful record.

The only current record is at a planted site.

			Cleveland
		Stillington	Naturalists
2000	NZ3723	Forest Park	Field Club

Carex ericetorum Rare Spring Sedge

National Status	Vulnerable
County Status	Rare

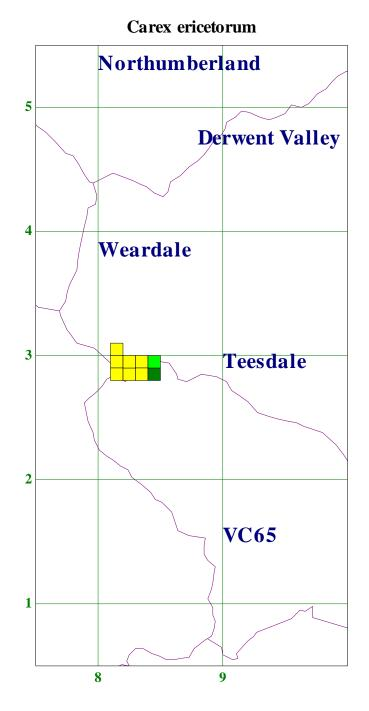
In sugar limestone at Widdybank and Cronkley.

This is the northernmost British site for this species.

Reported at Thrislington on the magnesian limestone by Professor J W H Harrison in 1954, but this is a doubtful record.

Conservation- All of the sites are in the Upper Teesdale National Nature Reserve.

		Widdybank	Dr RB Gibbons
25/05/73	NY813306	Fell	
		Widdybank	Dr RB Gibbons
05-Jul-74	NY818282	Fell	
		Widdybank	Bradshaw, Dr
1979	NY8229	Fell	M.E.
		Widdybank	Bradshaw, Dr
1977	NY8329	Farm	M.E.
08/06/74	NY818293	Red Sike	Dr RB Gibbons
08/06/74	NY820281	Falcon Clints	Dr RB Gibbons
23/06/96	NY8429	Cetry Bank	Jones, Vincent
18/06/06	NY848283	Cronkley Fell	C N F Club
02/06/81	NY837282	White Well	Gagg, A.N.
1976	NY810304	Widdybank	M Bradshaw &
	NY817291	Fell	Alison Jones
	NY818290		
	NY819289		
	NY820288		



Carex magellanica

Tall Bog Sedge

National Status Scarce County Status Rare

There is a single record from Cronkley.

08-May-06 NY813279 Cronkley Fell Robson, Craig

Carex vaginata

Sheathed Sedge

National Status Scarce County Status Rare

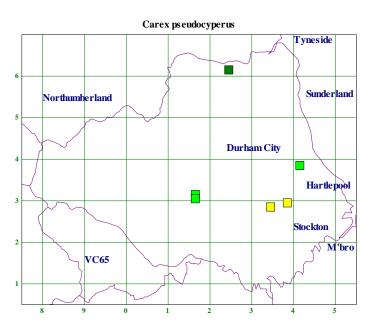
There is a single record from Mickle Fell. Probably present elsewhere at high altitudes.

Conservation

The site is in the Upper Teesdale National Nature Reserve.

Carex pseudocyperus	Cyperus Sedge
---------------------	---------------

National Status County Status None Scarce, declining.



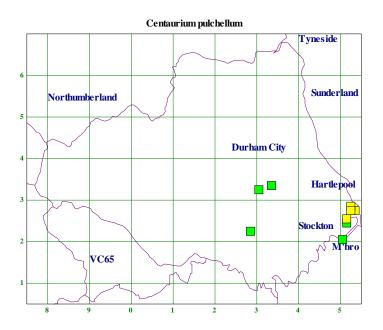
14-Jul-01	NZ240613	Norwood Pond (Ptd)	J L Durkin
Jul-95	NZ419380	Castle Eden	Sutcliffe, M.
		Hardwick Hall Country	Wheeler Dr
1977	NZ3428	Park	B.D.
1977	NZ382293	Redcar Carr	Wheeler Dr B.D.
02/11/95	NZ1631	Witton-le- Wear SSSI	Graham, Mrs P.S.

Jul-05	NY8224	Upper	Rod
		Teesdale	Corner,
		NNR,	Jeremy
		Mickle Fell	Roberts,
		top	Linda
			Robinson

Centaurium pulchellum Lesser Centaury

National Status County Status None Scarce, declining.

On the inland magnesian limestone and at the coast.



Jul-91 Aycliffe **Quarry CWS** V Standen NZ281220 7.12 1999 Ferryhill Cut CWS 7.3, southern J Stobbs & V NZ304323 pond area. Standen Jul-91 Garmondsway **Moor Quarry** NZ339334 **CWS 7.13** V Standen **ICI - Brinefield** 1996 Lawrence, NZ517245 No. 4 I.C. Weir, A. 21/08/89 NZ519244 Long Drag

Cephalanthera damasionium White Helleborine

National StatusVulnerableCounty StatusExtinct hortal

There are no recent records.

Cephalanthera longifolia Narrow-leaved Helleborine

National Status	Vulnerable
County Status	Extinct

Formerley recorded in most of the magnesian limestone coastal denes.

There are no recent records.

Chamaemelum nobile Chamomile

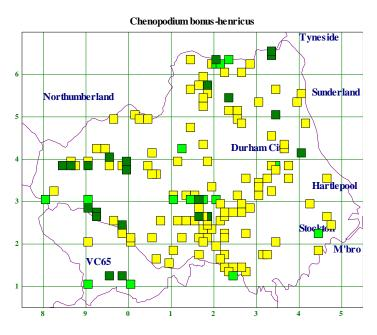
National Status	Vulnerable
County Status	Extinct, probably hortal

There are no recent records.

Chenopodium bonus-henricus Good King Henry

National Status	Vulnerable
County Status	Declining

Formerley quite common, the degree of decline can be seen from the map. All records are mapped, but only records after 1980 are listed.



01-Jun-94	NZ2062	River Derwent	Bowey, K.
26/08/94	NZ2363	River Team	Bowey, K.
03-Jul-83	NZ196628	Shibdon Pond	Moses, P.
19/11/06	NY93E	Slit Wood	J L Durkin
11-Jul-81	NZ307334	Thrislington Hall ruin	Burnip, M.
29 /7 /13	NY9937	Stanhope	NHSN
13-Jun-02	NY987242	Toft Rigg to Swinkley Knoll, N Verge	John Liam Durkin
17-Jul-01	NZ2354	Urpeth Forge road verges	Mclay, A
03/08/08 03-Jul-10	NZ178263 NZ1826	West Auckland West Auckland	J L Durkin J L Durkin
24/08/96	NZ1430	Witton-le-Wear	GGG
24-Aug-		Witton-le-	John Liam
06	NZ169308	Wear Viaduct	Durkin

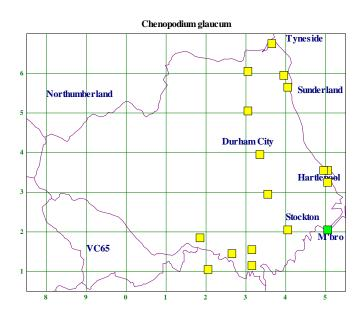
Chenopodium glaucum Oak-leaved Goosefoot

National Status	Vulnerable
County Status	Declining

There are no recent records.

		A690 Houghton	John Liam
24-Jul-05	NZ3450	Cut West verge	Durkin
31-Jul-04	NY91W	Bowes	DTNFC
13-Jun-09	NY906282	Bowlees	DTNFC
21-Jun-05	NY905281	Bowlees roadside	Wild Flower Society
17/08/04	NZ1857	Byermoor Industrial Estate	Mclay, A
06-Jul-91	NZ3438	Cassop Vale	NNU
		Derwenthaugh	
07-Jul-94	NZ2162	salt marsh	Bowey, K.
Sep-07	NY957125	God's Bridge	J L Durkin
30-Jul-80	NZ336458	High Moorsley	GGG
1985	NZ176594	Lockhaugh Bank Wood	Durkin, J.
21/08/94	NZ234136	Low Coniscliffe	DTNFC
Jul-01	NZ207632	Metrocentre	J L Durkin
27-Jun-05	NY9223 2771	Middle Side to Newbiggin	Jane Young
05-Jun-08	NY9226	North Of Park End Wood	John O'Reilly
1996	NZ1730	Paradise Tip	GGG
10/5/11	NZ403416	Peterlee	C Gregory

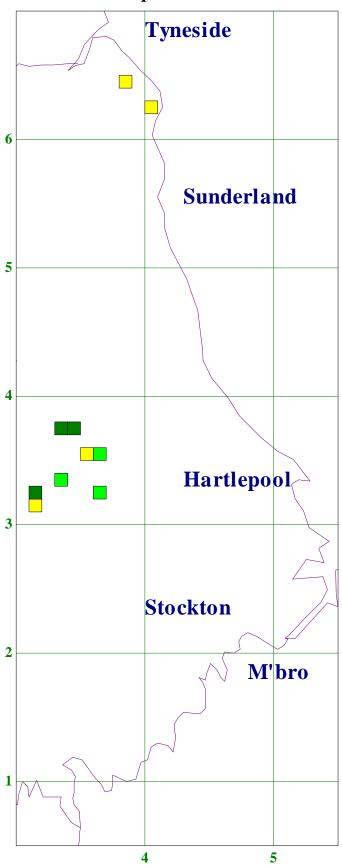
Jul 1981	NZ331393	Cassop Vale	Hopkins, Dr J.J.
05 Sep 75	NZ310151	Darlington	Wiggington MJ
26 Jul 77	NZ499357	Hartlepool	McAndrew, Mr
		North Sands	R.T.
25 Aug 72	NZ503355	Hartlepool	Graham et al,
		Slake	Rev G.G.
18 Jun 76	NZ313117	Hurworth	Wiggington,
		Moor	M.J.



Clinopodium acinos Basil Thyme

National Status	None
County Status	Scarce, declining.

Clinopodium acinos



Jul-91	NZ362327	Fishburn	Standen, Dr V.
		Garmondsway	
Jul-91	NZ339333	Quarry	Standen, Dr V.
		Quarrington Hill	Sarker,
18/09/10	NZ3337	Grasslands SSSI	Falgunee
		Quarrington Hill	Natural
2000	NZ3437	Grasslands SSSI	England
		Thrislington	
10-Jul-05	NZ3132	Plantation NNR	DTNFC
		Trimdon Grange	
		& Railway CWS	Valerie
Jul-91	NZ360353	7.17	Standen

Cochlearia anglica English Scurvy-Grass

National Status None County Status Rare

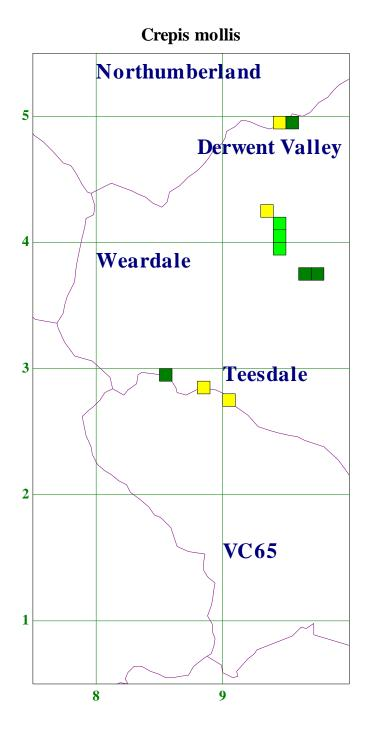
1991	NZ384667	Trow Point	Boyce, Mr R.
1986	NZ3965	The Leas	National Trust

Crepis mollis Northern Hawksbeard

National Status	Endangered
County Status	Scarce

Rare and sparse on dry grassy banks, meadows and wood pasture in the Pennines. There are older, doubtful lowland records.

John O'Reilly has been studying this species in North-east England.



23-Jul-91	NY944413	Smailsburn	GGG
Jul-91	NY947397	Sunderland	Valerie
		Cleugh LWS	Standen
		3.0.5	
10-Jul-08	NY951492	Verge between	John
		Hunstanworth	O'Reilly
		and Baybridge	
11-Jul-08	NY968376	Meadow south	J O'Reilly
		of Horsley Burn	& Julia
		(Weardale)	Quinonez
11-Jul-08	NY96921375		John
	NY97303745	West	O'Reilly &
	NY97323748	Newlandside	Julia
	NY97373749	Farm SSSI	Quinonez
	NY97383744		
	NY97393745		
	NY97373756		
	NY97393756		
	NY97403748		
	NY97423746		
	NY97423749		
	NY97433755		
	NY97433756		
	NY97443751		
	NY97443753		
	NY97453753		
	NY97453754		
	NY97463753		
	NY97463754		

Cuscuta epithymum

Dodder

National Status County Status Vulnerable Extinct

A casual not seen for some years.

There are no recent records.

Cypripedium calceolus Lady's Slipper

National StatusCritically EndangeredCounty StatusRare, re-introduced


Magnesian limestone coastal denes. Castle Eden Dene is the most well known and recorded site, but there were also Ladies Slipper Orchids in Hawthorn Dene, and just possibly in Horden Dene.

Castle Eden Dene 1777 S Robson. "In the north branch of the dene called the Black Dene, and in the main branch opposite the Garden of Eden, also on the first great white rock on the north side near the sea coast 9th July 1797", Winch, reported in 1832. The "Black Dene "is probably the dene now called Blunts Dene.

In 1848 four plants were seen by R Carr. None could be found by R Burdon in 1856. The Burdon family, local landowners, had been the custodians of the Ladies Slipper Orchids for many years, so this failure to find any plants is significant.

Hawthorn Dene, LSO were seen by Mrs D M Metcalfe in the wild and in local greenhouses in the 1920s. Miss M Charlton had a specimen picked for her by a local policeman on Whit Monday, 1926.

"In another dene some miles further to the north [of Castle Eden Dene] Mr John Cameron gathered it in 1874 and observed 17 plants with MR E C Robson on a further visit (on a land slip on the southern side). F A Lees 1875 and 1876. This is almost certainly Hawthorn Dene, but could possibly be Horden Dene. **Conservation-** The sites are in Castle Eden Dene National Nature Reserve and in Hawthorn Dene SSSI.



Archive.org

Cystopteris alpina

National Status County Status Critically Endangered Extinct

There are no recent records, despite careful searches.

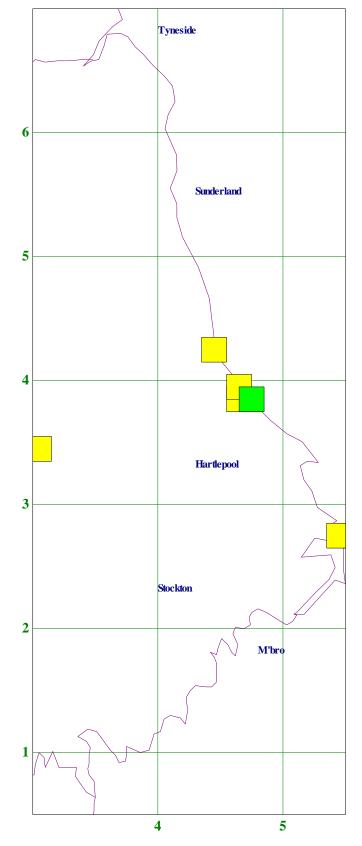
Dactylorhiza traunsteinerioides Narrow-leaved Marsh Orchid

National Status	Scarce
County Status	Rare

Rare in flushed grassland on magnesian limestone coastal cliffs.

Conservation All of the sites are within the Durham Coast SSSI. The Blackhall and Blue House Gill sites are also in a Durham Wildlife Trust reserve.

		Blue House	JWHH and
1953	NZ4639	Gill	Richardson, J A
05/07/83	NZ447427	Horden Point	Lowe, M.R.
		Blackhall	
17/06/90	NZ475385	Rocks	Mitchell, D.N.
		Seaton	
22/06/79	NZ5427	Carew Dunes	A J Richards



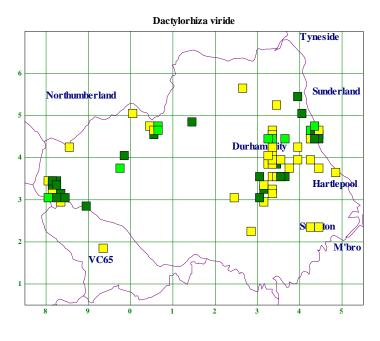
Dactylorhiza traunsteinerioides

Dactylorhiza viride

Frog Orchid

National StatusVulnerableCounty StatusDeclining

Still well distributed in the county, but has declined, particularly on the inland magnesian limestone sites.



Dales sites

		B6277, W of	K Bowie, K
		access to East	-
		Friar House, N	Cunningham
29/05/03	NY894283	verge.	F Daly.
		B6277, E of	K Bowie, K
		Rough Rigg,	Cunningham
10-Jul-03	NY820342	N verge	F Daly.
	NY82092	Field S of	John
25-Jul-09	32030	Marshes Gill	O'Reilly
	NY82253	Force Foot	John
02-Jul-09	33404	meadow	O'Reilly
02-Jul-07	NY8134	Force Hill	J O'Reilly
		Forest-in-	Schober,
09-Jul-07	NY8232	Teesdale	Marie
		Hannah's	
		Meadows	English
1989	NY9318	SSSI	Nature
02-Jul-07	NY8133	Herdship	J O'Reilly
		Horsleyhope	
		Mill	
		Meadow	Valerie
Aug-91	NZ064474	LWS 1.7	Standen

Ing
Ing
Ing
Ing
₹.
ng
ng
ing « &

Magnesian Limestone sites

28-Jun-00	NZ341384	Cassop Vale	A & G Young
20-Jun-96	NZ4347	Chourdon Bay	GGG
02-Jun-04	NZ443453	Easington	A & G Young
	NZ442453		
1981	NZ481364	Hart Warren	Lowe, M R
1981	NZ429398	Hart Warren	Lowe, M R
Jul-98	NZ363443	Haswell	Coles, A.
		Hawthorn	
1995	NZ438468	Dene	White, A.
		Hawthorn	
	NZ4371	Quarry edge,	
29-Jun-08	4612	quarry spoil	A & G Young
		Hawthorn	
07-Jun-06	NZ437464	Quarry	Andy Mclay
29-Jun-08	NZ4387	Hawthorn	A & G Young
	4639	quarry, near	
	NZ4384	entrance	
	4650		
		Hawthorn	
08-Jun-08	NZ4445	Hive	CNFC
		Thrislington	DWT Hedges
13-Jun-98	NZ315326	NNR	Survey
4004	N74427	Hesleden	1
1981	NZ4437	Dene	Lowe, M R
1983	NZ339461	High Moorsley	Lowe, M R
1905	N2333401	Kirk	Lowe, WIR
1981	NZ246308	Merrington	Lowe, M R
1501	112240300	Moorsley	English
1987	NZ3345	Banks SSSI	Nature
20-Jun-92	NZ3244	Pittington	Boyce, R.
		Pittington	
1992	NZ3344	Hill	Boyce, R.
08-Jul-09	NZ3535	Raisby Quarry	Richards, A.J.
		Raisby Hill	
	NZ3375	Grassland	English
1984	3540	SSSI	Nature
14/06/06	NZ310326	Thrislington	G Young
	NZ3124		
10-Jun-07	3254	Thrislington	A & G Young
		Trimdon	
		Limestone	
24-Jun-01	NZ361352	Quarry SSSI	CNFC
10-Jul-99	NZ392546	Tunstall Hills	Coles, A.
28-Jun-10	NZ391546	Tunstall Hills	A & M White
1983	NZ397399	Edderacres	Lowe, M R
17-Jul-05	NZ4344	White Lea	DTNFC

Daphne mezereum Mezereon

National Status	Vulnerable
County Status	Probably hortal

Gordon Graham described this plant's former presence at Tunstall Hills as possibly native. It would have been the northernmost native site for this shrub.

Hortal, Stanhope riverbank, 2006.

Dianthus deltoides Maiden Pink

National Status	Near Threatened
County Status	Rare or extinct.

Gordon Graham said in his Flora "very rare on sunny banks. Formerly found in several localities, but only one extant site is known". The one site was at Edmundbyers, but the plant has now gone from there.

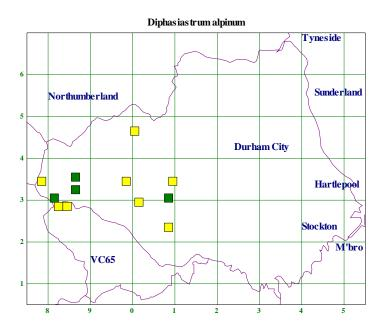
The old records are listed here, in the hope that it may be re-found.

1952	NZ0649	R Derwent	Bowman JTB
1952	NZ0750	Allensford	Bowman JTB
1944	NZ2755	Birtley	JW HH.
07/08/1951	NZ3131	Mainsforth	Richardson, Dr J

Diphasiastrum alpinum Alpine Clubmoss

National StatusNoneCounty StatusScarce, declining.

		Hamsterley	
07-Jan-89	NZ0129	Forest	Barrett, Trina
		Hamsterley	
23-Jul-06	NZ03V	Forest	DTNFC
		Harthope	
2002	NY83R	Head	Hedley, S.
		Harthope	
	NY86286	Head	
June 2011	35278	Quarry	Mel Lloyd
		Slapestone	
2011	NY8130	Sike	M.E. Bradshaw



Dryas octopetala

Mountain Avens

National Status	Scarce
County Status	Rare

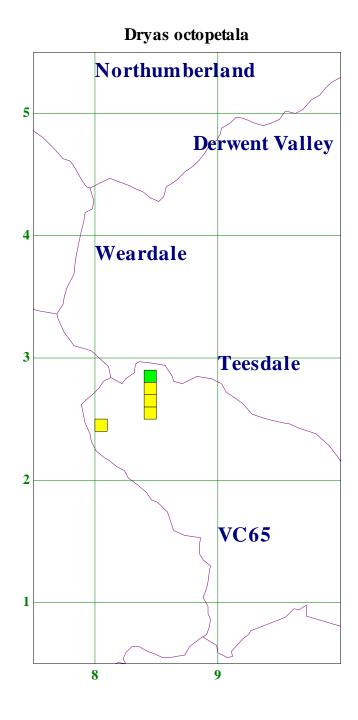
Only recorded from Cronkley Fell, vc65, where the site is now within one of the "exclosures". There are older records from Mickel Fell, where it may still be present.

Conservation- The sites are in the Upper Teesdale Nature Reserve.

			Cleveland
		Cronkley	Naturalists
18-Jun-06	NY848283	Fell	Field Club



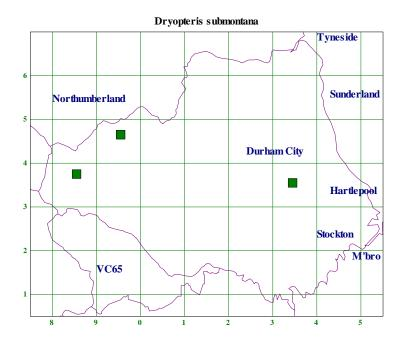
Archive.org



Dryopteris submontana Rigid Buckler Fern

National Status Scarce County Status Rare

Not recorded at the time of Gordon Graham's Flora, but now known to be present at three sites, two in the Dales and one on the magnesian limestone. These are this fern's northernmost sites in Britain. They are marked as hortal in the "New Flora", but appear to natural colonists.





Eleogiton fluitans Floating Club-rush

National Status	None
County Status	Not recently recorded.

16 Jul 1970	NY854286	Tarn Dub	Hall, E.M. MacAlister
30 Jul 1981	NY853287	Tarn Dub	Newbold, C.

14/07/04	NY857375	Ireshopeburn, old silver/ lead mine.	J L Durkin
04/11/07	NY955464	Ramshaw	J L Durkin
2006	NZ341352	Raisby quarry	J L Durkin

Epilobium anagallidifolium Alpine Willow Herb

National StatusA "Scottish" speciesCounty StatusRare

County Durham has a large proportion of the English distribution of this willow herb. It is poorly recorded, because of the remoteness of its sites.

19/08/80	NY7938	Burnhope Seat	GGG
1939	NY8128	Cauldron Snout	JWHH &
			Temperley, G W

Northumberland 5 **Derwent Valley** 4 Weardale 3 Teesdale 2 **VC65** 1

9

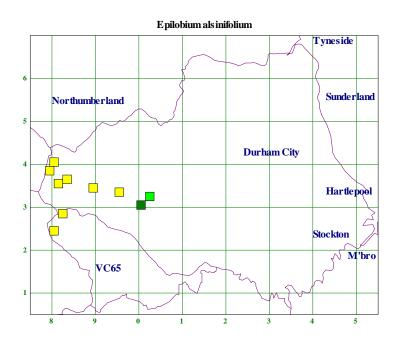
8

Epilobium alsinifolium Chickweed Willowherb

National Status County Status

None Scarce, declining.

01-Jun-78	NY956337	East Todd Sike	Burnip, M.
19-Aug-80	NY793383	Dead Stones	GGG
24-Aug-72	NY833363	Ireshope Moor	GGG
			McCutcheon,
14-Oct-98	NZ021322	Pikestone Fell	D.E.
01-Aug-07	NZ03A	Sharnberry Gill	J L Durkin
		Swinhope	
19-Jun-77	NY891342	Head House	Burnip, M.



Epilobium anagallidifolium

Epipactis atrorubens Dark Red Helleborine

National Status	Scarce
County Status	Scarce

On the magnesian limestone, mostly in disused quarries. The disused quarries at Bishop Middleham and Raisby, both Durham Wildlife Trust reserves, are probably the best British sites for this orchid.

There is one upland site, at Cronkley Fell.

Hybrids with Broad-leaved Helleborine have been identified at Bishop Middleham Quarry by John Richards in 2010.

County Durham has a significant proportion of the national distribution of this species, most of the plants and all the best sites.



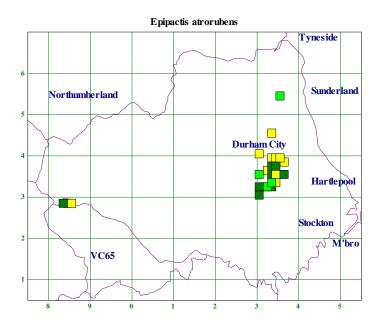
Photographed in County Durham by UKWildflowers.com

Magnesian Limestone sites

			A A C
14/06/06	NZ318327	Thrislington NNR	A & G
	NZ318328		Young
1999	NZ319326	Thrislington NNR	Boyce, R.
11/08/09	NZ319329	Thrislington NNR	J Durkin
		Rough Furze	John Liam
11/08/09	NZ318324	Quarry LWS 7.27	Durkin
2000	NZ3337	Quarrington Hill	Natural
		Grasslands SSSI	England
01/07/10	NZ341375	Quarrington Hill	D Mitchell
		Grasslands SSSI	
01-Aug-		Bishop Middle-	
80	NZ331328	ham Quarry	GGG
11/08/09	NZ330325	Bishop Middle-	John Liam
		ham Quarry	Durkin
09/07/11	NZ330328	Bishop Middle-	John Liam
	NZ330326	ham Quarry	Durkin
	NZ330327		
	NZ331325		
	NZ331326		
	NZ331327		
13-Jun-			DWT Hedges
98	NZ332337	Fox and Hounds	Survey
		High Moorsley	R Strachan
1985	NZ3345	Quarry	& J Durkin
05/07/80	NZ335353	Raisby Quarry	GGG
	NZ335355		
	N2333333		CM Port and
10/07/07	NZ337355	Raisby Grassland	CM Port and R Jackson
10/07/07 30/06/92		Raisby Grassland Hastings Hill	
	NZ337355		R Jackson
	NZ337355 NZ353544	Hastings Hill	R Jackson Hall, D.
30/06/92	NZ337355 NZ353544 NZ36426	Hastings Hill Trimdon Railway	R Jackson Hall, D. Richards,
30/06/92	NZ337355 NZ353544 NZ36426	Hastings Hill Trimdon Railway Walk	R Jackson Hall, D. Richards,

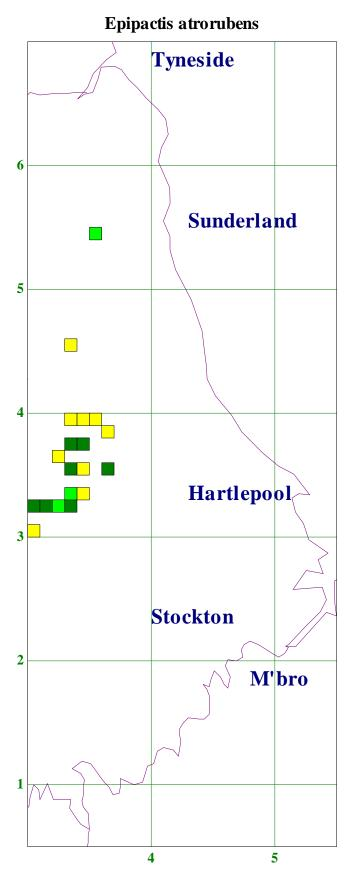


Dark Red Helleborine at Bishop Middleham Quarry



Upper Teesdale Sites

2007	NY8428	Cronkley Fell	Bradshaw Dr ME
31/07/76	NY851283	Cronkley Fell	Lang, D.C.
		Cronkley	
		Fell,	
July1967	NY839282	White Well	Ratcliffe, D.A.



Epipactis dunensis Dune Helleborine

National Status	Rare
County Status	Rare

Recorded from a single site, where it has been known for many years.

Conservation- The plants are in a Local Wildlife Site.

Jul-94	NZ4936	Hart Warren	Chris J. Lowe (Dr.)
--------	--------	-------------	---------------------

Epipactis palustris Marsh Helleborine

National Status None County Status Scarce

07/08/73	NZ4639	Blackhall Rocks	Burnip, M.
21/07/70	NZ4936	Crimdon Dene	GGG
21/07/70	NZ4936	Hart Warren	GGG
11 Aug	NZ318324	Rough Furze	J L Durkin
2009		Quarry CWS 7.27	
Jul 1981	NZ316327	Thrislington	Bruce, C.
		Plantation	
1989	NZ3132	Thrislington	Lowes, M.
		Plantation NNR	

Epipactis palustris

Epipactis leptochila Narrow Lipped Helleborine

National Status	Scarce
County Status	Rare

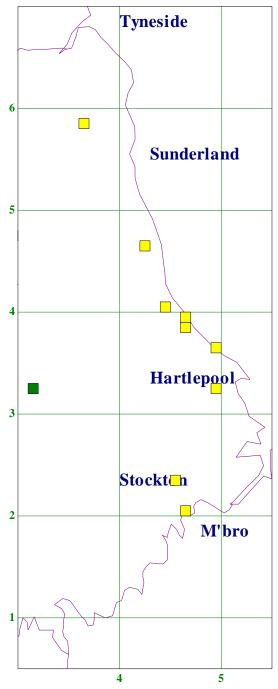
Wooded river banks influenced with lead mining spoil deposits.

The Durham site is the downstream continuation of a much larger Northumberland distribution. Numbers have declined as the site has become more densely wooded. Not seen recently.

Between Wylam and Clara Vale.

Conservation- The plants are in a Local Wildlife Site.

		Tyne riverbanks,	John Liam
22-May-01	NZ125647	Wylam	Durkin



Equisetum pratense Shady Horsetail

National Status	Scarce
County Status	Scarce

Stream banks in upper Teesdale and along the Rookhope Burn.

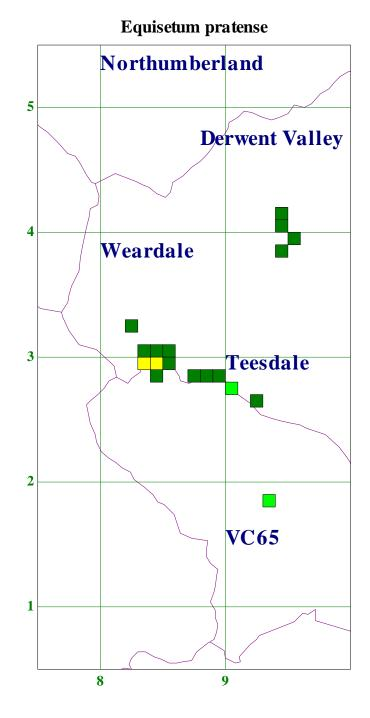
Branched forms are present at most of the sites. The Rookhope branched plants were initially identified as the hybrid with *E. sylvaticum,* but subsequently determined by Marcus Lubiensky as a branched form of E. *pratense.*

County Durham has a significant proportion of the national distribution of this species, and all or almost all of the English population.

Conservation- Most of the Teesdale sites are in the Upper Teesdale National Nature Reserve. The Rookhope sites are partly, but not entirely, in a LWS.

Teesdale sites

		Tees bank at	John
28/05/09	NY823326	Marshes Gill	O'Reilly
2009	NY823327	Forest-in-	Natural
	NY824326	Teesdale	England
	NY826323		
	NY855300		
31-May-		Widdybank	John
07	NY837300	Farm	O'Reilly
19-Jun-		Saur Hill	John
09	NY85453019	Bridge	O'Reilly
		S of Saur Hill	
07-Aug-		Bridge on N	John
09	NY855299	side of beck	O'Reilly
19/06/09	NY85502996	Wheysike	John
	NY85542997	House	O'Reilly
	NY85592985		
		Harwood	Ann &
		Beck,	Gordon
28-Jul-07	NY85622987	bankside	Young
11/05/12	NY875281	Sun Wood	iSpot
			Wood, D&
30/06/06	NY8828	High Force	Woods, M
21-Jun-		Winch	Jones,
99	NY9027	Bridge, VC65	Vincent
		N of Park	John
05/06/07	NY924263	End Wood	O'Reilly
27/07/91	NY933188	High Hat	Sykes, M.
02/06/80	NZ161173	Gainford	GGG



Rookhopedale Sites

27/05/11	NY947405	Rookhope	A McLay
	NY946411	Burn	
1998	NY943417	Rookhope	John Durkin
	NY946407	Burn	
		Rookhope	A and G
27/04/05	NY944416	Burn	Young
		Rookhope	A and G
20/06/05	NY953390	Burn	Young

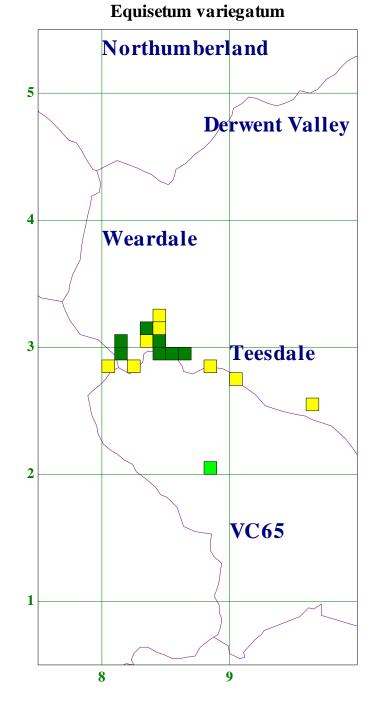
Equisetum variegatum Variegated Horsetail

National Status	Scarce
County Status	Scarce

Rare on wet rock ledges and damp eroded soil at Widdybank and formerly down the Tees to Middleton in Teesdale.

Conservation- Most of the sites are in the Upper Teesdale Nature Reserve.

			Wood, D&
30/06/06	NY844298	Cetry Bank	Woods, M
12/07/06	NY8529	Harwood Beck	G Young
	NY8166		A & G
21/05/08	2943	Red Sike	Young
1991	NY818294	Red Sike	Rich, Dr T.
		River Tees, 50m	Ann &
		up-river from	Gordon
12-Jul-06	NY862294	Cronkley Bridge	Young
	NY8603	River Tees,	A & G
28-Jul-07	2960	riverside bank	Young
	NY8163	Roadside at Red	
2011	2950	Sike	J L Durkin
	NY84338		
08/07/09	30938	Sand Sike	J O'Reilly
	NY8152		
2011	3044	Slapestone Sike	J L Durkin
10/09/13	NY8151	Slapestone Sike	J L Durkin
	3043		and SNH.
	NY8150		
	3043		
	NY8150		
	3042		
03/07/09	NY8331	Widdybank Fell	Schober. M
		Widdybank	Graham,
15/09/81	NY842301	Pasture	Rev G G.
		Widdybank	Natural
2009	NY844309	Pasture	England
1989	NY903279	Winch Bridge	Stark, Mr G.



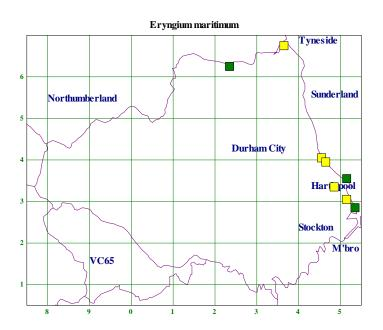
Eryngium maritimum Sea Holly

National Status	None
County Status	Rare

Not seen as a native plant since 1948, but found within its former range in 2011 by David Shimwell.

The Gateshead site was planted in 1990.

17/08/2001		Gateshead Garden Festival site	J L Durkin
1948	NZ4639	Blackhall Rocks	Lowe, R.H.
16/09/2011	NZ511351	Hartlepool North	Shimwell,
		Sands	Dr D.W.

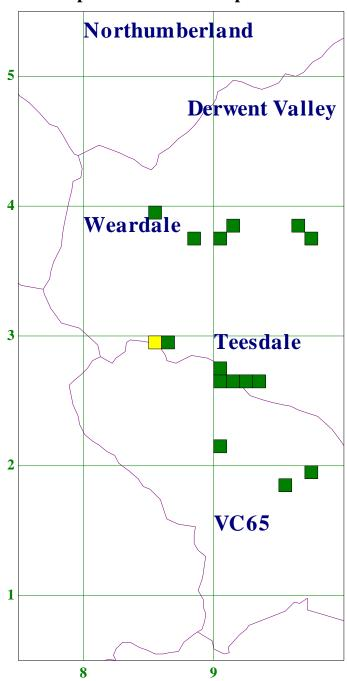


Euphrasia arctica arctica Arctic Eyebright

National StatusData deficientCounty StatusScarce

10 Jul	NY850398	• •	Fiona Corby
2008		north of Black	
		Cleugh, Wearhead	
27 Jun	NY856391	upland haymeadow	J O'Reilly & J
2008		at Irestone	Quinonez
28 Jun	NY861295	Haugh Hill	John & Clare
2008			O'Reilly
27 Jun	NY887378	upland haymeadow	J O'Reilly &
2008		at Rigg Side, St	Julia
		John's Chapel	Quinonez
10 Jun	NY902379	bank in meadow	John
2008		west of Westgate	O'Reilly
09 Jul	NY907218	upland haymeadow	Fiona Corby
2008		east of Wemmergill	
		Hall farm	
04 Jun	NY909268	bank in meadow at	John
2008		Low Way Farm,	O'Reilly
		Holwick	
05 Jun	NY909273	meadow by River	John
2008		Tees	O'Reilly
03 Jun	NY910389	upland haymeadow	John
2008		at Scutter Hill	O'Reilly
19 Jun	NY917263	upland haymeadow	John
2008		E of Millbeck Wood	O'Reilly
05 Jun	NY927263	upland haymeadow	John
2007		by River Tees	O'Reilly
19 Jun	NY931262	upland haymeadow	John
2008		at Stonygill Foot	O'Reilly
13 Jun	NY951185	damp area in semi-	O'Reilly, J
2008		improved hay	and
		meadow, W of	Quinonez, J
		Pitcher House	
11 Jun	NY959187	upland haymeadow	John
2008		at Scoon Ban	O'Reilly
06 Jun	NY963382	meadow W of	John
2008		Horsley Hall	O'Reilly
		Stanhope	
11 Jun	NY970194	edge of upland hay	John
2008		meadow at West	O'Reilly
		Briscoe	-
11/07/08	NY973375	West Newlandside	J O'Reilly J
	NY974375		Quinonez
L	1	1	I

Euphrasia arctica subsp. arctica



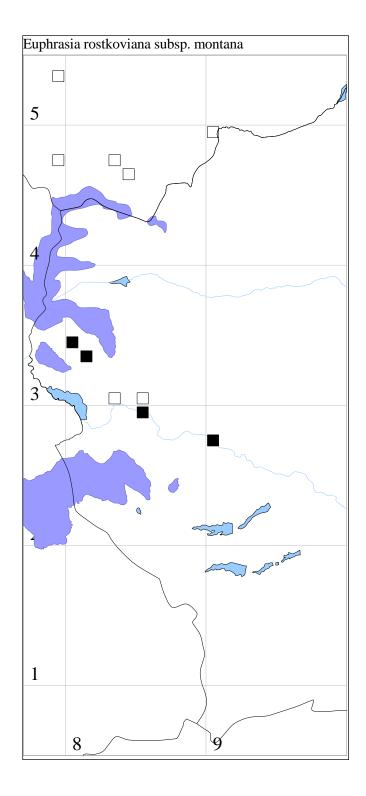
Euphrasia officinalis monticola An Eyebright

National Status	Vulnerable
County Status	Rare

Grassy tracksides.

Conservation- All of the sites are in the Upper Teesdale Nature Reserve and SSSI or in adjacent SSSIs.

	I		I
02-Jul-07	NY813338	Herdship	J O'Reilly
2009	NY823326	Forest-in-	Natural
	NY824325	Teesdale	England
		Widdybank	
13-Jul-08	NY8329	Farm	Simpson, G
21/06/00	NY8034	Frog Hall	Schober, M
02-Jul-07	NY810339	Frog Hall	J O'Reilly
	NY81441	South of	John
18/08/09	33348	Clover Yard	O'Reilly
27/06/02	NY8529	Whey Sike	Schober, M
01/09/07	NY8428	Cronkley Fell	J L Durkin
		Meadow S of	John
03-Jul-07	NY904276	Winch bridge	O'Reilly



Euphrasia ostenfeldii An Eyebright

National StatusScarce, Data deficientCounty StatusRareOne old record, from Teesdale.

Jul 1927	NY8128	Falcon Clints	J. Fraco
Jul 1927	ITIOILO		5.11400

Euphrasia tetraquetra Western Eyebright

National Status	None
County Status	Rare

1981	NZ44K	Castle Eden	Richards, A.J &
		Dene Mouth	Haigh, M.
03/09/81	NZ473388	Blackhall Rocks	Appleyard, Miss P.R.
03/09/81	NZ4639	Blackhall Rocks	Appleyard, Miss P.R.

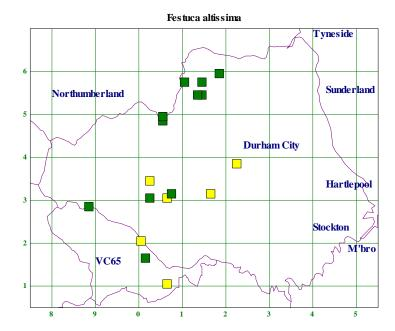
Festuca altissima

Wood Fescue

National Status County Status

None Scarce

		Brignall	
		Banks SSSI	English
1987	NZ01Q	(VC65)	Nature
	NZ0784	. ,	1&C
08-Jul-06	3101	Ayhope Beck	O'Reilly
		Chopwell	J L Durkin
Feb-08	NZ140574	Crags	
		Chopwell	J L Durkin
Feb-08	NZ141574	Crags	
		Gibside,	J L Durkin
10-Feb-08	NZ181594	Snipes Dene	
		Gibside,	J L Durkin
		Viaduct	
10-Feb-08	NZ181596	Wood	
		Hamsterley	
		Forest CWS	
		6.25	
		Sharnberry	
16/04/11	NZ022308	Beck	A McLay
		Hamsterley	
Jun-90	NZ075312	Forest	GGG.
Feb-92	NZ024307	Hamsterley	V Standen
		Forest CWS	
	NZ077311	6.25	
			Wood, D &
30/06/06	NY8828	High Force	Woods, M
30/06/06	NY8828	High Force Milkwellburn	Woods, M
30/06/06 Nov-09	NY8828 NZ1057	-	Woods, M J L Durkin
		Milkwellburn	
	NZ1057	Milkwellburn Wood	J L Durkin
Nov-09	NZ1057 NZ0541	Milkwellburn Wood Muggleswick	J L Durkin Richards,
Nov-09	NZ1057 NZ0541	Milkwellburn Wood Muggleswick Woods	J L Durkin Richards,
Nov-09 10/09/09	NZ1057 NZ0541 4886	Milkwellburn Wood Muggleswick Woods Muggleswick	<mark>J L Durkin</mark> Richards, A.J.
Nov-09 10/09/09	NZ1057 NZ0541 4886 NZ054488	Milkwellburn Wood Muggleswick Woods Muggleswick	<mark>J L Durkin</mark> Richards, A.J.
Nov-09 10/09/09	NZ1057 NZ0541 4886 NZ054488 NZ051491	Milkwellburn Wood Muggleswick Woods Muggleswick Woods	<mark>J L Durkin</mark> Richards, A.J.
Nov-09 10/09/09 06/04/11	NZ1057 NZ0541 4886 NZ054488 NZ051491 to	Milkwellburn Wood Muggleswick Woods Muggleswick Woods Muggleswick	J L Durkin Richards, A.J. J L Durkin
Nov-09 10/09/09 06/04/11	NZ1057 NZ0541 4886 NZ054488 NZ051491 to	Milkwellburn Wood Muggleswick Woods Muggleswick Woods Muggleswick Woods	J L Durkin Richards, A.J. J L Durkin
Nov-09 10/09/09 06/04/11	NZ1057 NZ0541 4886 NZ054488 NZ051491 to	Milkwellburn Wood Muggleswick Woods Muggleswick Woods Muggleswick Woods Pontburn	J L Durkin Richards, A.J. J L Durkin
Nov-09 10/09/09 06/04/11 06/04/11	NZ1057 NZ0541 4886 NZ054488 NZ051491 to NZ052491	Milkwellburn Wood Muggleswick Woods Muggleswick Woods Muggleswick Woods Pontburn Woods, W	J L Durkin Richards, A.J. J L Durkin J L Durkin
Nov-09 10/09/09 06/04/11 06/04/11	NZ1057 NZ0541 4886 NZ054488 NZ051491 to NZ052491	Milkwellburn Wood Muggleswick Woods Muggleswick Woods Muggleswick Woods Pontburn Woods, W Trust	J L Durkin Richards, A.J. J L Durkin J L Durkin
Nov-09 10/09/09 06/04/11 06/04/11 16/04/06	NZ1057 NZ0541 4886 NZ054488 NZ051491 to NZ052491 NZ1454	Milkwellburn Wood Muggleswick Woods Muggleswick Woods Muggleswick Woods Pontburn Woods, W Trust Pontburn	J L Durkin Richards, A.J. J L Durkin J L Durkin
Nov-09 10/09/09 06/04/11 06/04/11 16/04/06 01/08/13	NZ1057 NZ0541 4886 NZ054488 NZ051491 to NZ052491 NZ1454 NZ1454	Milkwellburn Wood Muggleswick Woods Muggleswick Woods Muggleswick Woods Pontburn Woods, W Trust Pontburn Woods Shipley & Great Woods	J L Durkin Richards, A.J. J L Durkin J L Durkin J L Durkin J L Durkin English
Nov-09 10/09/09 06/04/11 06/04/11 16/04/06	NZ1057 NZ0541 4886 NZ054488 NZ051491 to NZ052491 NZ1454	Milkwellburn Wood Muggleswick Woods Muggleswick Woods Pontburn Woods, W Trust Pontburn Woods Shipley &	J L Durkin Richards, A.J. J L Durkin J L Durkin J L Durkin
Nov-09 10/09/09 06/04/11 06/04/11 16/04/06 01/08/13	NZ1057 NZ0541 4886 NZ054488 NZ051491 to NZ052491 NZ1454 NZ1454	Milkwellburn Wood Muggleswick Woods Muggleswick Woods Muggleswick Woods Pontburn Woods, W Trust Pontburn Woods Shipley & Great Woods SSSI Deepdale,	J L Durkin Richards, A.J. J L Durkin J L Durkin J L Durkin J L Durkin English
Nov-09 10/09/09 06/04/11 06/04/11 16/04/06 01/08/13	NZ1057 NZ0541 4886 NZ054488 NZ051491 to NZ052491 NZ1454 NZ1454	Milkwellburn Wood Muggleswick Woods Muggleswick Woods Muggleswick Woods Pontburn Woods, W Trust Pontburn Woods Shipley & Great Woods SSSI	J L Durkin Richards, A.J. J L Durkin J L Durkin J L Durkin J L Durkin English Nature
Nov-09 10/09/09 06/04/11 06/04/11 16/04/06 01/08/13	NZ1057 NZ0541 4886 NZ054488 NZ051491 to NZ052491 NZ1454 NZ1454	Milkwellburn Wood Muggleswick Woods Muggleswick Woods Muggleswick Woods Pontburn Woods, W Trust Pontburn Woods, W Trust Pontburn Shipley & Great Woods SSSI Deepdale, Raven Scar (VC65)	J L Durkin Richards, A.J. J L Durkin J L Durkin J L Durkin J L Durkin English
Nov-09 10/09/09 06/04/11 06/04/11 16/04/06 01/08/13 1984 26/05/13	NZ1057 NZ0541 4886 NZ054488 NZ051491 to NZ052491 NZ1454 NZ13785423	Milkwellburn Wood Muggleswick Woods Muggleswick Woods Muggleswick Woods Pontburn Woods, W Trust Pontburn Woods Shipley & Great Woods SSSI Deepdale, Raven Scar (VC65) Deepdale	J L Durkin Richards, A.J. J L Durkin J L Durkin J L Durkin English Nature J L Durkin
Nov-09 10/09/09 06/04/11 06/04/11 16/04/06 01/08/13 1984	NZ1057 NZ0541 4886 NZ054488 NZ051491 to NZ052491 NZ1454 NZ13785423	Milkwellburn Wood Muggleswick Woods Muggleswick Woods Muggleswick Woods Pontburn Woods, W Trust Pontburn Woods, W Trust Pontburn Shipley & Great Woods SSSI Deepdale, Raven Scar (VC65)	J L Durkin Richards, A.J. J L Durkin J L Durkin J L Durkin J L Durkin English Nature



Festuca arenaria Rush-leaved Fescue

National Status Scarce County Status Rare.

		Hawthorn	
07/06/06	NZ4446	Hive	G Young
08-Jul-01	NZ5328	North Gare	Lawrence I.C.
		Seaton Sands	J O'Reilly & C
08/06/03	NZ52J	and Snook	Coleman

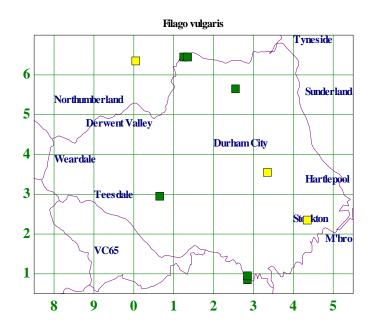
Festuca arenaria Tyneside 6 Sunderland 5 4 Hartlepool 3 Stockton 2 M'bro 1 4 5

Filago	vulgaris

Common Cudweed

National Status County Status Near Threatened Rare

Very rare in dry sandy places.



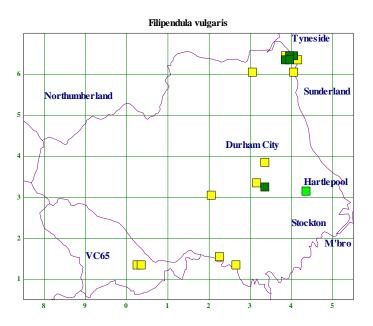
		Hamsterley	
1960	NZ0629	Forest	Wanless, T.W.
01-Jul-07	NZ2556	Tyne Yard	Andy Mclay
11-Jul-72	NZ439231	Norton	GGG

Filipendula vulgaris

Dropwort

National StatusNoneCounty StatusScarce, declining.

The main sites for this southern species are, perversly, at the northern edge of the magnesian limestone.



1986	NZ0213	Kilmond Scar	English
	NZ0313	SSSI	Nature
		Bishop	
		Middleham	
11/08/09	NZ332327	Quarry SSSI	J L Durkin
		Cleadon	Julia
29/07/10	NZ387635	Waterworks	Quinonez
		Crookfoot	
14/09/93	NZ433312	Reservoir	Lowe, C.J.
		Marsden	
1999	NZ4064	Grotto, S of.	Boyce, R.
		Marsden Old	Matt
2011	NZ395643	Quarry	Hawking
			Matt
2011	NZ404644	Rocket Green	Hawking
18-Aug-	NZ3960	South Shields	HS/FC for E3
05	6377	Golf Course	Ecology

Frankenia laevis Sea Heath

National Status Near Threatened County Status Rare

A single, probably doubtful record from possibly suitable habitat. Needs checking.

Apr 1989 NZ520261	Tioxide	Newell
-------------------	---------	--------

Fumaria purpurea Purple Ramping –Fumitory

National Status	Scarce
County Status	Extinct

No recent records.

Galeopsis angustifolia Red Hemp-nettle

National Status	Critically Endangered
County Status	Extinct

No recent records.

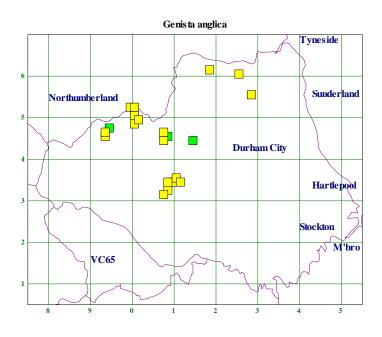
Genista anglica Petty Whin

National StatusNear ThreatenedCounty StatusScarce

On the road verges of the lower heather moors, between Bedburn and Wolsingham and at Muggleswick and Stanhope Commons.

Formerly more widespread, the map shows a very strong decline.

		Baxton Law	McCutcheon
21/05/99	NY941471	verge	D.E.
		Stuartfield	
		Moor LWS	Valerie
Feb-94	NZ0845	1.24	Standen
Jul-91	NZ144447	Ragpath	V Standen
-		Heath LWS	
		1.25	
1989	NZ145448		Dunn, T.C.



Gentiana verna Spring Gentian

National Status	Nationally Rare
County Status	Scarce

In short grazed turf on limestone, upper Teesdale.

County Durham, famously, has a significant proportion of the national distribution of this species.

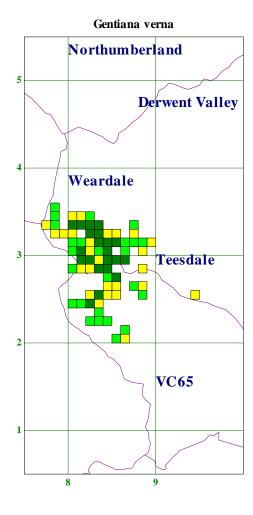
Conservation- Most of the sites are in the Upper Teesdale Nature Reserve or in adjacent SSSIs.

05/06/93	NY781353	Crook Burn	GGG
	NY781354		
	NY782344		
26/06/93	NY781336	Herdship Fell	GGG
	NY781334		
	NY781343		
	NY780333		
05/06/93	NY782341	Herdship Fell	GGG
	NY782343		
	NY782341		
	NY783344		
			Natural
2009	NY811337	Herdship	England
1985	NY782345	Holdenhurth	Wilson, P.J.
	NY782348	Band	
28/05/93	NY805314	Pikestone Hurth	GGG
			Natural
2009	NY808339	Hill End	England
26/06/93	NY810310	Cow Green	GGG
26/06/93	NY814312	Long Band	GGG
26/06/93	NY814312	West Common	GGG
26/06/93	NY815312	West Common	GGG
28/05/93	NY815308	Cow Green	GGG
21/05/08	NY815306	Cow Green	A & G
	NY8168	Nature Trail	Young
	2997		
08/05/12	NY816301	Cow Green	iSpot
		Widdybank	A & G
21/05/08	NY817296	Exclosure	Young
28/05/93	NY818308	Cow Green	GGG
06/06/93	NY819309	The Knott	GGG
		Above Wild	M Schober
15/09/09	NY824295	Scar	
17/06/93	NY829332	Langdon	GGG
	NY830330	Common	

12/06/02	NIV020224	Longdon	666
12/06/93	NY829334	Langdon	GGG
	NY831333	Common	
	NY831334		
12/06/93	NY829333	Birk Sike	GGG
	NY8300		Natural
2009	3318	Tarnhole Edge	England
02-Jul-93	NY8229	Widdybank Fell	Wood DC
03-Jul-09	NY8331	Widdybank Fell	Schober M
		Widdybank	Natural
2009	NY844309	Pasture	England
		Widdybank	McCutcheon
27-Jul-96	NY8330	Pasture	D.E.
			Natural
2009	NY844313	Langdon Beck	England
1993	NY833333	Langdon	GGG
	NY836331	Common	
	NY838331		
04-Jul-09	NY844309	Sand Sike	J O'Reilly
06/06/93	NY838309	Sand Sike	GGG
2009	NY8263	Harwood	Natural
2009	3236	naiwoou	England
	NY8330		Lingiana
	3288		
	NY8293 3330		
11/06/93	NY844314	Harwood Beck	GGG
11/06/93	NY827325	Harwood Beck	GGG
1985	NY844298	Cetry Bank	Wilson, P.J.
2009	NY847296	Cetry Bank	Natural
	NY847297		England
12/07/06	NY8529	Harwood Beck	G Young
30-Jul-09	NY852312	Langdon Beck	Schober M
06/06/93	NY854314	Old Folds	GGG
		Tees, 50m up-	A & G
12-Jul-06	NY860295	river past gate	Young
1985	NY859297	Haugh Hill	Wilson, P.J.
12/06/93	NY861295	Haugh Hill	GGG
1993	NY862314	High Hurth Edge	GGG
	NY865312		
1985	NY864313	High Hurth Edge	Wilson, P.J.
1993	NY866308	Middle Hurth	GGG
1993	NY870312	High Hurth	GGG
1993	NY871313	High Hurth	GGG
		Fendrith Hill	Valerie
Oct-90	NY8733	LWS 3.16	Standen
28/05/94	NY886310	High Beck Head	GGG
1985	NY895313	Valence Lodge	Wilson, P.J.
		- 4.0.00 20460	



Photographed in County Durham by UKWildflowers.com



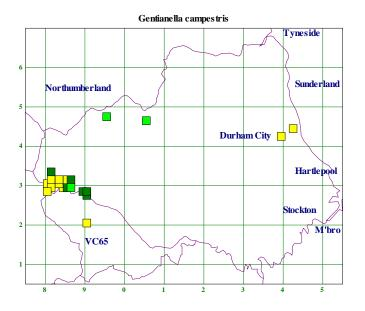
VC 65 Sites

05/06/94	NY844222	Close House	Hedley, SM
	NY846222	Hurst	
04/06/94	NY882259	Comb Stones	Hedley, SM
		Gill	
01/09/07	NY8328	Cronkley Fell	J L Durkin
29/04/07	NY8542		
	2712	Cronkley Fell	Robson, C
1994	NY841279	Cronkley Fell	Findlay, I.
	NY841281		
1985	NY843284	Cronkley Fell	Wilson, P.J.
	NY845285		
18/06/06		Cronkley Fell	
	NY842283	exclosure	CNFC
1994	NY849284	Cronkley Knoll	Findlay, I.
04/06/94	NY876261	Green Fell End	Hedley, SM
04/06/94	NY876262	Green Fell	Hedley, SM
		Hurth	
05/06/94	NY856204	Green Thumb	Hedley, SM
05/06/94	NY862217	Hurth Edge	Hedley, SM
17/05/06	NY8325	Long Crag	Robson, C
1998	NY8322	Lune Forest	English
	NY8322	SSSI	Nature
Jul-05	NY824246	Mickle Fell top	R Corner, J
		_	Roberts,
			Linda
			Robinson
1990	NY8124	Mickle Fell top	English
	NY8024		Nature
1994	NY845284	Thistle Green	Findlay, I.
12/06/94	NY827229	White Band	Hedley, SM
12/06/94	NY830230	White Band	Hedley, SM
12/06/94	NY831230	White Band	Hedley, SM
1994		White Well	
	NY838282	Green	Findlay, I.

Gentianella campestris Field Gentian

National Status	Vulnerable
County Status	Scarce

Mostly in Teesdale, with two sites in the Derwent Valley and old records on the magnesian limestone.



12 Aug 09	NY81997 33466	Between Force Foot and Rigg Side	John O'Reilly
10 Aug 96	NY956478	Boltshope Park	Mccutcheon,
			D.E.
21 Jul 97	NY8629	Cronkley Bridge	McCutcheon,
			D.E.
09 Aug 09	NY818332	Harwood Beck	Andy Mclay
28 Jun 08	NY859296	Harwood Beck,	John O'Reilly
		steep bankside	
28 Jun 08	NY858297	Haugh Hill	John O'Reilly
28 Jun 08	NY859297	Haugh Hill	John O'Reilly
28 Jun 08	NY858296	Haugh Hill	John O'Reilly
16 Jul 97	NZ0546	Honey Hill	McCutcheon,
			D.E.
1988	NY951474	Jeffrey's Rake	Simpson, Mr G.
19 Jun 03	NY8631	Langdon Beck	Schober, Marie
28 Aug 79	NY954479	Ramshaw	Burnip, Mrs M.
29 Jul 08	NY897282	Tees bank	O'Reilly, John
		between	
		Wynch Bridge	
		and Holwick	
		Head	
29 Jul 08	NY901280	Tees bank	John O'Reilly
		upstream of	
		Low Force	
			1

1980 NY82E Widdybank Fell Tennant, D.J.

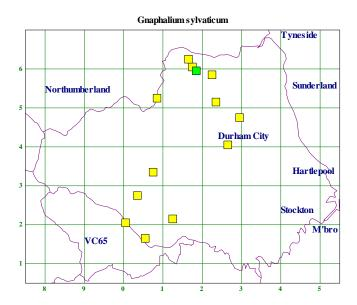
Gnaphalium sylvaticum Heath Cudweed

National Status Endangered County Status Rare

Rare and severely declining, on sandy soils.

Formerly abundant at Owlet Hill, but probably extinct there now.

		Blackburn	Burnip, Mrs
25/09/77	NZ072336	Lodge	м.
07/11/74	NZ161621	Burn Hills	Groom, R.E.
		Finchale	Moses, Mrs
01/10/77	NZ294472	Priory	Ρ.
05/08/77	NZ030279	High Acton	Lear, Mrs B.
1997	NZ181598	Owlet Hill	Durkin, J.
		Thornley	
1988	NZ178605	Wood	Groom, R.E.
			McCallum
10/09/77	NZ236515	Hett Hills	Webster M



Groenlandia densa Opposite-leaved Pondweed

National Status	Vulnerable	
County Status	Rare	

			Faber
2007	NZ3124	Preston-le-Skerne	Maunsell
21/10/71	NZ318267	Swan Carr	GGG

Gymnocarpium robertianum Limestone Oak Fern

Gymnocarpium robertianum

National Status	Scarce
County Status	Rare

On an old mine wall in Swinhope, Weardale, covering about a square metre.

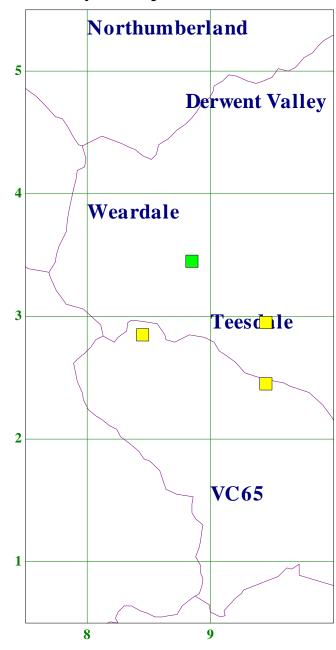
The Weardale site is one of the northernmost British locations for this fern.

There is a 1969 record from Middleton Quarry, which needs investigating.

There is an old record from Hudeshope Beck-"limestone cliffs on the banks of the stream that runs into the Tees at Middleton" 1868 Baker and Tate.

It was seen in the county in 1920 by G W Temperley and R B Cooke, but no locality was given.

		Swinhope	
28/06/05	NY885342	Moor LWS	John Liam Durkin
		Hudeshope	
1868	NY9429	Beck	Baker and Tate
		Middleton	
1969	NY948245	Quarry SSSI	Unknown
		Cronkley	
1863	NY82P	Fell	Brown, W H



Helianthemum oelandicum levigatum Teesdale Rockrose

National Status	Vulnerable
County Status	Rare

.

Limestone outcrops on Cronkley Fell. At 535 metres, now mostly in "exclosures". This is all of the distribution of this subspecies.

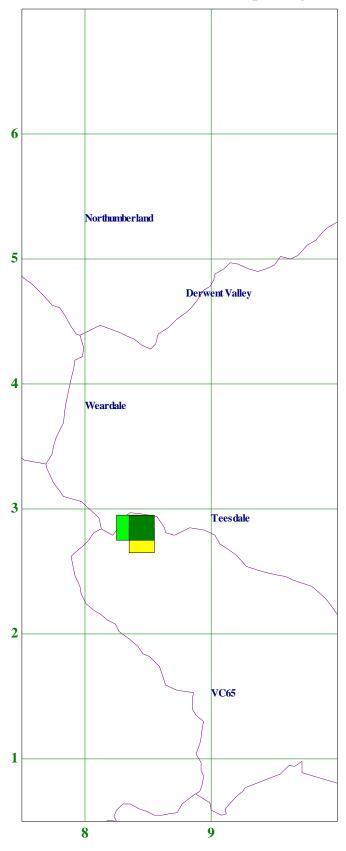
Conservation- The sites are all in the VC65 part of the Upper Teesdale National Nature Reserve.

		Cronkley Fell	Wild Flower
22/06/05	NY842283	exclosure	Society
		Cronkley Fell	Jones,
22/06/99	NY848283	exclosure	Vincent
1993		White Well	
	NY838282	Green	Findlay, I.
1979	NY845284	Cronkley Fell	Blakemore J
1992	NY849284	Cronkley	Findlay, I.
		Knoll	



Photographed in Teesdale by UKWildflowers.com

Helianthemum oelandicum subsp. levigatum



Helleborus foetidus Stinking Hellebore

National Status	Scarce
County Status	Probably hortal

"Scarce Plants in Britain" and the "New Atlas" say that this species is not native north-east of the Wirral-Thames line. It is, though, long established at several sites on the banks of the Tees at Whorlton. The other sites are definitely "hortal" records, either planted or garden escapes.

15/06/05	NZ164473	Lanchester Way, on wall	A & G
		opposite the old station	Young
06/05/13	NZ240613	Norwood Nature Reserve	J L Durkin
01/07/11	NZ2252	West Pelton	J L Durkin
1986	NZ105147	Whorlton Banks CWS	Graham,
		6.12	Mrs P.S.
1997	NZ110145	Whorlton	Sykes, M.
10/04/93	NZ106146	Whorlton Banks CWS	Graham,
		6.12	Rev G.G.
10/03/92	NZ105146	Whorlton Banks CWS 6.12	Burnip, M.

Hippocrepis comosa

Horseshoe Vetch

National Status None County Status Rare

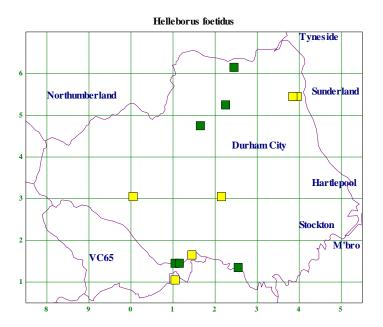
May 1994	NZ5223	BASF plc site	P. Chester
06 Jul 1973	NZ3235	Quarrington Hill	Thompson,
			Mrs K.
08/06/08	NZ43Y	Crimdon Dene	John O'Reilly
17/08/11	NZ465396	Blackhall Rocks	Andy Mclay

Hippophae rhamnoides Sea Buckthorn

National Status	Scarce
County Status	Frequent planted/hortal

Introduced, widely planted on the coast and by the estuaries.

"One thousand buckthorns were planted at Seaton Carew by Charles Carter, captain of the Golf Club" about 1929, Hornby 1974. This is still the largest site for this plant in the county. Efforts are being made to control its dominance at this site.



Hieracium

This account follows "The Atlas of British and Irish Hawkweeds" 2011. Most of the records are from herbarium specimens.

Hieracium taxa are difficult to determine, and have rarely been recorded in the county since the 1980s. All records, of any date, are included here.

The absence of recent records is more likely to be due to lack of recording than to the extinction of these taxa.

Hieracium bakeranum **Baker's Hawkweed**

National Status County Status		Extinct Extinct	
Sep 1859	NY8928	River Tees, south side upstream of	Baker, Mr J.G.

Winch Bridge

Hieracium crebridens Chapel-le-Dale Hawkweed

National Status Vulnerable County Status Rare

1922	NY90328	River Tees at	Robinson, F.
	0	Winch Bridge	
23 Jul 1908	NY9027	Winch Bridge,	Foggitt,
		south side	Thomas J
1922	NY9027	Winch Bridge	Anon, A.

Hieracium integratum **Toothless Hawkweed**

National Status	Endangered
County Status	Rare, probably
	introduced here.

2000+	NZ52	Teesside	Vince Jones
-------	------	----------	-------------

Hieracium iricum Erin Hawkweed

National Status	None, a "Scottish"
	species
County Status	Rare

22/06/2005	NY862294	Cronkley Bridge	Wild Flower Society
1867	NY8228	Falcon Clints, east	Baker
	NY8128	Falcon Clints, west	and Tate
	NY8531	Langdon Beck bridge,	
		near	
	NY9027	Winch Bridge	
22 Jun 1996	NY92D	Winch Bridge, south	Jones,
		side	Vincent
15 Jun 1998	NY92M	Middleton in	Baker,
		Teesdale	Neil

Hieracium peccense Peak Hawkweed

National Status Vulnerable County Status Rare

Hieracium pycnotrichum **Dense-leaved Hawkweed**

National Status Extinct County Status Extinct

05 Aug 1876 NZ2029 Bishop Auckland Soutter, J.P.

Hordelymus europaeus Wood Barley

National Status	Scarce
County Status	Scarce

Scarce in riverbank woodlands, by the Tees around Barnard Castle, the Wear around Bishop Auckland, and the Derwent around Rowland's Gill.

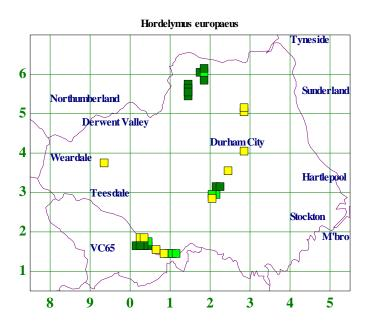
Most sites for this grass consist of a single clump, of about one square metre. Bellburn Wood and Gibside West Wood have patches of about ten square metres. Deepdale is the best site, with hundreds of plants over several hectares in two kilometres of the wood.

Though this grass is usually described as liking basic soils, some of the Derwent Valley sites are fairly acidic, and in Lands Wood one of the patches is in bilberry. Lands Wood is one of the northernmost British locations for this grass.

There are no records yet for Brignall Banks, VC65, which seems to be a likely site given its proximity and similarity to Deepdale.

Conservation

While most of its sites are in LWSs, few are in SSSIs.



07/06/10	NZ2231	Bellburn Wood	A McLay
13/08/97	NZ2029	Bishop Auckland	Graham, P.S.
13/08/97	NZ217293	Bracket Wood	GGG
		Brack's Wood	
Jul-97	NZ218294	LWS 3.47	Wharton, S.
01/05/00	NZ1457	Chopwell Crags	J L Durkin
Aug 2012	NZ031163	Deepdale Wood	J L Durkin
	NZ032163	VC65	
	NZ033164		
	NZ034164		
	NZ03571		
	16521		
	NZ01508		
	16317		
	NZ01542		
	16293		
	NZ0150		
May	1629		
2013	NZ0143		
	1629		
July 2012	NZ033168	Ray Gill Wood	J L Durkin
June		VC65	
2013	NZ030168		
	NZ04653	Flatts Wood	
20/08/13	16924		J L Durkin
31-Jul-94	NZ0417	Flatts Wood	DTNFC
18/08/91	NZ046168	Flatts Wood	Sykes, M.
26-Jan-		Gibside, West	John Liam
08	NZ180581	Wood	Durkin
May	NZ18108	Lands Wood	John Liam
2013	61208	(not WT)	Durkin
May	NZ18230	Lands Wood	John Liam
2013	61213	(Wland Trust)	Durkin
		Paddock Hill	John Liam
01/05/05	NZ1760	Wood	Durkin
		Paddock Hill	
Jun-92	NZ180604	Wood	Westerberg S
		Pont Burn Wood	Labor Li
01 1.1 05	NI7145C	WT Compartment	John Liam
01-Jul-05	NZ1456	2B Pontburn Wood,	Durkin
		WT Compartment	John Liam
24/03/09	NZ148558	3D	Durkin
1997	NZ1760	Thornley Wood	Westerberg S
15/04/06	NZ2131	Vinovia	J & C O'Reilly
21-Jul-98	NZ106146	Whorlton	Sykes, M.
Jul-99	NZ107146	Whorlton	Kay, G.M.
Jul-94	NZ109147	Whorlton	Peacock, H
07-Jul-92	NZ110144	Whorlton	Peacock, H
05/08/97	NZ110145	Whorlton	Sykes, M.

Hordeum marinum Sea

Sea Barley

National StatusVulnerableCounty StatusRare

Recorded on the coast in the south of the county.

		Blackhall	Temperley, G
1939	NZ4639	Rocks	W and JWHH
			Temperley, G
1939	NZ5130	Seaton Carew	W and JWHH
17/09/06	NZ52J	Seaton Carew	DYNFC

Hyoscyamus niger

Henbane

National Status None County Status Scarce

No recent records.

1973	NZ378546	Barnes Park	Hall, D.
09 Jul 1968	NZ290143	Darlington	Durham Flora
25 Aug 1979	NZ496360	Hart Warren	Appleyard P.R.
22 Sep 1988	NZ516329	Hartlepool	Appleyard P.R.
1973	NZ378546	Silksworth	Hall, D.
1971	NZ391387	Wheatley Hill	GGG

Hydrocharis morsus-ranae Frogbit

National Status	Vulnerable
County Status	Rare/extinct

Formerly abundant at Ryton Willows SSSI, particularly in the Curling Pond, but dying out around 2000. This was its northernmost British native site. Still present at some nearby sites, including garden ponds, to which plants had been transferred. The introduction at Thornley Woods died out. The other sites are hortal.

Conservation- The former Ryton Willows site is an SSSI.

22-Jul-91	NZ152650	Ryton Willows	Rutherford S
1996	NZ155649	Ryton Willows	Durkin J
24/09/90	NZ177605	Thornley Wood	Westerberg S
		Boldon Colliery	
25/06/13	NZ353622	Wood Pond	J L Durkin
09-Jul-07	NZ337655	Jarrow	Andy Mclay
19/09/07	NZ383423	Pesspool Wood	John O'Reilly
05/03/93	NZ408153	Carter Moor	Scaife, R W

Hypericum montanum Pale St John's Wort

National StatusNear ThreatenedCounty StatusScarce

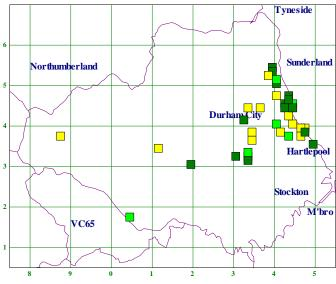
Scarce in rough grassland, scrub and open woodland, mainly on the magnesian limestone, but also in the dales.

There has been a considerable decline, as can be seen from the map. Perhaps, though, slightly under-recorded.

Jun-91NZ0491740LWS 6.360Standen27/09/07NZ190300Escomb PasturesCunning- ham K13-Jun- 98NZ33230Fox and HoundsSurvey98NZ332337Fox and HoundsSurvey09/07/11NZ3329324Bishop Middle- ham QuarryJohnNZ33083270NZ33093299JohnDurkinNZ33093299NZ33093299MarcianMclay109/07/11NZ3373140Island FarmAndy Mclay119/07/07NZ390544Tunstall HillsBoyce, R.13/07/10NZ395380Tunstall HillsAndcLay13/07/10NZ390544Forden coastGGG13/07/10NZ407517Ryhope DeneGGG13/06/98NZ4407517HesledenJL Durkin13/06/98NZ440458Hawthorn DeneJL Durkin13/06/98NZ440458Hawthorn HiveKichardson M E1980NZ440458Hawthorn HiveSichardson M E1980NZ440458Hawthorn HiveMichardson M E1990NZ440458Hawthorn HiveMichardson M E1906/90NZ44454EasingtonMichardson M E19/06/90NZ4445Colliery CoastYoung19/06/90NZ4445Fire PointMitchell D19/06/90NZ44455Fire PointMitchell D19/06/90NZ44935EmbankmentAllen2009NZ44935EmbankmentAllen			Flatts Wood	Valerie
27/09/07NZ190300Escomb PasturesCunning- ham K13-Jun- 98NZ332337Escomb PasturesDWT13-Jun- 98NZ332337Fox and HoundsSurvey09/07/11NZ33293254Bishop Middle- ham QuarryJohnNZ33083270NZ33083270DurkinDurkinNZ33093259NZ33093259MClay21/02/07NZ337314Island FarmAndy Mclay1999NZ390544Tunstall HillsBoyce, R.13/07/10NZ39538Tunstall HillsAMcLay28/08/93NZ407517Ryhope DeneGGG20/06/96NZ4347Horden coastGGG13/06/98NZ436379HesledenDines, T.22/06/1145444Hawthorn DeneJ L Durkin22/06/11A5444Hawthorn MiceRichardson M E1980NZ440458Hawthorn HiveRichardson M E1980NZ442452Beacon HillMichardson M E14/08/80NZ442452Beacon HillMichardson M E11/07/95NZ4444Colliery CoastYoung19/06/90NZ4445Live PointMitchell D17/08/11NZ4935Cross GillA McLay2009NZ4935EmbankmentAllen	Jun-91	NZ049174		
27/09/07NZ190300Escomb Pasturesham K13-Jun- 98NZ332337Fox and HoundsSurvey98NZ332337Fox and HoundsSurvey09/07/11NZ33293254Bishop Middle- ham QuarryJohn DurkinNZ33083270NZ33093259JohnNZ33093259NZ33093259Mclay21/02/07NZ337314Island FarmAndy Mclay1999NZ390544Tunstall HillsBoyce, R.13/07/10NZ39538Tunstall HillsAMcLay28/08/93NZ407517Ryhope DeneGGG20/06/96NZ4347Horden coastGGG13/06/98NZ436379HesledenJines, T.22/06/1145444Hawthorn DeneJ L Durkin22/06/11A5444Hawthorn Andy MclayRichardson M E1980NZ440458Beacon HillRichardson M E1980NZ440458Beacon HillCi and A M E1990NZ4444Colliery CoastYoung19/06/90NZ4445Hive PointMitchell D17/08/11NZ475382Cross GillA McLay19/06/90NZ44935Hart Warren RailwayMartin2009NZ4935EmbankmentAllen				Cunning-
13-Jun- 98NZ332337Fox and HoundsDWT Hedges98NZ332337Fox and HoundsSurvey09/07/11NZ33293254Bishop Middle- ham QuarryJohn DurkinNZ33083270NZ33083270DurkinNZ33093259NZ3093259Mclay21/02/07NZ337314Island FarmAndy Mclay1999NZ390544Tunstall HillsBoyce, R.13/07/10NZ395538Tunstall HillsA McLay28/08/93NZ407517Ryhope DeneGGG20/06/96NZ436379HesledenDines, T.13/06/98NZ4949JL Durkin22/06/1145444Hawthorn DeneJ L Durkin29-Jun- 1980NZ440458Hawthorn HiveRichardson M E14/08/80NZ442452Beacon HillRichardson M E14/08/80NZ4444Colliery CoastYoung19/06/90NZ4445Hive PointMitchell D17/08/11NZ475382Cross GillA McLay2009NZ4935EmbankmentAllen	27/09/07	NZ190300	Escomb Pastures	U
98NZ332337Fox and HoundsSurvey09/07/11NZ33293254Bishop Middle- ham QuarryJohnNZ33083270ham QuarryDurkinNZ3003259NZ3003259Madage21/02/07NZ337314Island FarmAndy Mclay1999NZ390544Tunstall HillsBoyce, R.13/07/10NZ395538Tunstall HillsAMcLay28/08/93NZ407517Ryhope DeneGGG20/06/96NZ4367Horden coastGGG22/06/1145444Hawthorn DeneJ L Durkin22/06/1145444Hawthorn MiceJ L Durkin29-Jun-NZ4387Hawthorn HiveMichardson M E1980NZ440458Hawthorn HiveMichardson M E14/08/80NZ442452Beacon HillME12/07/95NZ4444Colliery CoastYoung19/06/90NZ4445Hive PointMitchell D17/08/11NZ475382Cross GillA McLay2009NZ4935EmbankmentAllen				
98NZ332337Fox and HoundsSurvey09/07/11NZ33293254Bishop Middle- ham QuarryJohnNZ33083270ham QuarryDurkinNZ3003259NZ3003259Madage21/02/07NZ337314Island FarmAndy Mclay1999NZ390544Tunstall HillsBoyce, R.13/07/10NZ395538Tunstall HillsAMcLay28/08/93NZ407517Ryhope DeneGGG20/06/96NZ4367Horden coastGGG22/06/1145444Hawthorn DeneJ L Durkin22/06/1145444Hawthorn MiceJ L Durkin29-Jun-NZ4387Hawthorn HiveMichardson M E1980NZ440458Hawthorn HiveMichardson M E14/08/80NZ442452Beacon HillME12/07/95NZ4444Colliery CoastYoung19/06/90NZ4445Hive PointMitchell D17/08/11NZ475382Cross GillA McLay2009NZ4935EmbankmentAllen	13-Jun-			Hedges
09/07/11NZ33293254Bishop Middle- ham QuarryJohn DurkinNZ33083270NZ33083270DurkinDurkinNZ3093259NZ3093259Mclay21/02/07NZ337314Island FarmAndy Mclay1999NZ390544Tunstall HillsBoyce, R.13/07/10NZ395538Tunstall HillsA McLay28/08/93NZ407517Ryhope DeneGGG20/06/96NZ436379HesledenDines, T.13/06/98NZ436379HesledenJ L Durkin22/06/1145444Hawthorn DeneJ L Durkin29-Jun-NZ4387Hawthorn MiceKichardson M E1980NZ440458Hawthorn HiveRichardson M E14/08/80NZ442452Beacon HillM E11/07/95NZ4444Colliery CoastYoung19/06/90NZ4445Hive PointMitchell D17/08/11NZ475382Cross GillA McLay2009NZ4935EmbankmentAllen	98	NZ332337	Fox and Hounds	•
NZ33283260 NZ33083270 NZ33093259ham Quarry PDurkinNZ33093259NZ3093259-21/02/07 NZ337314Island Farm NZ390544Andy Mclay1999NZ390544Tunstall HillsBoyce, R.13/07/10NZ395538Tunstall HillsA McLay28/08/93NZ407517Ryhope DeneGGG20/06/96NZ4347Horden coastGGG13/06/98NZ436379HesledenDines, T.22/06/1145444Hawthorn DeneJ L Durkin29-Jun-NZ4387Hawthorn DeneJ L Durkin29-Jun-NZ440458Hawthorn HiveRichardson M E1980NZ442452Beacon HillRichardson M E14/08/80NZ442452Beacon HillRichardson M E19/06/90NZ4445Hive PointMitchell D17/08/11NZ475382Cross GillA McLay2009NZ4935EmbankmentAllen	09/07/11	NZ33293254		-
NZ33083270 NZ33093259NZ3309325921/02/07NZ337314Island FarmAndy Mclay1999NZ390544Tunstall HillsBoyce, R.13/07/10NZ395538Tunstall HillsA McLay28/08/93NZ407517Ryhope DeneGGG20/06/96NZ4347Horden coastGGG20/06/96NZ436379HesledenDines, T.13/06/98NZ436379HesledenJ L Durkin22/06/1145444Hawthorn DeneJ L Durkin29-Jun-NZ4387Hawthorn MiceMc and1980NZ440458Hawthorn HiveMichardson14/08/80NZ442452Beacon HillM E14/08/80NZ4444Colliery CoastYoung19/06/90NZ4445Hive PointMitchell D17/08/11NZ475382Cross GillA McLay2009NZ4935EmbankmentAllen		NZ33283260	•	Durkin
21/02/07 NZ337314NZ337314 NZ338316Island Farm Mclay1999NZ390544Tunstall HillsBoyce, R.13/07/10NZ395538Tunstall HillsA McLay28/08/93NZ407517Ryhope DeneGGG20/06/96NZ4347Horden coastGGG20/06/96NZ436379HesledenDines, T.13/06/98NZ42949JL Durkin22/06/1145444Hawthorn DeneJL Durkin29-Jun-NZ4387Hawthorn MeneJL Durkin1980NZ440458Hawthorn HiveRichardson M E14/08/80NZ442452Beacon HillRichardson M E14/08/80NZ44444Colliery CoastYoung19/06/90NZ4445Hive PointMitchell D17/08/11NZ475382Cross GillA McLay2009NZ4935EmbankmentAllen		NZ33083270		
NZ338316Mclay1999NZ390544Tunstall HillsBoyce, R.13/07/10NZ395538Tunstall HillsA McLay28/08/93NZ407517Ryhope DeneGGG20/06/96NZ4347Horden coastGGG13/06/98NZ436379HesledenDines, T.NZ42949Hawthorn DeneJ L Durkin29-Jun-NZ4387Hawthorn DeneJ L Durkin1980NZ440458Hawthorn HiveRichardson M E14/08/80NZ442452Beacon HillRichardson M E14/08/80NZ4444Colliery CoastYoung19/06/90NZ4445Hive PointMitchell D17/08/11NZ475382Cross GillA McLay2009NZ4935EmbankmentAllen		NZ33093259		
NZ338316Mclay1999NZ390544Tunstall HillsBoyce, R.13/07/10NZ395538Tunstall HillsA McLay28/08/93NZ407517Ryhope DeneGGG20/06/96NZ4347Horden coastGGG13/06/98NZ436379HesledenDines, T.NZ42949Hawthorn DeneJ L Durkin29-Jun-NZ4387Hawthorn DeneJ L Durkin1980NZ440458Hawthorn HiveRichardson M E14/08/80NZ442452Beacon HillRichardson M E14/08/80NZ4444Colliery CoastYoung19/06/90NZ4445Hive PointMitchell D17/08/11NZ475382Cross GillA McLay2009NZ4935EmbankmentAllen	21/02/07	NZ337314	Island Farm	Andv
1999NZ390544Tunstall HillsBoyce, R.13/07/10NZ395538Tunstall HillsA McLay28/08/93NZ407517Ryhope DeneGGG20/06/96NZ4347Horden coastGGG13/06/98NZ436379HesledenDines, T.NZ42949Hawthorn DeneJ L Durkin22/06/1145444Hawthorn DeneJ L Durkin29-Jun-NZ4387Hawthorn MeA & G084639quarryYoung1980NZ440458Hawthorn HiveRichardson M E14/08/80NZ442452Beacon HillM E11/07/95NZ4444Colliery CoastYoung19/06/90NZ4445Hive PointMitchell D17/08/11NZ475382Cross GillA McLay2009NZ4935EmbankmentAllen		NZ338316		-
13/07/10NZ395538Tunstall HillsA McLay28/08/93NZ407517Ryhope DeneGGG20/06/96NZ4347Horden coastGGG13/06/98NZ436379HesledenDines, T.NZ42949Hawthorn DeneJ L Durkin29-Jun-NZ4387Hawthorn DeneJ L Durkin084639quarryYoung1980NZ440458Hawthorn HiveRichardson M E14/08/80NZ442452Beacon HillM E19/06/90NZ4444Colliery CoastYoung19/06/90NZ4445Hive PointMitchell D17/08/11NZ475382Cross GillA McLay2009NZ4935EmbankmentAllen	1999		Tunstall Hills	•
28/08/93NZ407517Ryhope DeneGGG20/06/96NZ4347Horden coastGGG13/06/98NZ436379HesledenDines, T.NZ42949NZ42949JL Durkin22/06/1145444Hawthorn DeneJL Durkin29-Jun-NZ4387HawthornA & G084639quarryYoung1980NZ440458Hawthorn HiveRichardson14/08/80NZ442452Beacon HillRichardson14/08/80NZ442452Beacon HillM E19/06/90NZ4445Hive PointMitchell D17/08/11NZ475382Cross GillA McLay2009NZ4935EmbankmentAllen	13/07/10	NZ395538	Tunstall Hills	
20/06/96NZ4347Horden coastGGG13/06/98NZ436379HesledenDines, T.13/06/98NZ4294922/06/1145444Hawthorn DeneJ L Durkin29-Jun-NZ4387Hawthorn A & G084639quarryYoung1980NZ440458Hawthorn HiveRichardson M E14/08/80NZ442452Beacon HillRichardson M E14/08/80NZ442452Beacon HillG and A21/07/95NZ4444Colliery CoastYoung19/06/90NZ4445Hive PointMitchell D17/08/11NZ475382Cross GillA McLay2009NZ4935EmbankmentAllen	28/08/93	NZ407517	Ryhope Dene	
13/06/98NZ436379HesledenDines, T.13/06/98NZ4294922/06/1145444Hawthorn DeneJ L Durkin29-Jun-NZ4387Hawthorn DeneJ L Durkin084639quarryYoung1980NZ440458Hawthorn HiveRichardson M E14/08/80NZ442452Beacon HillRichardson M E14/08/80NZ442452Beacon HillM E19/06/90NZ4444Colliery CoastYoung19/06/90NZ4445Hive PointMitchell D17/08/11NZ475382Cross GillA McLay2009NZ4935EmbankmentAllen	20/06/96	NZ4347		GGG
NZ42949Hawthorn DeneJ L Durkin22/06/1145444Hawthorn DeneJ L Durkin29-Jun- 08NZ4387Hawthorn A & GYoung1980NZ440458Hawthorn HiveRichardson M E1980NZ440458Hawthorn HiveRichardson M E14/08/80NZ442452Beacon HillG and A21/07/95NZ4444Colliery CoastYoung19/06/90NZ4445Hive PointMitchell D17/08/11NZ475382Cross GillA McLay2009NZ4935EmbankmentAllen		NZ436379	Hesleden	Dines, T.
29-Jun- 08NZ4387 4639Hawthorn quarryA & G Young1980NZ440458Hawthorn HiveRichardson M E1980NZ440458Hawthorn HiveRichardson M E14/08/80NZ442452Beacon HillRichardson M E14/08/80NZ442452Beacon HillG and A Young21/07/95NZ4444Colliery CoastYoung19/06/90NZ4445Hive PointMitchell D17/08/11NZ475382Cross GillA McLay2009NZ4935EmbankmentAllen		NZ42949		-
084639quarryYoung1980NZ440458Hawthorn HiveRichardson M E14/08/80NZ442452Beacon HillRichardson M E14/08/80NZ442452Beacon HillG and A21/07/95NZ4444Colliery CoastYoung19/06/90NZ445Hive PointMitchell D17/08/11NZ475382Cross GillA McLay2009NZ4935EmbankmentAllen	22/06/11	45444	Hawthorn Dene	J L Durkin
1980NZ440458Hawthorn HiveRichardson M E14/08/80NZ442452Beacon HillRichardson M E14/08/80NZ442452Beacon HillRichardson M E14/08/80NZ442452Beacon HillG and A Young21/07/95NZ4444Colliery CoastYoung19/06/90NZ4445Hive PointMitchell D17/08/11NZ475382Cross GillA McLayHart Warren RailwayMartin AllenMartin	29-Jun-	NZ4387	Hawthorn	A & G
1980NZ440458Hawthorn HiveM E14/08/80NZ442452Beacon HillRichardson M E14/08/80NZ442452Beacon HillM E21/07/95NZ4444Colliery CoastYoung19/06/90NZ4445Hive PointMitchell D17/08/11NZ475382Cross GillA McLay17/08/11NZ475382Martin RailwayMartin2009NZ4935EmbankmentAllen	08	4639	quarry	Young
14/08/80NZ442452Beacon HillRichardson M E14/08/80NZ442452Beacon HillM EEasingtonG and A21/07/95NZ4444Colliery CoastYoung19/06/90NZ4445Hive PointMitchell D17/08/11NZ475382Cross GillA McLayHart Warren RailwayMartin2009NZ4935EmbankmentAllen				
14/08/80NZ442452Beacon HillM E14/08/80NZ442452Beacon HillM E21/07/95NZ4444Colliery CoastYoung19/06/90NZ4445Hive PointMitchell D17/08/11NZ475382Cross GillA McLay17/08/11NZ475382Hart Warren RailwayMartin2009NZ4935EmbankmentAllen	1980	NZ440458	Hawthorn Hive	=
21/07/95NZ4444Colliery CoastYoung19/06/90NZ445Hive PointMitchell D17/08/11NZ475382Cross GillA McLayHart Warren RailwayMartin2009NZ4935EmbankmentAllen	14/08/80	NZ442452	Beacon Hill	
19/06/90NZ4445Hive PointMitchell D17/08/11NZ475382Cross GillA McLayHart Warren RailwayMartin2009NZ4935EmbankmentAllen			Easington	G and A
17/08/11NZ475382Cross GillA McLayHart Warren RailwayMartin Allen2009NZ4935EmbankmentAllen	21/07/95	NZ4444	Colliery Coast	Young
Hart Warren Railway Martin 2009 NZ4935 Embankment Allen	19/06/90	NZ4445	Hive Point	Mitchell D
2009NZ4935RailwayMartinAllen	17/08/11	NZ475382	Cross Gill	A McLay
2009 NZ4935 Embankment Allen			Hart Warren	
			Railway	Martin
Alison	2009	NZ4935	Embankment	Allen
				Alison
20/11/08 NZ300329 The Carrs Hiles	20/11/08	NZ300329	The Carrs	Hiles
Alex				Alex
26/07/07 NZ329418 Sherburn Quarry Staddon	26/07/07	NZ329418	Sherburn Quarry	Staddon



Hypericum montanum

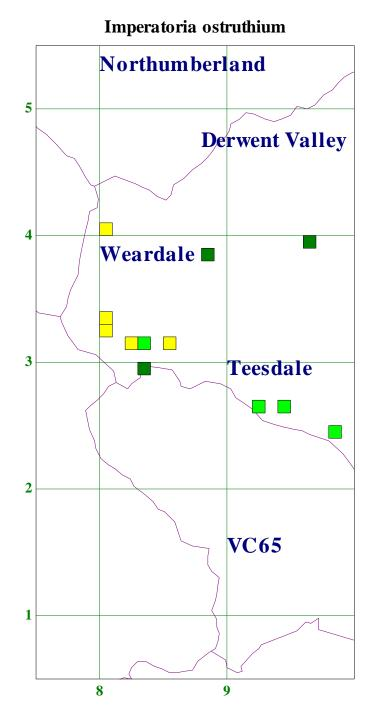


Imperatoria ostruthium Masterwort

National Status	Near Threatened
County Status	Occasional

Well known at a number of Teesdale sites, and more sparsely in Weardale.

03/05/11	NY968397	East Bewdley	A McLay
Jun 1990	NY949262	Middleton in Teesdale	Hodgson, D.
21/06/99	NY832313	Peghorn Lodge	Jones, V
May 2007	NY83Z	St John's Chapel riverside	John Durkin
Oct 1993	NY982244	Toby Hill Farm	Porter, M.S.
1993	NY929262	Upper Teesdale	GGG
21/06/05	NY838298	Widdybank Farm	Wild Flower Society



Iberis amara

Wild Candytuft

National StatusVulnerableCounty StatusHortal

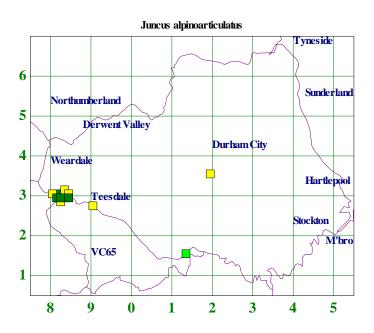
As a casual on river banks, quarries, railways. Most records are probably *Iberis umbellata*.

Juncus alpinoarticulatus Alpine Rush

National Status	Scarce
County Status	Rare

Basic flushes in Upper Teesdale, mainly at Widdybank, but also downstream to NZ11.

Conservation- Most of the sites are in the Upper Teesdale Nature Reserve.



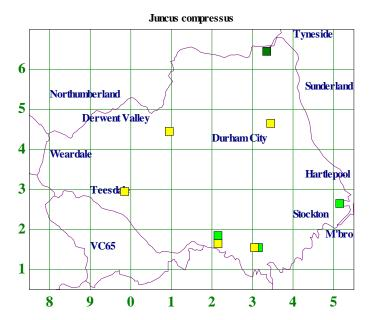
21/08/11	NY816294	Widdybank	M Wilcox
	NY816295		
			Natural
2009	NY849296	Cetry Bank	England
21-May-		Slapestone	A & G
08	NY81483041	Sike	Young
06/08/97	NZ137155	Stony Bank	Sykes, M.
		Widdybank	Wood, D&
01-Jul-06	NY8229	Fell	Woods, M
		Widdybank	Jeremy
2008	NY837299	Pasture	Roberts
		Widdybank	Graham,
01-Jul-84	NY839299	Pasture	Rev G G.
15/09/81	NY842301	Widdybank	Graham,
	NY846302	Pasture	Rev G G.

Juncus x alpiniformis

1931	NY82J		Druce, Mr G.C.
Oct 2012	NY832359	Cutthroat Moss	Valerie Hack

Juncus compressus Round-fruited Rush

National Status County Status None Scarce, declining.



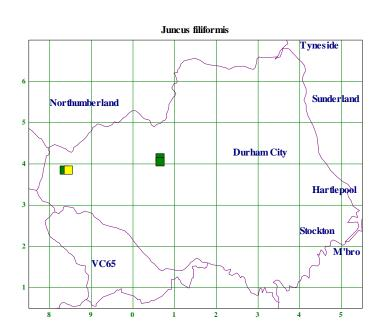
		Church Bank	
15/07/10	NZ338649	Meadow	Paul Losse
04/11/80	NZ304152	Darlington	Burnip, M.
10-Jul-95	NZ210180	Denton	Wharton T.S.
		Stockton and	
		Darlington	
		Railway Track,	
1995	NZ310152	Western Marsh	David Green
1997	NZ517263	Tioxide	Physalia Ltd.
1997	NZ517263	Tioxide	Physalia Ltd.

Juncus filiformis

Thread Rush

National Status Scarce County Status Scarce

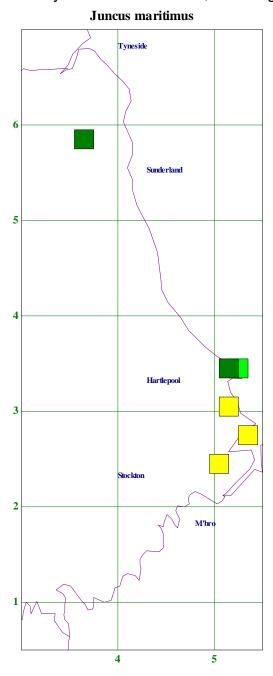
Shores of upland reservoirs, gradually spreading.



		Burnhope	
2011	NY832386	Reservoir	Andy McLay
		Burnhope	
1988	NY835388	Reservoir	Moira Owen
		Tunstall	
		Reservoir	
25/06/05	NZ0640	LWS 3.18	A & G Young
		Tunstall	
		Reservoir	
2009	NZ068419	LWS 3.18	Keith Regan

Juncus maritimus Sea Rush

National Status County Status None Scarce, declining.

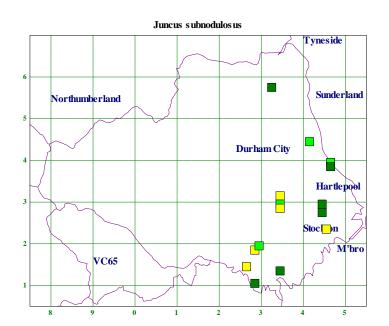


1993	NZ502246	Cowpen Marsh	Unknown
		Hartlepool	
24/02/94	NZ520340	Docks	Lowe, C.J.
01/08/2001	NZ5141	Hartlepool	Russell
	3416	Slake	McAndrew
		Hartlepool	
2009	NZ5134	Slake	lan Bond
		Timber Beach	
30/09/01	NZ368582	saltmarsh	J L Durkin

Juncus subnodulosus Blunt-flowered Rush

National Status	None
County Status	Scarce, declining.

	NZ3275		Martin
23/07/13	5706	Barmston Pond	Hammond
19/08/00	NZ43U	Blackhall Rocks	NNU
29-Jul-90	NZ4639	Blue House Gill	D Mitchell
29-Jui-90	NZ4639		
A	NIZ2 45 200	Hardwick Hall	Valerie
Aug-91	NZ345290	CWS 7.8	Standen
44/05/04	NI72 4 6 2 0 0	Hardwick Hall	
14/05/81	NZ346289	Serpentine Lake	GGG
1991	NZ415447	Hawthorn	V Standen
01/08/09	NZ281108	Hell Kettles SSSI	F Sarker
1984			English
	NZ281109	Hell Kettles SSSI	Nature
2010	NZ44298	Gunnersvale	Wildflower
	29428	Marsh	Ark
	NZ44244		
	29412		
	NZ44275		
	29415		
	NZ44290		
	29396		
	NZ44298		
	29385		
	NZ44298		
	29428		
	NZ44231		
	29433		
	NZ44244		
	29412		
2010	NZ44457	North Burn	Wildflower
	27792	Marsh	Ark
	NZ44448		
	27785		
	NZ44448		
	27785		
	NZ44472		
	27754		
	NZ4443		
	827812		
	NZ44443		
	27807		
	NZ44472		
	27754		
	NZ44439		
	27824		
		Redcar Field	
21-Jul-98	NZ292198	Nature Reserve	DTNFC
		The Whinnies	David
2000	NZ349134	LNR	Green



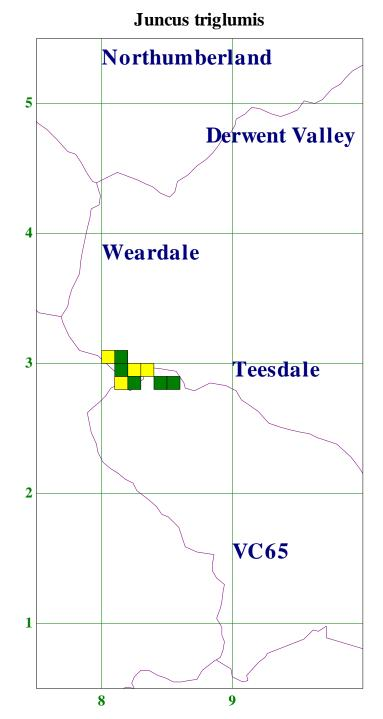
Juncus triglumis Three-flowered Rush

National Status	A "Scottish" species
County Status	Scarce

This species is included in the Rare Plant Register because, while it is not scarce nationally, Durham has most of the English population.

Very rare and sparse in shallow stony sikes at Widdybank and Cronkley Fells.

NY8528	Cronkley Fell	Wild Flower
1110520	ci olinicy i cli	Society
NV821	Cronkley Fell	John & Clare
111025	cronkie y r en	O'Reilly
NV9/9792	Cronkley Fell	Jones, Vincent
111040205	-	Jones, vincent
NV9165		J L Durkin
	Neu Sike	
	Slanostono Siko	LL Durkin
	•	C Metherell
	cow Green	Civietiteren
	Widdybank Fall	M Bradshaw
	widdyballk Fell	& Alison
		a Alison Jones
		Jones
NY813296		
NY813304		
NY814293		
NY814294		
NY814295		
NY814296		
NY814304		
NY815292		
NY815293		
NY815296	1	
NY819288		
NY819291		
	NY814293 NY814295 NY814295 NY814296 NY814304 NY815292 NY815293 NY815296 NY819288	NY82JCronkley FellNY848283Cronkley FellExclosureExclosureNY8165Red Sike2945Slapestone SikeNY815304Slapestone SikeNY8164Cow Green2948Widdybank FellNY810303Widdybank FellNY811304NY813294NY813294NY813295NY813295NY813296NY814293NY814293NY814294NY814295NY815292NY815293NY815293NY815296NY819288Slapestone Sike



Juniperus communis

Juniper

National Status	UKBAP
County Status	Durham BAP

The following text follows the Durham BAP.

The majority of junipers in Durham are in the North Pennines Natural Area, on unimproved pasture or moorland in isolated stands. The total area of these habitats is approximately 115ha, split between 26 sites. Around 100ha of this is in the Upper Teesdale NNR (counted as one site).

A notable exception to this distribution are surviving lowland native sites on the Durham Coast at Chourdon Bay and Blackhall Rocks.

Surveys in 1973 and 1994 highlighted the local decline in juniper. Twelve sites and 36% of bushes were lost in this period. Juniper stands are dominated by old bushes (over 100 years) and natural regeneration is rare.

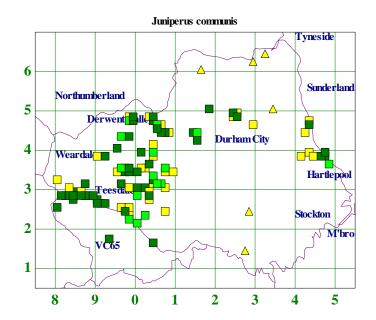
Current or recent activity

Comprehensive surveys of juniper colonies in North-east England were undertaken by English Nature in 1973 and 1994.

Outside Upper Teesdale NNR, planting schemes to extend existing stands, re-instate extinct sites and to create new ones have been undertaken by English Nature, Durham County Council, Northumbrian Water, Durham Wildlife Trust, Game Conservancy, Woodland Trust and others. The Woodland Trust's Castle Hill Wood is a particularly successful site.

Seed from an old stand at Hishopeburn was collected from 2004 onwards and has being propagated by Trees Please Nursery near Corbridge.

Lowland sites where Juniper has been planted as an ornamental are not listed, but appear on the map as yellow triangles.



Native or re-introduced lowland sites

		Brasside	
		Ponds, damp	Graham,
18/05/81	NZ292461	heath N of.	Rev G G.
26/07/05	NZ344504	Houghton Cut	J L Durkin
29/08/10	NZ245493	Daisy Hill	J L Durkin
02/03/10	NZ2548	Waldridge Fell	J L Durkin
		Blackhall	A & G
28/05/03	NZ472386	Rocks	Young
	NZ4748	Blackhall	D Mitchell
06/07/07	3839	Rocks	et al
	NZ4387		
07/07/12	4694	Chourdon Bay	J L Durkin
		Crimdon	
24/06/95	NZ4836	Denemouth	Mitchell D
31/07/09	NZ475385	Cross Gill	Chris Pope



Bonsai juniper at High Force

Upland Sites, including *introductions in italics.*

nancs.		I	
02/00/01	N7000214	Aubana Chiald	Graham,
02/09/81	NZ060314	Ayhope Shield Ayhope Shield	Rev G G. Valerie
Mar-91	NZ051317	LWS 3.9	Standen
29/05/03	NY891284	B6277, W of	K Bowie,
25/05/05	111051204	Ettersgill	K Cunning-
		junction, N	ham,
		verge	F Daly.
2012	NZ033361	Bollihope	J L Durkin
2001	NY973347	Bollihope	J L Durkin
2001	NY974347	Bollihope	J L Durkin
	-	•	National
			Juniper
22/10/04	NY975348	Bollihope	Survey
		Bollihope Bog	Valerie
Jan-91	NY977357	LWS 3.24	Standen
29-Nov-		Bollihope	
07	NY982350	Common	J L Durkin
04/00/44	N/7070444	Longburn Ford	LL Durkin
01/09/11	NZ070444	<i>Field (LWS1.51)</i> Burnhope Burn	J L Durkin
Jun-95	NY980475	LWS 3.39	Stobbs, J.
Juli-95	NT 980475	Castle Hill	510005, J.
2012	NZ078490	Wood	J L Durkin
2012	112070490	Cliff Sike LWS	5 2 Durkii
Jun-95	NZ069317	6.42	Stobbs, J.
06/04/11	NZ042487	Coal Gate	J L Durkin
1989	NZ145448	Cornsay	Dunn, T.C.
29/09/11	NY835290	Cronkley,south	J L Durkin
	NY835291	bank of Tees	
	NY835292		
	NY835293		
	NY834289		
	NY834288		
	NY834287	1	
	NY8428		
01/09/07	NY8429	Cronkley Scar	J L Durkin
1980	NY982237	Eggleston	GGG
10/09/13	NY816284	Falcon Clints	J L Durkin
19/08/11	NY819282	Falcon Clints	J L Durkin
13,00/11			
	NY818283		
	NY817284		
	NY820281		
	NY821281		
	NY822281		
	NY823281		
	NY824281		
	NY825281		
09/09/13	NY846296	Brock Holm	J L Durkin

		island in Tees	
19/08/11	NY828282	"Juniper	J L Durkin
	NY829282	Island" in Tees	
21/06/11	NY999483	Feldon Burn	A McLay
21/05/07	NY987475	Feldon Burn	J L Durkin
	NY997470		
	NY997471		
05/11/02	NY8731	Fendrith Hill	Schober M
,		Great	
		Egglestone	
10/11/13	NY963310	Beck	J L Durkin
		Greencroft &	
((Langley Moor	
08/08/06 01/08/07	NZ186501	SSSI	J L Durkin
01/08/07	NZ020309	Hamsterley Forest	J L Durkin
	NZ021309	Torest	
	NZ023308	Hemeterle	CC
14/05/02	NZ037275	Hamsterley Forest	G Simpson
14/05/02	112037275	Hedleyhope	
10/07/07	NZ1542	Dene, DWT	J L Durkin
		High Crag,	J L Durkin
Aug-08	NY8628	Cronkley	
Aug-07	NY880283	High Force,	J L Durkin
	NY8810	south side of	
	2840	river	
	NY8800		
09/07/04	2836 NY873285	Teesdale	National
05/07/04	111075205	reesuare	Juniper
			Survey
		Hisehope Burn	-
06/05/11	NZ0447	SSSI	A McLay
		Hole Beck	
Nev 01		Quarry LWS 6.21	Valerie
Nov-91 01/09/07	NY985220 NY9020	6.21 Holwick Scars	Standen J L Durkin
01/05/07	2693	TIOIWICK JCals	
	NY9058	•	
	2671		
	NY9027		
	2692	-	
16/07/05	NIV021170	Hunder Beck	Brown Vit
16/07/05	NY931178	Juniper SSSI	Brown, Kit Juniper
22/10/04	NZ038363	Harehope Quarry	Survey
Jul-06	NY8828	Keedholm Scar	J L Durkin
		Knitsley Fell	Graham
1980	NZ098346	Quarry	G.G.
08/08/06	NZ1850	Langley Moor	J L Durkin
			Juniper
22/10/04	NZ003343	Howden Burn	Survey
		Middles West	Stobbs, Ms
Jun-95	NZ058464	LWS 1.41	J.

		North Grains	
03/07/11	NZ0432	Beck	A McLay
		Orchard Brae,	J L Durkin
		Barnard Castle,	
06/02/08	NZ0416	Woodland Trust	
		Pallet Crag LWS	Valerie
1994	NZ026232	6.23	Standen
10/02/93	NZ158445	Ragpath, east of.	Lawson, G
	NY8850	R Tees banks,	J L Durkin
Aug-07	2857	High Force	
		River Tees	
		banks, High	
Jul-06	NY871281	Force Quarry	J L Durkin
02/02/02		R Tees bank	A & G
03/02/06	NY974247	near Sun Bank	Young
20/00/02	NY9070	Winch Bridge	John
24/10/13	2765	Crags (W limit)	Durkin
24/40/42	NY9081	Winch Bridge	John Durkin
24/10/13	2748	Crags (E limit)	Durkin
1990	NZ004218	Great Wood,	AG Barber
		Teesdale	& RJ Cooke
	NIZ0Z0252	Rushy Lea LWS	Chabba I
Jun-95	NZ070353	3.41	Stobbs, J.
14/05/10	NZ010396	Saugh Sykes	A McLay
01/08/07	NZ016308	Sharnberry Gill	J L Durkin
	NZ017308		
	NZ018308		
	NZ019308		
10/08/07	NY920388	Heights Quarry	J L Durkin
		Thornhope	
		Beck Wood	Valerie
Sep-90	NZ045390	LWS 3.14	Standen
25/06/05	NZ0545	Waskerley	B Astley
Aug	NZ063446	, Waskerley	J L Durkin
2011	NZ063447	, Way, Burnhills	
	NZ064445	Junction	
	NZ064444	Most Whiteley	A & G
21/07/02	NIV002421	West Whiteley Burn	
31/07/02	NY983431	DUIN	Young

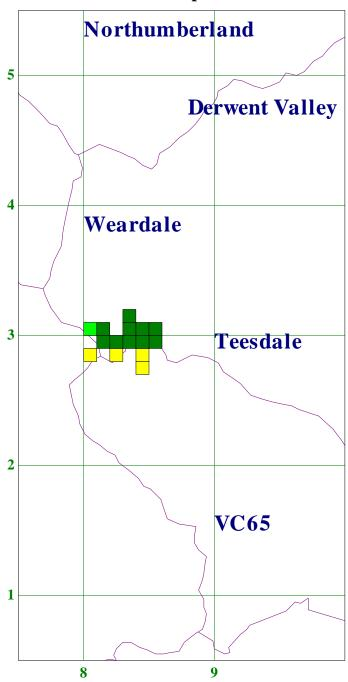
Kobresia simpliciuscula False Sedge

National Status	Nationally Rare
County Status	Scarce

Locally abundant in sugar limestone turf and montane, base-rich sedge marsh. There were occasional "wash-down" colonies further down the Tees. These have declined in recent years.

Conservation- Most of the sites are in the Upper Teesdale Nature Reserve.

01/07/06	NY814290	Widdybank Fell	Wood, D&
01,07,00	NY8130	, that you have a set of the set	Woods, M
	NY8229	-	110003, 111
03/07/09	NY8331	Widdybank Fell	Schober, M
<u> </u>		Red Sike	Schober, IVI
19/08/11	NY816295		
1985	NY817293	Red Sike	Wilson, P.J.
		Widdybank	Jeremy
2008	NY837299	Pasture	Roberts
1993	NY839299	Widdybank	GGG
		Widdybank	Jeremy
2008	NY835303	Pasture	Roberts
1986	NY844298	Widdybank	Wilson, P.J.
		Widdybank	Jeremy
2008	NY847304	Pasture	Roberts
15/09/81	NY842301	Widdybank	Graham,
	NY846302	Pasture	Rev G G.
2009	NY847297	Cetry Bank	Natural
	NY848296		England
		Allotment SW	John
07/08/09	NY848301	of Sayer Hill	O'Reilly
2009	NY850296	Whey Sike	Natural
	NY850297		England
	NY851297		
	NY852298	1	
			Wood, D&
30/06/06	NY8530	Langdon Beck	Woods, M
1986	NY8428	Cronkley Fell	Bray, E.



Kobresia simpliciuscula

Lamium confertum **Northern Dead Nettle**

National Status None County Status Rare

There are no recent records.

Linnaea borealis

Twinflower

National Status County Status

Scarce **Possibly Extinct**

The Weardale record for this plant may be native or introduced. It has not been recorded for some years now. Unsuccessful search in 2011.

NZ340599	1979	Sunderland Airfield	Burnip, M.
NZ3258	08 Jun	Sunderland Airport	Burnip, M.
	1978		
NZ301581	1977	Concord Village	Gibbons, E.M.

08/07/79	NY883440	Frazer's Quarry	M Burnip

Limonium humile Lax-flowered Sea-lavender

National Status	Scarce
County Status	Extinct

Doubtful records, at Greatham Creek by JWHH.

There are no recent records.

Limosella aquatica

Mudwort

National Status Scarce County Status **Probably Extinct**

"Marshy ground surrounding a spring close to the village of Morden, with Bidens tripartita" 1868 Rev. A. M. Norman in Baker and Tate.

There are no recent records.

Linum perenne anglicum Perennial Flax

National Status	Scarce
County Status	Rare

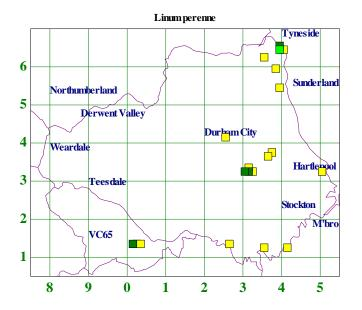
County Durham has a significant proportion of the national distribution of this species.

Mainly on the magnesian limestone, with one site on the Permian limestone. There are two main sites, at Thrislington NNR and at Harton Downhill SSSI, both of which were well known to local people for many years before they came to the attention of serious botanists. The Thrislington/Rough Furze population has a proportion of white flowering plants.

The Durham populations are on the northern limit for this attractive flower.



			Durham
		Beacon Hill	Wildlife
1997	NZ3964	Quarry	Services
		Harton	Julia
23/06/10	NZ389655	Downhill SSSI	Quinonez
		Harton	John Liam
12/07/05	NZ390655	Downhill SSSI	Durkin
		Huwlands	John Liam
17/06/03	NZ018137	Quarry, Bowes	Durkin
1986	NZ0213	Kilmond Scar	English
	NZ0313	SSSI	Nature
12/07/10	NZ39176570	The Leas	Clare O'Reilly
	to		
	NZ39036579		
Sep-99	NZ391659	Man Haven	Owen, M.J.
		Rough Furze	
		Quarry LWS	John Liam
11/08/09	NZ318324	7.27	Durkin
14/06/06	NZ310326	Thrislington	G Young
		NNR	
		Thrislington	DWT Hedges
13/06/98	NZ315326	NNR	Survey
		Thrislington	
1999	NZ319326	NNR	Boyce, Mr R.
		Thrislington	
28/06/80	NZ319329	NNR	GGG
	NZ3189	Thrislington	
10/06/07	3284	comprtment 5	A & G Young
		Thrislington	
11/07/10	NZ3032	NNR	Judith Dyke
1980	NZ3737	Wingate	NCC



Lithospermum arvense Field Gromwell

National Status Endangered County Status Rare

A single record from Hart Warren

13 Jun 1998 NZ491364 Hart Warren Dines, Dr T.

Luronium natans Floating Water-Plantain

National Status Scarce County Status Extinct

There is a record from "a swamp near Birtley", in 1930, by Professor J W H Harrison. "known between the wars, but the area now built over".

Possibly a doubtful record.

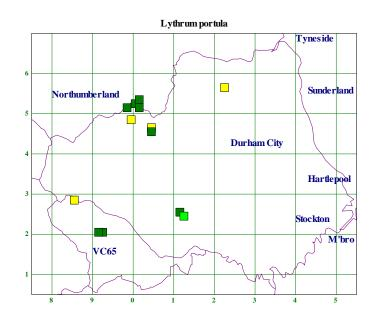
Lythrum portula

Water-purslane

National Status None County Status Scarce

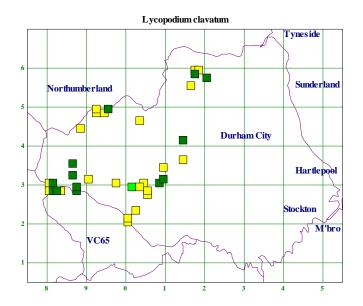
Frequent to dominant on the shores of the Derwent Reservoir. Spreading.

		Carrick's	
20-Jun-08	NY985515	Haugh	Andy Mclay
30-Aug-99	NZ126248	Cockfield Fell	GGG
30-Aug-99	NZ117254	Cockfield Fell	GGG
05/09/10	NZ117252	Cockfield Fell	A McLay
Aug 2011	NZ00870	Derwent	J L Durkin
	52356 to	Reservoir	
	NZ01255	shore,	
	51842	continuous	
03/10/11	NZ025525	Derwent	Jim Bowyer
		Reservoir	
19/07/09	NZ009521	Pow Hill	A McLay
		Grassholme	
10-Sep-06	NY929216	car park	J & C O'Reilly
		Selset	
11/07/10	NY9120	Reservoir	A McLay
		Smiddy Shaw	
		Reservoir	
12-Sep-07	NZ044459	shore	A & G Young



Lycopodium clavatum Stags-horn Clubmoss

National Status County Status Habs. Dir Annex 5 Scarce





Jul 2006	NY871291	Dufton Moss Quarry	J L Durkin
Jul 2005	NY8228	Falcon Clints	J L Durkin
Jul 2005	NY8128	Falcon Clints	J L Durkin
1986	NZ179595	Gibside	J L Durkin
2010	NZ175588	Gibside	J L Durkin
09/06/09	NZ0931	Hamsterley Forest	Sarker, F
Feb 1992	NZ019298	Hamsterley Forest	Valerie
		CWS 6.25	Standen
2002	NY83R	Harthope Head	Hedley, S.
Jun 2011	NY86300	Harthope Head	Mel Lloyd
	35287	Quarry	
14/08/11	NZ14873	Hedleyhope Fell	John Liam
	41318	CWS 1.22	Durkin
11/07/80	NZ098344	Knitsley Fell Quarry	GGG

04/06/03	NY955497	Low Garden House, old quarry road	A & G Young
12/07/08	NZ206574	Marley Hill,	John Liam
	NZ207574	former colliery.	Durkin
1986	NZ181598	Owlet Hill	J L Durkin
Jul 2006	NY871281	River Tees banks,	John Liam
		High Force Quarry	Durkin
04/06/81	NZ144361	Roddymoor SW of	GGG
1984	NZ0021	Shipley & Great	English
		Woods SSSI	Nature
			(from NNU)
2011	NY8130	Slapestone Sike	M Bradshaw



Maianthemum bifolium May Lily

National Status	Vulnerable
County Status	Rare

In upland ancient semi-natural woodland planted with conifers.

County Durham has a significant proportion, more than 25%, of the national distribution of this species.

Gordon Graham describes May Lily as being introduced to Durham, saying "possibly introduced with conifers", but the Red Data Book describes this site as native.

There is one long-established site, and a number of other reported sites close by, most of which may be incorrect grid references or may have been short-lived colonies or introductions from the main site.

First found by Rev. J C Dunn, then by D Oliver. The May Lily site was initially kept secret.

In 1986 John Durkin found a small colony on the south side of the Beldon Burn, two kilometres upstream of the main site. This colony, probably planted, subsequently died out.

Conservation The single site is a Durham County Local Wildlife Site, but this is inadequate status for such an important species.

11/06/03 NY950493 Hunstanworth A & G Young

Marrubium vulgare

White Horehound

National Status Scarce County Status Extinct

No recent records.

Meconopsis cambrica Welsh Poppy

National Status	Scarce
County Status	Frequent hortal

A frequent garden escape, especially around villages in the Dales and along the Wear between Stanhope and the A68.

Melampyrum sylvaticum Small Cow Wheat

National Status	Endangered
County Status	Extinct

Formerly rare in riverside woodland in Teesdale.

Long extinct on the Durham side at Winch Bridge, and apparently now gone from the Yorkshire side. It's hard to tell if it was formerly more widespread in Teesdale or if some of the records were mistakes for *Melampyrum pratense,* though at least some of these are backed up by herbarium specimens.

There is a Heslop Harrison record for Hisehope Burn, in the Derwent valley.

The most recent record was at Winch Bridge, VC65, 1976 seen by Gordon Graham and determined by D J Tennant.

		Winch Bridge, south	Tennant, D J
1976	NY9027	side	and GGG
1945	NZ0447	Hisehope Burn SSSI	JWHH

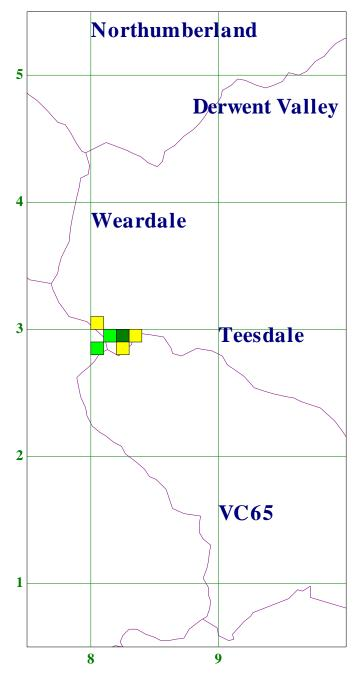
Minuartia stricta Teesdale Sandwort

National Status	Vulnerable
County Status	Rare

County Durham has a significant proportion of the national distribution of this species.

In open gravely flushes and eroding margins in two small areas on the sugar limestone at Widdybank Fell.

Conservation- Both of the sites are in the Upper Teesdale Nature Reserve.



Minuartia	a stricta
1 IIIIuai uc	isuica

1985	NY821291	Fold Sike	Wilson P J
1994	NY817293	Red Sike	Findlay, I.
1985	NY819292	Red Sike	Wilson P J
1985	NY817294	Widdybank Fell	Wilson P J
			Wood, D&
01/07/06	NY826291	Widdybank Fell	Woods, M

Minuartia verna Sprir

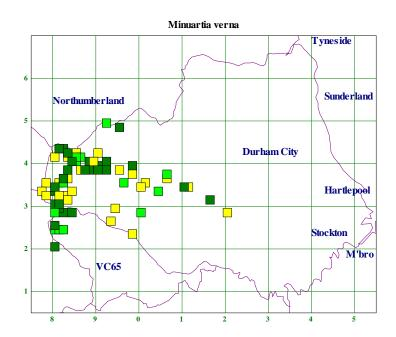
Spring Sandwort

National StatusNear ThreatenedCounty StatusScarce

On lead mining spoil heaps and associated river banks and road verges in upper Weardale and Teesdale. Less frequent in the upper Derwent Valley.

County Durham has a significant proportion of the national distribution of this species.

Conservation- Some of the sites are in the Upper Teesdale National Nature Reserve.



Minuartia verna

Minuartia	a verna		
10/08/07	NY932400	Hanging Wells	J L Durkin
10/08/07	NY935404	Hanging Wells	J L Durkin
10/08/07	NY933394	Hanging Wells	J L Durkin
		Beldon Burn	Valerie
Oct-90	NY9249	LWS 3.29	Standen
29/06/11	NY8338	Burnhope Moor	A McLay
03/06/99	NY857408	Burtreeford	J L Durkin
03/06/99	NY8541	Burtreeford	J L Durkin
04-Jul-97	NY8235	Coldberry End	McCutcheon D.E.
		Coluberry Ellu	D.E. A&G
21-May-	NY8153	6 6	
08	3037	Cow Green	Young
21-May-	NY8171	Cow Green	A & G
08	2968	Exclosure	Young
22/06/05	NY810309	Cow Green	iSpot
			Mark
21/07/10	NY8130	Cow Green	Woods
			J & C
02-Jul-06	NY8328	Cronkley Fell	O'Reilly
18/06/06	NY8428	Cronkley Fell	CNFC
			Wild
22-Jun-		Cronkley Fell	Flower
05	NY842283	exclosure	Society
21/06/80	NY983236	Eggleston	GGG
01/08/00	NY8236	Great Stony Hill	Schober M
01/00/00	10250	Greenfoot	Schober W
		Quarry LWS	Stobbs, J.
2002	NIV002201	•	
2002	NY983391	3.54	et al.
			MacCustals a su
		Hunstanworth	McCutcheon
1982	NY957483	Hunstanworth	D.E.
1982 21/08/10	NY823434	Killhope	D.E. A McLay
1982		Killhope Killhope	D.E. A McLay J L Durkin
1982 21/08/10 24/05/09	NY823434 NY8143	Killhope Killhope Killhope Wheel	D.E. A McLay J L Durkin Buchanan,
1982 21/08/10	NY823434	Killhope Killhope Killhope Wheel LWS 3.6	D.E. A McLay J L Durkin
1982 21/08/10 24/05/09 1991	NY823434 NY8143 NY826430	Killhope Killhope Killhope Wheel LWS 3.6 Lady's Rake	D.E. A McLay J L Durkin Buchanan, P T
1982 21/08/10 24/05/09 1991 18/08/09	NY823434 NY8143 NY826430 NY806341	Killhope Killhope Wheel LWS 3.6 Lady's Rake Mine	D.E. A McLay J L Durkin Buchanan, P T J O'Reilly
1982 21/08/10 24/05/09 1991	NY823434 NY8143 NY826430	KillhopeKillhopeKillhope WheelLWS 3.6Lady's RakeMineLangdon Beck	D.E. A McLay J L Durkin Buchanan, P T J O'Reilly Burnip, M.
1982 21/08/10 24/05/09 1991 18/08/09 20/09/75	NY823434 NY8143 NY826430 NY806341	Killhope Killhope Wheel LWS 3.6 Lady's Rake Mine	D.E. A McLay J L Durkin Buchanan, P T J O'Reilly
1982 21/08/10 24/05/09 1991 18/08/09	NY823434 NY8143 NY826430 NY806341	KillhopeKillhopeKillhope WheelLWS 3.6Lady's RakeMineLangdon Beck	D.E. A McLay J L Durkin Buchanan, P T J O'Reilly Burnip, M.
1982 21/08/10 24/05/09 1991 18/08/09 20/09/75	NY823434 NY8143 NY826430 NY806341 NY847335	KillhopeKillhopeKillhope WheelLWS 3.6Lady's RakeMineLangdon BeckLow Harperley	D.E. A McLay J L Durkin Buchanan, P T J O'Reilly Burnip, M. John Liam
1982 21/08/10 24/05/09 1991 18/08/09 20/09/75 01-Jul-04	NY823434 NY8143 NY826430 NY806341 NY847335 NZ1134	KillhopeKillhopeKillhope WheelLWS 3.6Lady's RakeMineLangdon BeckLow Harperleyriverside	D.E. A McLay J L Durkin Buchanan, P T J O'Reilly Burnip, M. John Liam Durkin
1982 21/08/10 24/05/09 1991 18/08/09 20/09/75	NY823434 NY8143 NY826430 NY806341 NY847335 NZ1134 NY8024	KillhopeKillhopeKillhope WheelLWS 3.6Lady's RakeMineLangdon BeckLow Harperleyriverside	D.E. A McLay J L Durkin Buchanan, P T J O'Reilly Burnip, M. John Liam Durkin English
1982 21/08/10 24/05/09 1991 18/08/09 20/09/75 01-Jul-04	NY823434 NY8143 NY826430 NY806341 NY847335 NZ1134 NY8024 NY8024 NY8124	KillhopeKillhopeKillhope WheelLWS 3.6Lady's RakeMineLangdon BeckLow HarperleyriversideMickle Fell top	D.E. A McLay J L Durkin Buchanan, P T J O'Reilly Burnip, M. John Liam Durkin English
1982 21/08/10 24/05/09 1991 18/08/09 20/09/75 01-Jul-04 1990	NY823434 NY8143 NY826430 NY806341 NY847335 NZ1134 NY8024 NY8124 NY8124	KillhopeKillhopeKillhope WheelLWS 3.6Lady's RakeMineLangdon BeckLow HarperleyriversideMickle Fell topMiddlehope	D.E. A McLay J L Durkin Buchanan, P T J O'Reilly Burnip, M. John Liam Durkin English Nature
1982 21/08/10 24/05/09 1991 18/08/09 20/09/75	NY823434 NY8143 NY826430 NY806341 NY847335 NZ1134 NY8024 NY8024 NY8124 NY8224	KillhopeKillhopeKillhope WheelLWS 3.6Lady's RakeMineLangdon BeckLow HarperleyriversideMickle Fell top	D.E. A McLay J L Durkin Buchanan, P T J O'Reilly Burnip, M. John Liam Durkin English
1982 21/08/10 24/05/09 1991 18/08/09 20/09/75 01-Jul-04 1990 27-Jul-09	NY823434 NY8143 NY826430 NY806341 NY806341 NY847335 NZ1134 NY8024 NY8024 NY8124 NY8124 NY8224 NY8039 NY8749	KillhopeKillhopeKillhope WheelLWS 3.6Lady's RakeMineLangdon BeckLow HarperleyriversideMickle Fell topMiddlehopeBurn	D.E. A McLay J L Durkin Buchanan, P T J O'Reilly Burnip, M. John Liam Durkin English Nature Andy Mclay
1982 21/08/10 24/05/09 1991 18/08/09 20/09/75 01-Jul-04 1990	NY823434 NY8143 NY826430 NY806341 NY847335 NZ1134 NY8024 NY8024 NY8124 NY8224	KillhopeKillhopeKillhope WheelLWS 3.6Lady's RakeMineLangdon BeckLow HarperleyriversideMickle Fell topMiddlehopeBurnNewhouse	D.E. A McLay J L Durkin Buchanan, P T J O'Reilly Burnip, M. John Liam Durkin English Nature
1982 21/08/10 24/05/09 1991 18/08/09 20/09/75 01-Jul-04 1990 27-Jul-09	NY823434 NY8143 NY826430 NY806341 NY806341 NY847335 NZ1134 NY8024 NY8024 NY8124 NY8124 NY8224 NY8039 NY8749	KillhopeKillhopeKillhope WheelLWS 3.6Lady's RakeMineLangdon BeckLow HarperleyriversideMickle Fell topMiddlehopeBurnNewhouseNewhouse to	D.E. A McLay J L Durkin Buchanan, P T J O'Reilly Burnip, M. John Liam Durkin English Nature Andy Mclay
1982 21/08/10 24/05/09 1991 18/08/09 20/09/75 01-Jul-04 1990	NY823434 NY8143 NY826430 NY806341 NY806341 NY847335 NZ1134 NY8024 NY8024 NY8124 NY8124 NY8224 NY8039 NY8749	KillhopeKillhopeKillhope WheelLWS 3.6Lady's RakeMineLangdon BeckLow HarperleyriversideMickle Fell topMiddlehopeBurnNewhouseNewhouse toMiddlehope	D.E. A McLay J L Durkin Buchanan, P T J O'Reilly Burnip, M. John Liam Durkin English Nature Andy Mclay Jane Young
1982 21/08/10 24/05/09 1991 18/08/09 20/09/75 01-Jul-04 1990 27-Jul-09 09-Jul-05	NY823434 NY8143 NY826430 NY806341 NY847335 NZ1134 NY8024 NY8024 NY8124 NY8224 NY8224 NY9039 NY8749 3899	KillhopeKillhopeKillhope WheelLWS 3.6Lady's RakeMineLangdon BeckLow HarperleyriversideMickle Fell topMiddlehopeBurnNewhouseNewhouse toMiddlehopeRoad Verge	D.E. A McLay J L Durkin Buchanan, P T J O'Reilly Burnip, M. John Liam Durkin English Nature Andy Mclay Jane Young
1982 21/08/10 24/05/09 1991 18/08/09 20/09/75 01-Jul-04 1990	NY823434 NY8143 NY826430 NY806341 NY806341 NY847335 NZ1134 NY8024 NY8024 NY8124 NY8124 NY8224 NY8039 NY8749	KillhopeKillhopeKillhope WheelLWS 3.6Lady's RakeMineLangdon BeckLow HarperleyriversideMickle Fell topMiddlehopeBurnNewhouseNewhouse toMiddlehope	D.E. A McLay J L Durkin Buchanan, P T J O'Reilly Burnip, M. John Liam Durkin English Nature Andy Mclay Jane Young Stobbs, J. et al.
1982 21/08/10 24/05/09 1991 18/08/09 20/09/75 01-Jul-04 1990 27-Jul-09 09-Jul-05	NY823434 NY8143 NY826430 NY806341 NY847335 NZ1134 NY8024 NY8024 NY8124 NY8224 NY8224 NY8749 3899	KillhopeKillhopeKillhope WheelLWS 3.6Lady's RakeMineLangdon BeckLow HarperleyriversideMickle Fell topMiddlehopeBurnNewhouse toMiddlehopeRoad VergeLWS 3.56	D.E. A McLay J L Durkin Buchanan, P T J O'Reilly Burnip, M. John Liam Durkin English Nature Andy Mclay Jane Young Stobbs, J. et al. Natural
1982 21/08/10 24/05/09 1991 30/09/75 01-Jul-04 1990 27-Jul-09 09-Jul-05 09-Jul-05	NY823434 NY8143 NY826430 NY806341 NY847335 NZ1134 NY8024 NY8024 NY8124 NY8224 NY8224 NY9039 NY8749 3899	KillhopeKillhopeKillhope WheelLWS 3.6Lady's RakeMineLangdon BeckLow HarperleyriversideMickle Fell topMiddlehopeBurnNewhouseNewhouse toMiddlehopeRoad VergeLWS 3.56Rough Hill	D.E. A McLay J L Durkin Buchanan, P T J O'Reilly Burnip, M. John Liam Durkin English Nature Andy Mclay Jane Young Stobbs, J. et al. Natural England
1982 21/08/10 24/05/09 1991 18/08/09 20/09/75 01-Jul-04 1990 27-Jul-09 09-Jul-05	NY823434 NY8143 NY826430 NY806341 NY847335 NZ1134 NY8024 NY8024 NY8124 NY8224 NY8224 NY8749 3899	KillhopeKillhopeKillhope WheelLWS 3.6Lady's RakeMineLangdon BeckLow HarperleyriversideMickle Fell topMiddlehopeBurnNewhouse toMiddlehopeRoad VergeLWS 3.56	D.E. A McLay J L Durkin Buchanan, P T J O'Reilly Burnip, M. John Liam Durkin English Nature Andy Mclay Jane Young Stobbs, J. et al. Natural
1982 21/08/10 24/05/09 1991 18/08/09 20/09/75 01-Jul-04 1990 27-Jul-09 09-Jul-05 09-Jul-05 2002	NY823434 NY8143 NY826430 NY806341 NY847335 NZ1134 NY8024 NY8124 NY8224 NY8224 NY8749 3899 NY8749 3899	KillhopeKillhopeKillhope WheelLWS 3.6Lady's RakeMineLangdon BeckLow HarperleyriversideMickle Fell topMiddlehopeBurnNewhouseNewhouse toMiddlehopeRoad VergeLWS 3.56Rough Hill	D.E. A McLay J L Durkin Buchanan, P T J O'Reilly Burnip, M. John Liam Durkin English Nature Andy Mclay Jane Young Stobbs, J. et al. Natural England

			McCutcheon
10/08/96	NY957482	Ramshaw	D.E.

21-May-	NY8166		A & G
08	2943	Red Sike	Young
01/06/96	NY9038	Slit Wood	GGG
04/09/11	NY905391	Slit Wood	J L Durkin
		Ramshaw, old	A & G
18/05/05	NY956483	quarry	Young
		Eggleston	JW
15/06/96	NZ005285	Common	Aitchison
		Witton-le-Wear	
		SSSI meadow	
24-Aug-		alongside rly	John Liam
06	NZ168310	embankment	Durkin
		Wolsingham	
		River Gravels	Valerie
Nov-90	NZ0637	LWS 3.10	Standen

Muscari neglectum

Grape Hyacinth

National Status Vulnerable County Status Hortal

Occasionally well established, usually near houses. Some records may be other *Muscari* taxa.

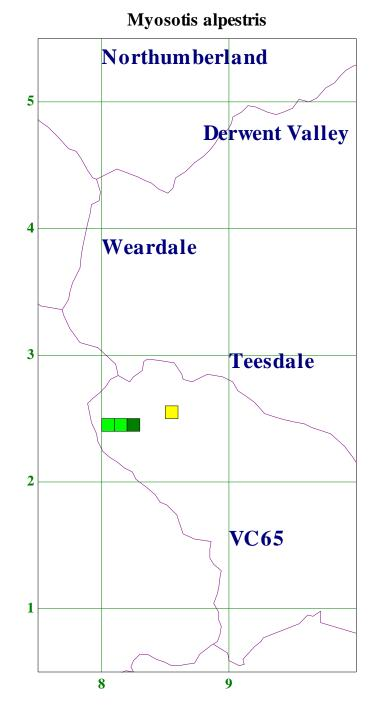
Myosotis alpestris Alpine Forget-me-not

National Status	Near Threatened
County Status	Rare

All of the sites are south of the Tees, on Mickle Fell (vc65) at 700 to 1180 metres.

		Mickle Fell	
1990	NY8024	top	English Nature
			Rod Corner,
July		Mickle Fell	Jeremy Roberts,
2005	NY8224	top	Linda Robinson
1989	NY811246	Mickle Fell	Findlay, I.
1993	NY827244	Mickle Fell	Findlay, I.

Conservation- All of the sites are in the VC65 part of the Upper Teesdale National Nature Reserve.

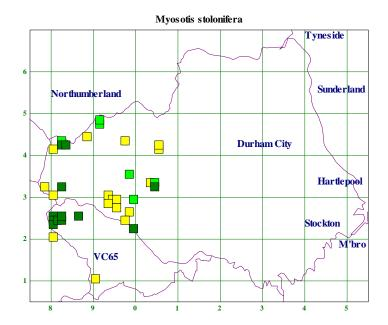


Myosotis stolonifera Pale Forget-me-not

National Status	Scarce
County Status	Scarce

Flushed fellsides in Teesdale, Weardale and the Derwent Valley.

1	1	[
23/06/06	NY801248	Mickle Fell	Robson,
	NY802240		Craig
	NY809237		
	NY809243		
	NY815244		
	NY823244		
	NY823250		
	NY823251		
19/06/06	NY8025	Mickle Fell	Robson, C
		Bleabeck	Robson,
18/06/06	NY8625	Grains	Craig
		Bollihope	
07-Jul-80	NY980352	Common	GGG
			McCutcheon,
09-Jul-97	NY983356	Catterick Moss	D.E.
		Eggleshope	McCutcheon
09-Jul-97	NY993296	Beck	D.E.
		Forest-in-	Natural
2009	NY822325	Teesdale	England
			Burnip, M,
		Hardberry	Horsley, E,
		Farm, near	Jackson, J,
29-Jul-87	NY938280	stream.	Peacock, H.
08-Jul-97	NY823434	Killhope	McCutcheon,
4 4			D.E.
24/05/09	NY8242	Killhope	J L Durkin
24/05/09	NY8342	Killhope	J L Durkin
04-Jul-83	NY822437	Killhope Wheel	Burnip, M.
22/02/04		No oldovi D	McCutcheon,
23/08/91	NY919472	Nookton Burn	D.E.
24/08/91	NY9148	Nookton Fell	GGG
03/07/11	NY044328	North Grain	A McLay
		Beck	
27-Jun-	NY992224	Romaldkirk,	K Bowie, K
02		North of Beer	Cunning-
		Beck, south	ham, F Daly,
		verge	J Durkin.
13/06/81	NY979438	Steward Shield	Burnip, M.

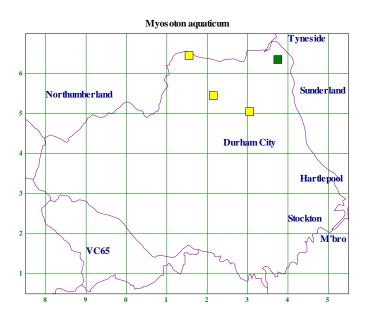


Myosoton aquaticum Water Chickweed

National Status	Not Scarce
County Status	Rare

There is only one current site for this species, which is close to its northern limit here.

3/05/67	NZ157649	Ryton Willows	Graham, Rev
		Gut Pond	G.G.
14/04/77	NZ215549	River Team at	Graham, Rev
		Beamish Hall	G.G.
29/09/05	NZ373633	Temple Park	Andy Mclay
		East	



Myriophyllum verticillatum Whorled Water-Milfoil

National StatusVulnerableCounty StatusRare

Recorded from Ryton Willows. Known from north of the Tyne here for many years.

04/10/12	NZ157649	Ryton Willows	David
		SSSI, Gut Pond	Shimwell

Neotinea ustulata Burnt Orchid

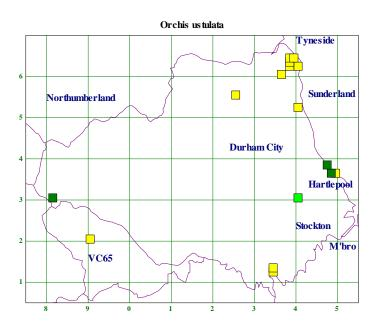
National Status	Endangered
County Status	Rare

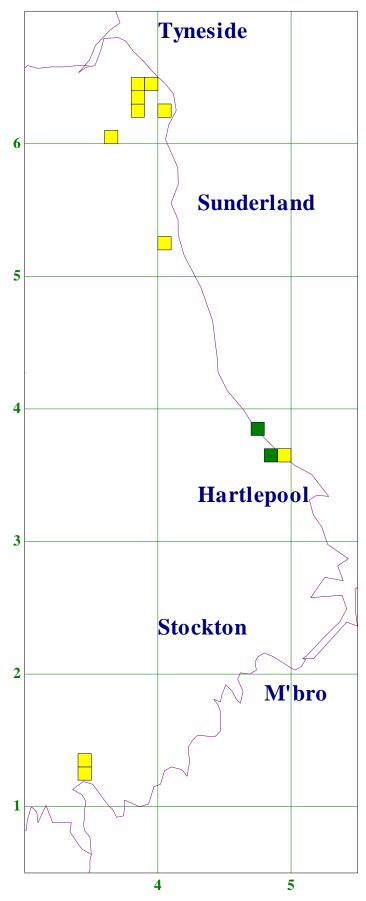
Formerly quite widespread, though always sparse, on the magnesian limestone and now reduced to the southernmost part of its former coastal range.

Hart Warren Golf Course, several locations on the edge of the dunes.

There is also a recent record from Widdybank in Upper Teesdale

		Hart	
31/05/06	NZ489364	Warren	CNFC
		Hart	
		Warren	
		edge of	
07/06/06	NZ489365	golf course	McKay, Dr M
		Hart	
21/06/69	NZ4936	Warren	GGG
02/06/04	NY81513064	Widdybank	C Metherell





Neotinea ustulata

Neottia nidus-avis Bird's Nest Orchid

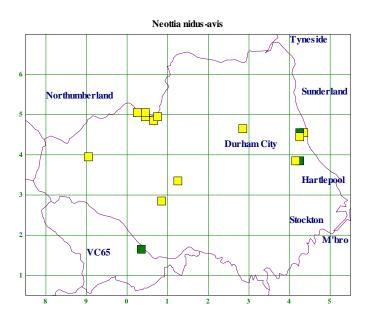
National Status Near Threatened County Status Rare

Rare (<25 flower spikes) and sparse in beech and yew stands in the coastal denes, and in oak woodlands in the Derwent Gorge area. The Deepdale (VC65) site is amongst Water Avens under ash/hazel.

All of the sites have less than ten flowering spikes each year.

Only seen recently at Castle Eden Dene, Hawthorn Dene and Deepdale.

Conservation- Castle Eden Dene is a National Nature Reserve, Hawthorn Dene an SSSI, and Deepdale a LWS.



15 Jun 2011	NZ42886 45422	Hawthorn Dene	Peter Wilkinson
09/06/98	NZ427389	Castle Eden Dene	J L Durkin
1979	NZ418387	Castle Eden Dene	Graham et al
14 Jun 2003	NZ42554	Castle Eden Dene	J L Durkin
	38964		
06 Aug 1974	NZ121330	North Carr Wood	Burnip, M.
11/05/1973	NY906390	Slit Wood	Graham et al
1975	NZ063487	Low Horsleyhope	Graham et al
06/05/1973	NZ04NE	Sneap	Swan, Prof G.A.
Aug 1983	NZ072497	Bog Wood,	Lowe, M.R.
		Healeyfield	
24 Jul 2013	NZ03217	Deepdale Wood	NHS Wed.
	16366		



Nepeta cataria	Cat-mint
National Status	Vulnerable
County Status	Rare

Jun 1973 NZ411558 Hendon Railway Hall, Mr D.

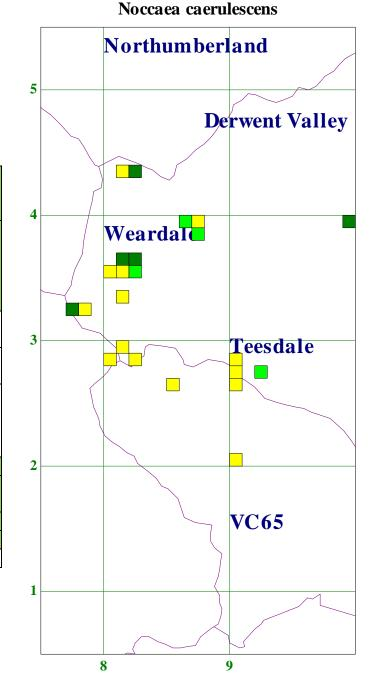
Noccaea caerulescens Alpine Penny Cress

National Status	Scarce
County Status	Scarce

On limestone soils with lead mining spoil in upper Teesdale and upper Weardale.

		Blackdene	
		Mine Railway	Valerie
Jul-91	NY867390	LWS 3.02	Standen
		Bridge End	
		Railway,	
		St. John's	
		Chapel LWS	Valerie
Jul-91	NY879384	3.03	Standen
08-Aug-			McCutcheon
97	NY829359	Coldberry End	D.E.
		Crookburn	Robson,
13/06/06	NY779327	Foot	Craig
09-Jun-	NY8178	Great Stony	Robson,
06	3637	Hill	Craig
	NY8219		
	3639		
21/08/10	NY823434	Killhope	A McLay
		Killhope Wheel	Buchanan,
1991	NY826430	LWS 3.6	РТ
11-Jul-87	NY924274	Newbiggin	Burnip, M.
18/10/97	NY924275	Newbiggin	Sykes, M.
25/05/00	NY9939	Stanhope	Moses, G W

Conservation- Some of the sites are in the Upper Teesdale National Nature Reserve.



Nymphoides peltata

Fringed Water Lily

National Status	Scarce
County Status	Scarce, planted

Sometimes established in large numbers, though rarely persisting for long, for example at James Steel Park, Stargate Pools, Croxdale Hall, Wynyard, Brasside and Van Mildert College.

Oenanthe aquatica Fine-leaved Water Dropwort

National Status None County Status Rare

Only known from the Butterby SSSI, where it is abundant.

21 Jun	NZ277387	Butterby	John Liam Durkin
2011	NZ276386	Oxbow SSSI	
	NZ276387		
	NZ276388		

Oenanthe fistulosa Tubular Water Dropwort

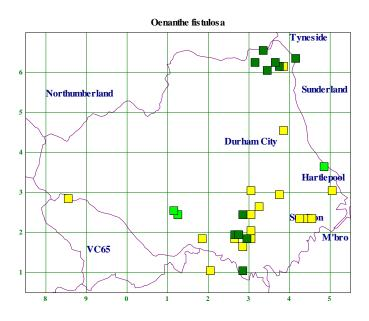
National Status	Vulnerable
County Status	Scarce

In marshy places, banks of ponds and ditches, wet ridge-and-furrow pasture.

There are three centres of distribution, South Tyneside, the Skerne catchment, and Cockfield Fell.

Plants from Boldon Flats LWS were transplanted to newly created wetlands nearby in South Tyneside in the 1990s, and are now well established.

Conservation- Hell Kettles is an SSSI. Part of the Boldon Flats population is within the Boldon Pastures SSSI, the rest in a South Tyneside Council Local Wildlife Site.



47.0		A 1100 AL .	
17-Sep-		Aycliffe Nature	Clare
07	NZ285240	Park	O'Reilly
19-Aug-		Billingham	Appleyard,
81	NZ450232	Bottoms	Miss P.R.
09/09/85	NZ376616	Boldon Flats	GGG
06/09/07	NZ378615	Boldon Flats	J O'Reilly
1995	NZ378614	Boldon Flats	Durkin, J.
		Boldon	English
1987	NZ3861	Pastures SSSI	Nature
2010	NZ26898	Burtree Gate	Wildflower
	19032	Marsh	Ark
2010	NZ27739	Coatham	Wildflower
	19693	Grange Marsh	Ark
2010	NZ27776	Coatham	Wildflower
	19526	Grange Marsh	Ark
30-Aug-	NZ117254	Cockfield Fell	GG and P S
99	NZ126248		Graham
	NZ117254		
1992	NZ4836	Crimdon Dene	Boyce, R.
24/08/10	NZ1818	Headlam	Moses G W
		Hell Kettles	English
1984	NZ281109	SSSI	Nature
		Hell Kettles	Sarker,
01/08/09	NZ281108	SSSI	Falgunee
		Hells Kettles,	Sarker,
01/08/09	NZ280109	Double Kettle	Falgunee
June		Monkton Fell	John Liam
2013	NZ319624	pond	Durkin
		Mount Pleasant	Clare
22/07/10	NZ340608	Marsh	O'Reilly
		Mount Pleasant	Clare
04/09/07	NZ340609	Marsh	O'Reilly
18/08/80	NZ378295	Redcar Carr	GGG
.,,		Straker Street	John Liam
14/06/13	NZ338650	Pond, Jarrow	Durkin
06/09/07	NZ366622	Tilesheds	J O'Reilly
	TISCOULL		Julia
22/06/10	NZ367621	Tilesheds	Quinonez
22,00,10	112307021	Whitburn	Quinonez
06/09/07	NZ418633	Point	J O'Reilly
12/07/10	NZ418633	Whitburn	John
12/07/10	112412033	Point	O'Reilly
		Folin	Ortenny

Oenanthe lachenalii Parsley Water Dropwort

National Status None County Status Rare

The Monkton record is probably O. fistulosa.

18 Sep 1974	NZ432430	Horden Dene	Burns, Mrs M.
30 Jul 2000	NZ5228	Seaton Sands	DTNFC
29 Jul 2010	NZ3162	Monkton	Julia Quinonez
		Pond	

Ornithopus perpusillus

Bird's Foot

National Status County Status None Scarce, declining.

All modern records are from the "sand quarry grasslands" in the Blaydon-Ryton area, where this species is part of a small suite of scarce species restricted to this part of the county..

		Dorlow Durn	
		Barlow Burn,	
30-May-04	NZ1561	east	McLay, A
		Blaydon	
26/08/10	NZ170629	Burn LNR	McLay, A
		Blaydon	A Mclay & B
15-Jul-07	NZ163625	Quarry	Pollinger
		Burn Hills	
25-Jul-82	NZ162622	Gravel Pits	GGG.
		Path Head	
08-Oct-10	NZ1663	Quarry	J L Durkin
20/06/11	NZ167629	Stargate	A McLay
18-May-98	NZ163633	Stargate	Young, G.
		Stargate	
09-Apr-07	NZ1663	Pond	Andy Mclay

Ophrys insectifera Fly Orchid

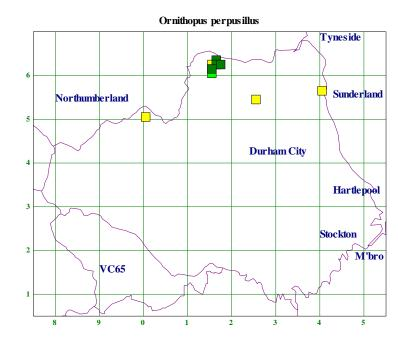
National Status Vulnerable County Status Rare

In open woodland in the coastal denes.

Conservation

Castle Eden Dene is a National Nature Reserve. Hawthorn Dene is an SSSI.

1982	NZ4138	Castle Eden	GGG
1953	NZ4245	Hawthorn Dene	Unknown



Orobanche alba

Thyme Broomrape

National Status Scarce County Status Extinct

NZ92 "Yorkshire" side of the Tees, vc65, 1941, F.A. Lees.

No recent records.

Orobanche hederae Ivy Broomrape

National Status Vulnerable Extinct hortal County Status

Appeared as a casual on ivy in the garden of Professor J W H Harrison at Birtley.

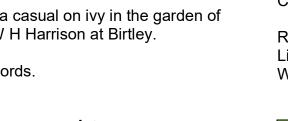
No recent records.

Orobanche rapum-genistae **Greater Broomrape**

National Status Near Threatened County Status Rare, perhaps extinct

The two most recent records are probably the same site. Not seen recently.

			Rob
1992	NZ0250	Burnhope Burn	Strachan
		Roger Hill, near	
11/08/99	NZ0351	Derwent Reservoir	Terry Coult



Papaver	argemone

Prickly Poppy

National Status County Status

Vulnerable Rare casual

		Tursdale	
		Junction	John
31-Jul-05	NZ300357	arable field	O'Reilly

Osmunda regalis

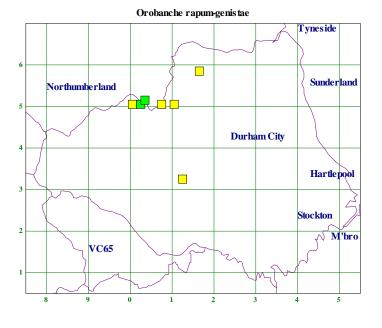
Royal Fern

National Staus **County Status**

None Rare

Rare at South Burn Wood, re-introduced at Lintzford and introduced at Washington Waterfowl Park.

Lintzford Wood	NZ146576	18 Jun 2006	McLay, A
Washington Waterfowl Trust	NZ3355	17 Sep 2009	John Liam Durkin
NE side of South Burn	NZ255491	20 Sep 1974	Wheeler, Dr B.D.
South Burn Wood	NZ254489	16 Jul 1998	John Liam Durkin
South Burn Wood	NZ2549	28 Aug 1996	JW Aitchison, KA Crowther, LJ Redgrave, P Dullaghan
South Burn Wood	NZ254490	17 Jul 2001	John Liam Durkin



Persicaria minor Small Water Pepper

National Status County Status

Vulnerable probably extinct

Marshy places.

18-Jun-94 NZ2945 Brasside Pond NNU

Persicaria mitis Tasteless Water-Pepper

National Status Vulnerable County Status Rare

Marshy places.

Plentiful in a swampy field near Beamish 1952 Professor J W H Harrison. Wet hollows in field next to Pockerley Pond SSSI, probably the same site, John Durkin.

		Near Pockerley	John Liam
31-Jul-05	NZ222554	Farm Pond	Durkin

Phleum arenarium Sand Cat's Tail

National StatusNoneCounty StatusScarce, declining.

27/06/13	NZ5328	North Gare sands	Cleveland Naturalists
09/05/07	NZ5356	North Gare	A & G
	2818	sands	Young
	NZ5372		
	2822		
	NZ5384		
	2830		
	NZ5369		
	2846		
12/05/78	NZ530290	Seaton	GGG
	NZ529299	Dunes	
	NZ531289		
		Seaton	
		Dunes and	Woolven,
1988	NZ535285	Common	S.C.
	NZ5370	Seaton	Radley, G.P.
	2839	Dunes and	
	NZ5290	Common	
1988	2910		

Pilularia globulifera

Pillwort

National Status County Status Near Threatened Extinct or doubtful

No recent records.

Pinus sylvestris

Scots Pine

National Status	Scarce
County Status	Frequent, planted

Sub-fossil Scots Pine remains are frequent in peat in the upper Derwent Valley, creating speculation that the occasional moorland pines could be native. However, they are almost certainly planted or self-seeded from planted trees. The photo shows Feldon Burn, where there are occasional Scots Pines in birch/rowan/juniper stands.

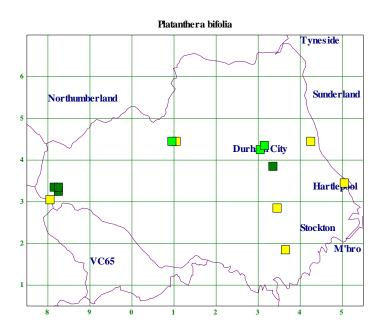


Platanthera bifolia Lesser Butterfly Orchid

National Status	Vulnerable
County Status	Rare

Heathy pastures. Probably gone from Broomside Scrambles.

		Between	
		Force Foot	John
12/08/09	NY8187833540	and Rigg Side	O'Reilly
1986	NY819337	Herdship	GGG
02/07/09	NY8225433476	Force Foot	John
	NY8224533518	meadow	O'Reilly
		Lingy Hill,	,
		Marshes Gill	
		& Stoney Hill	John
2009	NY8232	farms	O'Reilly
			Alison
24/07/08	NY331384	Cassop Vale	Hiles
		Butsfield &	
		Quick Burn	Valerie
Aug-90	NZ0944	LWS 1.13,	Standen
		Broomside	Graham,
16/06/95	NZ3143	Scrambles	Rev G.G.

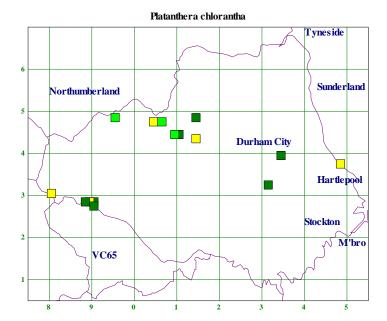


Platanthera chlorantha Greater Butterfly Orchid

National Status	Near Threatened
County Status	Scarce

In meadows and pastures on base rich soil.

16-Jul-81	NY896283	Ettersgill	GGG
Jun-99	NY901279	Winch Bridge	Coles, A.
16-Jul-02	NY9027	West Farm	Schober M
		Bowlees	Ann &
29-Aug-		Pasture LWS	Gordon
03	NY907285	6.11	Young
		Bowlees	
		Pasture LWS	Valerie
Jul-91	NY908286	6.11	Standen
		Bolt's Burn,	Valerie
		Ramshaw,	Standen and
Aug-97	NY9548	LWS 3.48	G Batey
		Low	Graham,
16-Jul-82	NZ064473	Horsleyhope	Rev G G.
		Horsleyhope	
		Mill Meadow	Valerie
Aug-91	NZ064474	LWS 1.7	Standen
		Low	
1981	NZ065473	Horsleyhope	Lowes, M.
		Byerleyhouse	Keith
21/06/06	NZ10634430	Wood	Cunningham
10-Jun-		Hurbuck	
05	NZ143481	Meadow	A & G Young
		Lanchester	Ann &
15-Jun-		Way, North	Gordon
05	NZ149480	side of track	Young
		Thrislington,	
10/06/07	NZ31923265	comp'ment 6	A & G Young
			M Appleby,
		A181, Signing	P Hannaby,
15-Jun-		Bank, central	A Lees and
05	NZ345396	reservation	Julie Stobbs





Polemonium caeruleum Jacob's Ladder

National Status	Nationally Rare	
County Status	Scarce, hortal	

Hortal, established for some time along the River Wear, and at Castle Eden Dene. Widespread as a casual hortal.

There are native sites in Northumberland, so the old record "Meadows above the road near the High Force Inn" 1895 F J Hanbury (BM) is interesting.

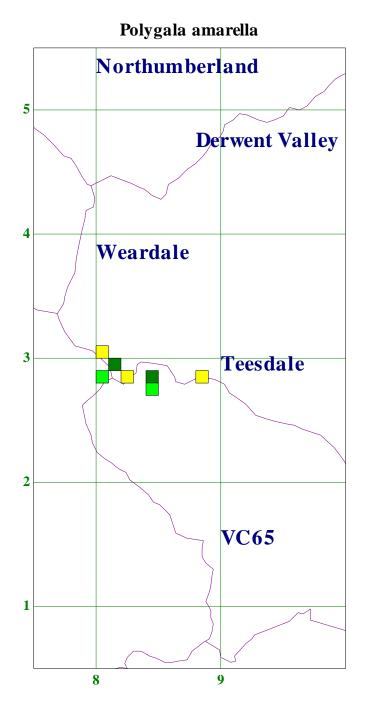
Polygala amarella Dwarf Milkwort

National StatusNationally RareCounty StatusRare

"Sugar limestone" soils on Widdybank and Cronkley Fells.

Conservation- All of the sites are in the Upper Teesdale National Nature Reserve.

2007	NY817294	Widdybank Fell	Bradshaw M
Sep-91	NY817298	Widdybank Fell	White, A.
2007	NY842283	Cronkley Fell	Bradshaw M
1994	NY841279	Cronkley Fell	Findlay, I.
1994	NY841281	Cronkley Fell	Findlay, I.
22/06/99	NY842283	Cronkley Fell	Jones,
		exclosure	Vincent



Polystichum lonchitis Holly Fern

National Status	Vulnerable
County Status	Rare

Limestone outcrops at Falcon Clints and Black Ark, Cronkley.

Populations were badly affected by collecting in the 19th century, and in 1920 G W Temperley and RBC found only five plants at Falcon Clints.

Currently there are about 25 plants in three groups at Falcon Clints. A fourth group, the westernmost, has died out in recent years. Most plants are long-established, but there are young ferns in the main site.

At Cronkley, there is possibly only one plant.

Conservation- All of the sites are in the Upper Teesdale National Nature Reserve.



		Falson Clinto	
		Falcon Clints,	
		east limit of	
2011	NY8249828136	main site	J L Durkin
		Falcon Clints,	
		west limit of	
2011	NY8244828120	main site	J L Durkin
		Falcon Clints,	
2011	NY8232828111	rowan crag	J L Durkin
		Falcon Clints,	
2011	NY8226028102	spring crag	J L Durkin
		Falcon Clints,	
1998	NY8171628411	underhang	J L Durkin
			L Robinson
03/07/09	NY84522776	Black Ark	K J Walker
		"Cronkley	
28/01/75	NY843279	Scar"	L. Farrell



Rowan Crag



Main Falcon Clints site



Young plants at Falcon Clints

Potamogeton coloratus Fen Pondweed

National Status	Scarce
County Status	Extinct

Formerly at Hell Kettles SSSI, south of Darlington. There are many museum specimens.

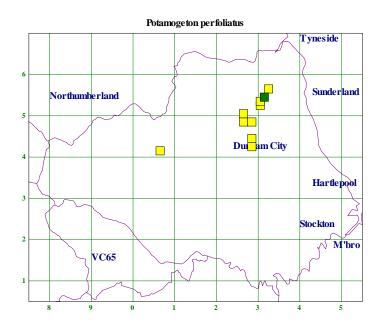
There are no recent records.

All of the Potamogetons are poorly recorded in the county.

Potamogeton perfoliatus Perfoliate Pondweed

National Status County Status None Scarce, declining.

Jul-10	NZ316540	James Steel Lake	J L Durkin
Jun-77	NZ35I	River Wear	Durham Flora
1977	NZ24X	River Wear	Holmes, Dr
	NZ24U		N.T.H.
	NZ25Q		
	NZ24Z		
	NZ35B		
1980			Wheeler, Dr
	NZ24W	River Wear	B.D.



Potamogeton lucens Shining Pondweed

National Status County Status

None Possibly extinct

08 Jul 1975		Tunstall Reservoir	Burnip, Mrs M.
-------------	--	-----------------------	----------------

Potamogeton obtusifolius Blunt-leaved Pondweed

National StatusNoneCounty StatusScarce, declining.

1995			Sunderland
	NZ328488	Joe's Pond	LWS records
01-Sep-10		Bradley Hall	
	NZ122631	Lake	J L Durkin
1986		Chester-le-	
	NZ278504	Street	GGG
20-Jun-80	NZ368313	Mill House	GGG
2011	NY990348	Bollihope	D. Shimwell
		reservoir	

Potamogeton praelongus Long-stalked Pondweed

National Status	Near Threatened
County Status	Extinct, doubtful

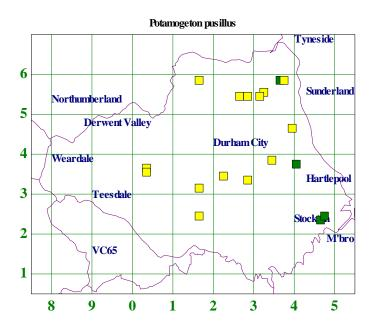
"Known (previously only) in the sub-fossil condition from Durham, now recorded from the River Wear" 1953, Professor J W H Harrison.

There is no specimen for this doubtful record.

Potamogeton pusillus Lesser Pondweed

National StatusNoneCounty StatusScarce, declining.

		Hesledon	English
1984	NZ3946	Moor East	Nature
Jul-10	NZ3658	Hylton Dene	J L Durkin
1980	NZ3758	Timber Beach	GGG
		Wellfield	
		Brick Ponds	Clare
19-Sep-07	NZ4037	Nos 4 & 5	O'Reilly
		Witton-le-	
01-Sep-79	NZ164312	Wear SSSI	Burnip, M.



Potentilla crantzii

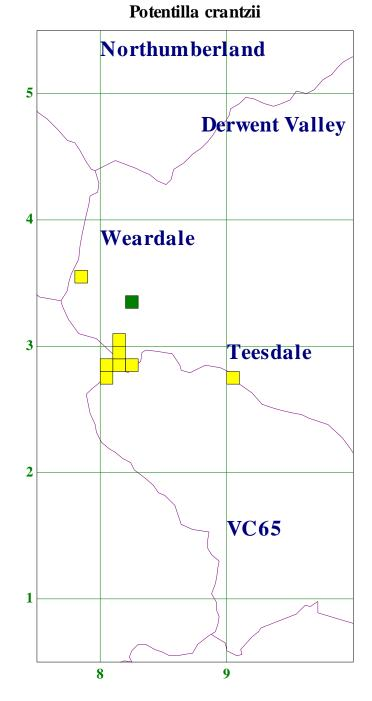
Alpine Cinquefoil

National Status	Scarce
County Status	Rare

Limestone rock crevices in upper Teesdale.

Conservation- The sites are in the Upper Teesdale National Nature Reserve.

2009	NY82253388	Harwood	Natural England
1976	NY811302	Widdybank	M Bradshaw
	NY811303	Fell	& Alison
	NY812302		Jones
	NY812303		
	NY810303		
	NY818290		
	NY820288		
	NY819289		
	NY817292		
	NY816293		
	NY819290		
	NY820289		
	NY817291		
	NY821289		
	NY815293		
	NY814295		
	NY814296		
	NY814297		
	NY814298		
	NY814299		
	NY815295		
	NY815296		
	NY815297		
	NY815298		
	NY815299		
18/06/79	NY904279	Winch Bridge	Blakemore J
		Limestone	
	NY82274	cliffs west of	
02-Jul-09	33902	Hill Top	John O'Reilly
03/08/09	NY826330	UT NNR unit 21	M Schober



Potentilla fruticosa Shrubby Cinquefoil

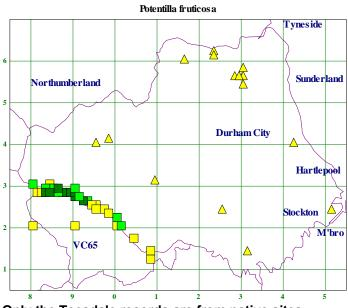
National Status	Near Threatened
County Status	Scarce

County Durham has a significant proportion of the national distribution of this species.

Along the banks of the Tees from Cauldron Snout to below Barnard Castle, as a native. It is a regular feature of gardens in upper Teesdale, and has been planted elsewhere, particularly in Washington.

Conservation- Many of the sites are in the Upper Teesdale Nature Reserve.

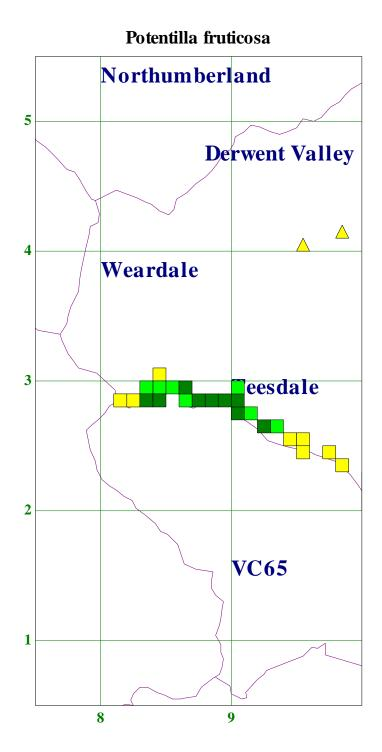




Only the Teesdale records are from native sites.

NY903280	Bowlees	DTNFC
		GGG
		J L Durkin
	• •	J L DUIKIII
	Tees	
NY834287		
NY8428		
NY835294	Cronkley,	J L Durkin
	south bank of	and SNH
NY836294	Tees	
NY870281	Cronkley Scar	GGG
	Crook Pool,	
	Tees Bank,	Valerie
NY932261	LWS 6.03	Standen
NY933260	Dent Bank	GGG
	Dent Bank	GGG
	Dineholm Scar	GGG
		GGG
		GGG
		GGG
112003218		
NIZ0024	•	Sarker,
		Falgunee
	-	GGG
	High Force	GGG
NY881284	•	John Liam
NY883285	side of river	Durkin
NY884285		
	Holwick Head	
NY886285	Bridge	GGG
	Low Houses,	
	Tees Bank,	Valerie
NY925264	LWS 6.02	Standen
NZ008212	Low Shipley	NCC
	NA I NA (1
	Meadow on W	
	bank of Tees, N	
	bank of Tees, N of Cronkley	
NY8629	bank of Tees, N of Cronkley Farm	Fiona Corby
	bank of Tees, N of Cronkley Farm Near Shipley	•
NY8629 NZ013206	bank of Tees, N of Cronkley Farm Near Shipley Wood	Fiona Corby GGG
NZ013206	bank of Tees, N of Cronkley Farm Near Shipley Wood Near Winch	GGG
NZ013206 NY903281	bank of Tees, N of Cronkley Farm Near Shipley Wood Near Winch Bridge	GGG Wilson, P.J.
NZ013206	bank of Tees, N of Cronkley Farm Near Shipley Wood Near Winch	GGG
NZ013206 NY903281	bank of Tees, N of Cronkley Farm Near Shipley Wood Near Winch Bridge	GGG Wilson, P.J.
NZ013206 NY903281 NY903278	bank of Tees, N of Cronkley Farm Near Shipley Wood Near Winch Bridge Winch Bridge	GGG Wilson, P.J. J L Durkin
NZ013206 NY903281 NY903278	bank of Tees, N of Cronkley Farm Near Shipley Wood Near Winch Bridge Winch Bridge Raven Scar	GGG Wilson, P.J. J L Durkin
NZ013206 NY903281 NY903278	bank of Tees, N of Cronkley Farm Near Shipley Wood Near Winch Bridge Winch Bridge Raven Scar River Tees	GGG Wilson, P.J. J L Durkin
NZ013206 NY903281 NY903278 NY836295	bank of Tees, N of Cronkley Farm Near Shipley Wood Near Winch Bridge Winch Bridge Raven Scar River Tees banks, High Force Quarry	GGG Wilson, P.J. J L Durkin GGG
NZ013206 NY903281 NY903278 NY836295	bank of Tees, N of Cronkley Farm Near Shipley Wood Near Winch Bridge Winch Bridge Raven Scar River Tees banks, High	GGG Wilson, P.J. J L Durkin GGG
NZ013206 NY903281 NY903278 NY836295 NY871281	bank of Tees, N of Cronkley Farm Near Shipley Wood Near Winch Bridge Winch Bridge Raven Scar River Tees banks, High Force Quarry River Tees, VC65	GGG Wilson, P.J. J L Durkin GGG J L Durkin
NZ013206 NY903281 NY903278 NY836295 NY871281	bank of Tees, N of Cronkley Farm Near Shipley Wood Near Winch Bridge Winch Bridge Raven Scar River Tees banks, High Force Quarry River Tees,	GGG Wilson, P.J. J L Durkin GGG J L Durkin
	NY835294 NY836294 NY870281 NY870281 NY932261 NY933260 NY933260 NY865285 NY865285 NY864284 NZ000226 NZ003218 NY864284 NY883285 NY883285 NY881284 NY883285 NY881284 NY883285 NY884285	NY842299Brock HolmNY835290Cronkley,NY835291south bank ofNY835292TeesNY835293YesNY834289YesNY834287YesNY834287South bank ofNY834287YesNY835294Cronkley,NY835294South bank ofNY835294Cronkley,NY835294Cronkley,NY835294Cronkley ScarNY836294TeesNY870281Cronkley ScarNY870281Cronkley ScarNY932261LWS 6.03NY932261LWS 6.03NY933264Dent BankNY865285Dineholm ScarNY865285Dineholm ScarNY864284Dineholm ScarNZ000226Great WoodNZ003218Great WoodNY883285High ForceNY883285High ForceNY881284High Force, SNY881284BridgeNY884285BridgeNY884285BridgeNY886285BridgeNY886285Low Houses, Tees Bank,NY925264LWS 6.02NZ008212Low Shipley

		Broadley's	GGG
16/07/93	NY904299	Gate	
		Scoberry	GGG
20/08/93	NY910274	Bridge	
		Waterman's	
1980	NZ043172	Island	Burnip, M.
14/08/93	NY855295	Wheysike	GGG
14/08/93	NY856295	Wheysike	GGG
31-Jul-93	NY900282	Winch Bridge	GGG
		Winch Bridge	
2010		Crags	J L Durkin
1993	NY908275	Winch Bridge	GGG
22-Jun-		Winch Bridge,	Jones,
96	NY904270	south side	Vincent



Potentilla tabernaemontani Spring Cinquefoil

National Status	Scarce
County Status	Rare

A single large site, several patches on fixed dunes and adjacent brownfield land at Crimdon.

13/06/13		Crawcrook	JLD
21 May 06	N7496267	Hart Marron	Cleveland Naturalists
31-May-06	NZ486367	Hart Warren	Field Club
		Hartlepool	Graham,
14-May-91	NZ489366	Golf Course	Rev G.G.
			Graham,
09-Aug-83	NZ491363	Hart Warren	Rev G G.

Primula farinosa Bird's Eye Primrose

National Status	Vulnerable
County Status	Scarce

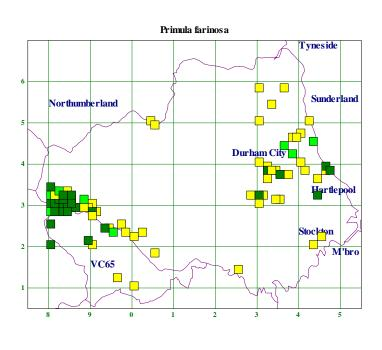
In short turf on damp basic soil, both in Upper Teesdale and on the magnesian limestone. Declining on the magnesian limestone. Formerly also in the Derwent Valley and near Darlington, but now extinct there.

County Durham has a significant proportion of the national distribution of this species.

Conservation- Most of the upland plants are in the Upper Teesdale National Nature Reserve. Almost all of the magnesian limestone populations are in the Durham Coast NNR, the Thrislington NNR or in SSSIs.

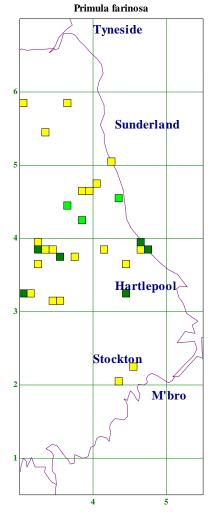


Birds Eye Primrose. Photo by Terry Coult



Magnesian Limestone Sites

magnesian Linestone Sites			
1993	NZ4345	Beacon Hill	C J Lowe
13/10/93	NZ441326	Beacon Hill	C J Lowe
2009	NZ442326	Beacon Hill	lan Bond
		Blackhall Rocks	A & G
28/05/03	NZ472386	coastal hollow	Young
			A & G
19/06/93	NZ465395	Blue House Gill	Young
26/06/07	NZ3238	Cassop Vale	Hiles, A
		Cassop Vale	English
1985	NZ3338	SSSI	Nature
28/05/90	NZ4738	Cross Gill area	Mitchell D
03/09/85	NZ440368	Hulam Fen	GGG
			English
1992	NZ365444	Pig Hill SSSI	Nature
18-May-		Red Briar Bank,	Graham,
80	NZ329386	Quarrington Hill	Rev G G.
			Alison
20/11/08	NZ300329	The Carrs	Hiles
12-Aug-		Town Kelloe	Hunter,
09	NZ352373	Bank SSSI	Amanda
		Tuthill Quarry	English
1994	NZ388429	SSSI	Nature



Teesdale sites south of the Tees

		Middleton	English
1986	NY948245	Quarry SSSI	Nature
			McCutcheon
21-Jul-97	NY8629	Cronkley Bridge	D.E.
30/09/09	NY8328	Cronkley Fell	J L Durkin
01/09/07	NY8428	Cronkley Fell	J L Durkin
		Cronkley, banks	
29/09/11	NY835293	of Tees	J L Durkin
11/07/10	NY890210	Selset Reservoir	A McLay
		Sleightholme	
		Beck Gorge 'The	
1980	NY9612	Troughs' SSSI	Sykes, M.

Teesdale Sites north of the Tees

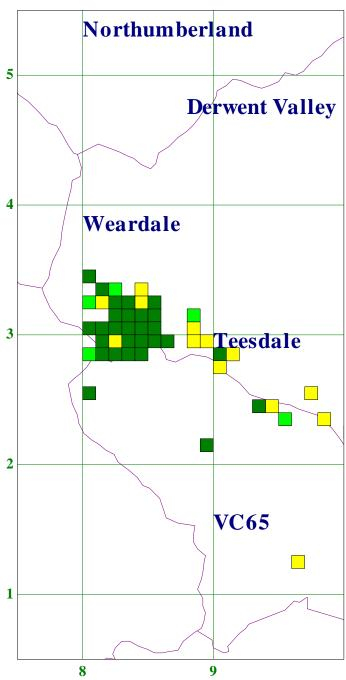
18/08/09	NY8076934032	Comber Hill	J O'Reilly
18/08/09	NY8064534082	Comber Hill	J O'Reilly
18/08/09		SE of Hill	
	NY8108733742	End	J O'Reilly
2009	NY811331	Herdship	Natural
	NY814333	-	England
	NY819335		
01-Jul-06	NY820281	Falcon	Wood D&
	NY8128	Clints	Woods M
19/08/11	NY8263028170	Falcon	J L Durkin
		Clints	
1989	NY815295	Widdybank	Moira
		Fell	Owen
1976	NY813295	Widdybank	м
	NY813296	Fell	Bradshaw
	NY814294		& Alison
	NY814295		Jones
	NY814296		
	NY815292		
	NY815293		
	NY815294		
	NY815296		
	NY817291		
	NY818290		
	NY818291		
	NY819289		
	NY819290		
	NY828288		
	NY828289		
	NY829288		
	NY829289		
10/09/13	NY81513043	Slapestone	J L Durkin
	NY81503043	Sike	and SNH
	NY81503042		
		Slapestone	
19/08/11	NY81523044	Sike	J L Durkin
		Widdybank	Jeremy
2008	NY837299	Pasture	Roberts

		Widdybank	Simpson,
13-Jul-08	NY839299	Farm	G.
15/09/81	NY846302	Widdybank	Graham,
	NY842301	Pasture	Rev G G.
		Harwood	
03-Jul-09	NY835317	Beck	Schober M
18/08/09	NY8139333404	South of	John
	NY8141433412	Clover Yard	O'Reilly
	NY8139633312		
	NY8127633302		
19/08/11	NY81662943	Red Sike	J L Durkin
06/08/09	NY81703318	Black Hill	J O'Reilly
06/08/09	NY818334	West of	John
	NY818336	Force Foot	O'Reilly
	NY819334		
06-Aug-		NW of	John
09	NY821327	Marshes Gill	O'Reilly
28-May-		Meadow N of	John
09	NY822327	Marshes Gill	O'Reilly
25-Jul-09	NY8230832278	Pasture	John
		west of	O'Reilly
	NY8225732282	Binks House	
25-Jul-09	NY8233832616	Meadow NW	John
	NY8230832672	of Marshes	O'Reilly
	NY8229632688	Gill	
		Marshes Gill	
		(Binks House	
		meadows) &	John
May-09	NY823318	Greenhills farms	O'Reilly
2009	NY821320	Forest-in-	Natural
2009	NY853310	Teesdale	England
	NY823326	Teesuale	Lingianu
	NY861295	_	
04/06/97		Force Foot	Doug
04/00/9/	NY823333		McCutcheon
25-Jul-09	NY8247931788	Pasture SW	John
	NY8248531798	of Binks	O'Reilly
	NY8241631758	House	
	NY8246431778	1	
	NY8242031736	1	
		E of Low	
		End bridge,	John
25-Jul-09	NY8274232400	north bank	O'Reilly
04-Jul-09	NY8292932674	Slack Sike	John
	NY8297932558	meadow	O'Reilly
04/05/91	NY8233	Harwood	Burnip, M
		Harwood	Natural
2009	NY82953243		England
20/06/00	NY8332	Harwood	Schober M
26-Jun-		Meadow SW	John
20-Jun- 09	NY8355731838	of Greenhills	O'Reilly
12/08/09	NY8411730956	Along Sand	John
12/00/03	NY8393130940	Sike	O'Reilly
			Onemy
	NY8389430952	4	
	NY8391630942		1

	NIV04120200F4		
04-Jul-09	NY8412830954	Sand Sike	
04-Jui-09	NY8418830968	Sand Sike	J O'Reilly
	NY8421430966		
	NY8439530962	-	
	NY8442230948	-	
	NY8434530928	-	
	NY8443630962	-	
	NY8436230926		
2009	NY843313	Langdon	Natural
	NY843314	Beck	England
		High	J O'Reilly
07-Aug-		Combwell	
09	NY844318	Sike	
		Widdybank	Jeremy
2008	NY842301	Pasture	Roberts
		Widdybank	Jeremy
2008	NY847304	Pasture	Roberts
2009	NY848296	Cetry Bank	Natural
	NY847296	-	England
	NY849298		
07-Aug-	NY848301	Allotment	John
09		SW of Sayer	O'Reilly
	NY850300	Hill	
19-Jun-		Hunter's	John
09	NY8528430484	Close Bank	O'Reilly
2009	NY849317	Near	
		Langdon	Natural
	NY847319	Beck	England
		Langdon	
Jun-99	NY849309	Beck	Coles, A.
		Langdon	
22/05/00	NY8532	Beck	Schober M
2009	NY853296	Whey Sike	Natural
	NY853297	-	England
	NY856294	-	
	NY851296	-	
	NY851298	-	
	NY850296		-
07/08/09	NY851299	Whey Sike	J O'Reilly
		Bank in meadow	
		across beck	
30-Jun-		from Langdon	John
09	NY85353102	Beck Side Farm	O'Reilly
20/04/08	NY859297	Haugh Hill	A McLay
			Helen
23/04/11	NY860296	Haugh Hill	Talbot
20/07/27		High Beck	
28/05/94	NY885311	Head	GGG
13/06/09	NY9028	Bowlees	DTNFC

27/08/09	NY9324	Crossthwaite Common	Schober M
		Cote House	
		Wood & Marsh,	Valerie
Jun-91	NY954234	LWS 6.17	Standen
Jul-80	NY982236	Eggleston	GGG
05/06/80	NY983236		
05/06/80	111903230	Eggleston	GGG

Primula farinosa

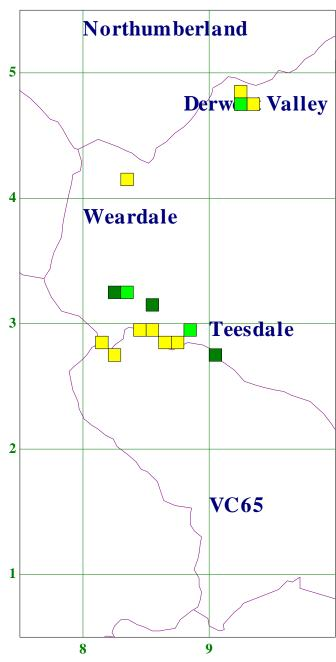


Pseudorchis albida Small White Orchid

National StatusVulnerableCounty StatusRare

In upland meadows and on moorland turf. Formerly plentiful in the Tees meadows between Langdon Beck and High Force. Formerly also recorded from upper Weardale and still present in the upper Derwent Valley.

21/07/86	NY830414	Cowshill	Stevenson, KR
16/07/93	NY883298	Ettersgill	GGG
2009	NY82923278	Harwood	Natural
	NY82983268		England
10/07/95	NY830325	Lingy Hill	Lowes, M.
		Meadow by	
13/06/08	NY909273	River Tees	John O'Reilly
		Langdon	Natural
2009	NY853308	Beck	England
Jun-95	NY9247	Nookton	Loring, J.



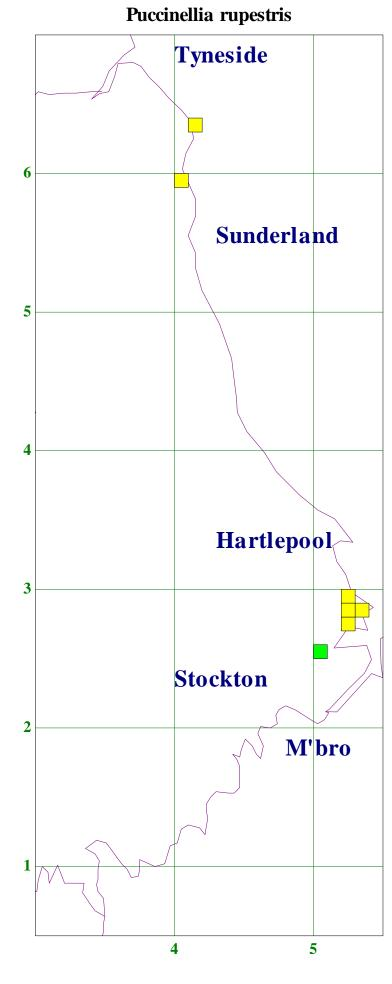
Pseudorchis albida

Puccinellia rupestris Stiff Saltmarsh Grass

National Status Scarce County Status Rare

Open sandy ground near the coast.

30 Jul 1987	NZ527291	Seaton Carew,	Appleyard,
		path SE of.	P.R.
05 Aug 1988	NZ525288	Seaton Carew.	Burnip, M. &
			Peacock, H.
1994	NZ505252	Cowpen Marsh	Unknown

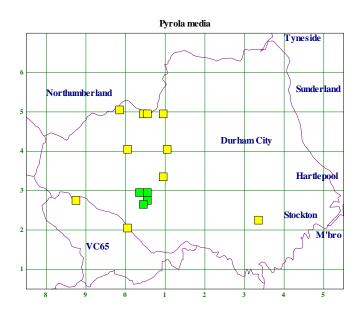


Pyrola media Intermediate Wintergreen

National Status	Vulnerable
County Status	Rare

All of the most recent records are from a cluster of sites in Hamsterley Forest.

16-Jul-94	NZ037294	Euden Beck	GGG
		Hamsterley	
		Forest LWS	
		6.25	
		Spurlwood	Valerie
Feb-92	NZ041268	Beck	Standen
		Hamsterley	
		Forest LWS	Valerie
Feb-92	NZ050293	6.25	Standen
		Hamsterley	
		Forest LWS	Valerie
Feb-92	NZ053277	6.25	Standen
		Hamsterley	
		Forest LWS	Valerie
Feb-92	NZ057293	6.25	Standen

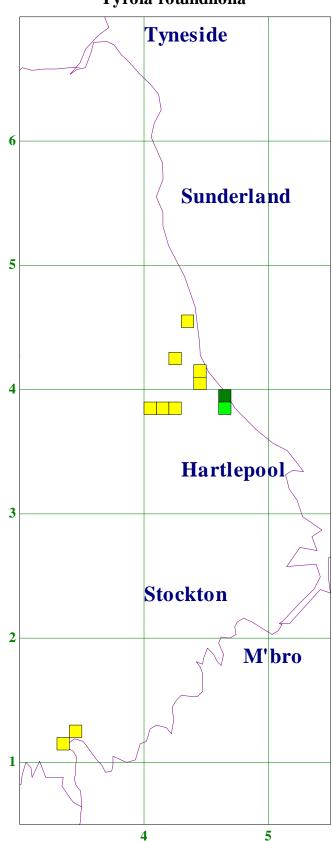


Pyrola rotundifolia Round-leaved Wintergreen

National Status	Near Threatened
County Status	Rare

Rare, all of the records are from Castle Eden Dene and the nearby coast. Some older inland records may have been of other species of *Pyrola*.

		Blue House	
28/05/03	NZ465395	Gill	A & G Young

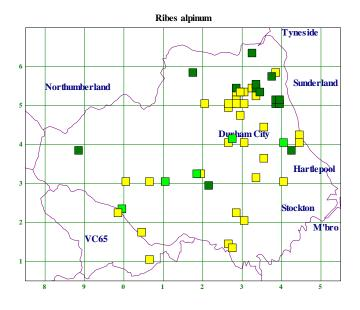


Pyrola rotundifolia

Ribes alpinum Mountain Currant

National Status	Scarce
County Status	Scarce, probably hortal

A strong component of the understorey at Penshaw Wood and parts of Castle Eden Dene, probably hortal, though possibly native at some sites. Scarce Plants in Britain shows it as native along the Tees in NZ01 and NZ21; whereas the New Atlas shows these sites as hortal.

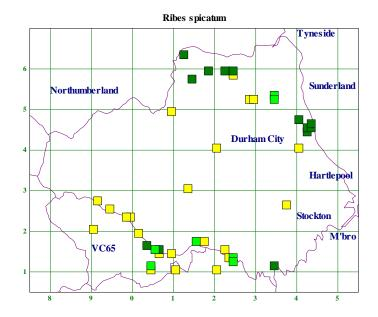


Ribes spicatum

Downy Currant

National Status Scarce County Status Scarce

By woodland streams on limestone and on calcareous coal shale, mainly along the River Tees and the River Derwent. At Ravensworth and Bradley, it appears to have been planted, probably in the 19th Century.



01/09/10	NZ1263	Bradley Dene	J L Durkin
01/05/00	NZ1457	Chopwell Crags	J L Durkin
07-Sep-		Dawdon Dene	John Liam
07	NZ406477	B1287 to A19	Durkin
	NZ0396		John Liam
July 2012	1660	Deepdale VC65	Durkin
	NZ0386		
24/07/13	1652	Deepdale VC65	NHS Wed.
2012	NZ3411	Dinsdale Wood	JLD
04/06/80	NY982237	Eggleston	GGG
Jul-80	NY982238	Eggleston	GGG
03-May-		Egglestone	
91	NZ064150	Abbey	Sykes, M.
		Abbey Bridge	
12/06/13	NZ065150	Wood (VC66)	J L Durkin
		Gibside,	
11/10/05	NZ1859	Viaduct Wood	J L Durkin
15/06/11	NZ43255	Hawthorn Dene	J L Durkin
	45610	(and several	
	NZ43313	other locations	
	45648	along the	
	NZ43695	streambank)	
	45922		
27/04/01	NZ435459	Hawthorn Dene	J L Durkin
		Herrington Hill	
May-92	NZ3452	& Woods	White, A.
10/05/91	NZ246134	Low Coniscliffe	Burnip, M.
15/06/83	NY943253	Middleton in T	Burnip, M.
		Mill Wood,	
13/05/92	NZ049111	Brignall	N Sykes
		New Homer	Graham,
14/05/81	NZ377261	Carr Plantation	Rev G G.
14/05/12	NZ227597	Ravensworth	J L Durkin
30/03/92	NZ3453	Foxcover Ptn	GGG
		Teesbank	
		Woods,Rokeby,	Valerie
Sep-91	NZ0515	LWS 6.38	Standen
08/05/98	NZ151171	Winston	DTNFC

Ruppia maritima Beaked Tasselweed

National StatusNoneCounty StatusScarce, declining.

		Cowpen	
1993	NZ502246	Marsh	Unknown
		Cowpen	McAndrew,
1989	NZ42X	Marsh	R.T.
		Cowpen	
1994	NZ502248	Marsh	Unknown
		Greenabella	
2009	NZ5125	Marsh	lan Bond

Ruppia cirrhosa Spiral Tasselweed

National Status	Near Threatened
County Status	Extinct

"Very rare in saltmarsh pools at Greatham Creek" 1917 Professor J W H Harrison. This is possibly a doubtful record.

Salicornia dolichostachya Long-spiked Glasswort

National Status County Status None Scarce, declining, or possibly now more correctly recorded as other species.

		Baron's	
1988	NZ3557	Quay	Mitchell, D.N.
		Cowpen	
1989	NZ42X	Marsh	McAndrew RT
05-Oct-81	NZ504258	Greatham	GGG
	NZ507257	Creek	
	NZ508257		
		Greenabella	
08/08/94	NZ5026	Marsh	Lowe, C.J.
		Timber	
1988	NZ3758	Beach	Mitchell, D.N.
		Timber	
Oct-89	NZ368582	Beach	Coles, Alec

Sagina maritima Sea Pearlwort

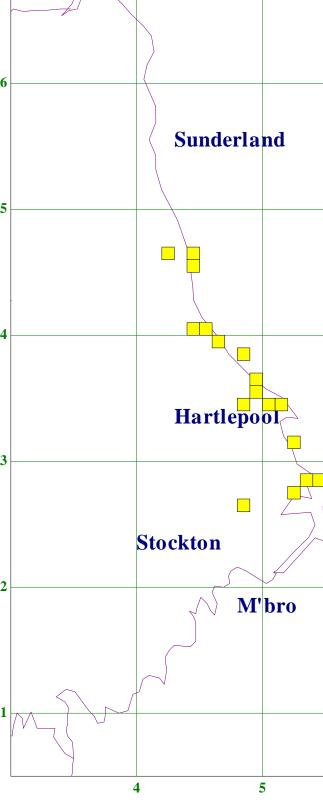
National StatusNoneCounty StatusScarce, declining.

		Crimdon	
16/05/97	NZ4836	Dene	McCutcheon DE
19/05/97	NZ53	Hartlepool	McCutcheon DE
		Seaham	McCutcheon,
08/05/97	NZ425505	Hall	D.E.
		Seaton	McCutcheon DE
19/05/97	NZ52	Carew	
		South	McCutcheon DE
Jul-97	NZ36	Shields	
1997	NZ412633	Whitburn	McCutcheon DE

Salicornia fragilis Long-spiked Glasswort

Salsola kali

National		None			Tynesid
County S	status	Rare		~	\mathbf{i}
2009 N	Z5226 S	Seal Sands Jones, Vir	ncent		
		,			
				6-	
				U	
					Sun
Salsola	kali	Saltwort			
		••••••		5-	
National	Status	Vulnerable		5	
County S	Status	Declining			
_					
		uent along parts o			
aaaat hi	it thora are	no recent records	9		
coasi, pi			0.		
Juasi, Di					
				4	
		Blackhall Rocks	Burnip, Mrs	4	
07/08/73		Blackhall Rocks		4 -	
07/08/73	NZ4639		Burnip, Mrs M.	4	
07/08/73 1974	NZ4639	Blackhall Rocks Carr House Sidings Castle Eden Dene	Burnip, Mrs M. McAndrew,	4	Har
07/08/73 1974 1980	NZ4639 NZ522310 NZ44K	Blackhall Rocks Carr House Sidings Castle Eden Dene Mouth	Burnip, Mrs M. McAndrew, R.T GGG		Har
07/08/73 1974 1980 25/06/70	NZ4639 NZ522310 NZ44K NZ4936	Blackhall Rocks Carr House Sidings Castle Eden Dene Mouth Crimdon Dene	Burnip, Mrs M. McAndrew, R.T GGG	4	Har
07/08/73 1974 1980 25/06/70	NZ4639 NZ522310 NZ44K	Blackhall Rocks Carr House Sidings Castle Eden Dene Mouth Crimdon Dene Hartlepool North	Burnip, Mrs M. McAndrew, R.T GGG GGG McAndrew,		Hai
07/08/73 1974 1980 25/06/70 1973	NZ4639 NZ522310 NZ44K NZ4936 NZ53C	Blackhall Rocks Carr House Sidings Castle Eden Dene Mouth Crimdon Dene Hartlepool North Sands	Burnip, Mrs M. McAndrew, R.T GGG GGG McAndrew, R.T		Hai
07/08/73 1974 1980 25/06/70 1973	NZ4639 NZ522310 NZ44K NZ4936	Blackhall Rocks Carr House Sidings Castle Eden Dene Mouth Crimdon Dene Hartlepool North Sands Hartlepool North	Burnip, Mrs M. McAndrew, R.T GGG GGG McAndrew, R.T McAndrew,		
07/08/73 1974 1980 <u>25/06/70</u> 1973 1975	NZ4639 NZ522310 NZ44K NZ4936 NZ53C NZ498358	Blackhall Rocks Carr House Sidings Castle Eden Dene Mouth Crimdon Dene Hartlepool North Sands Hartlepool North Sands	Burnip, Mrs M. McAndrew, R.T GGG GGG McAndrew, R.T McAndrew, R.T		
07/08/73 1974 1980 <u>25/06/70</u> 1973 1975	NZ4639 NZ522310 NZ44K NZ4936 NZ53C NZ498358	Blackhall Rocks Carr House Sidings Castle Eden Dene Mouth Crimdon Dene Hartlepool North Sands Hartlepool North	Burnip, Mrs M. McAndrew, R.T GGG GGG McAndrew, R.T McAndrew,		
07/08/73 1974 1980 2 <u>5/06/70</u> 1973 1975 Sep 1972	NZ4639 NZ522310 NZ44K NZ4936 NZ53C NZ498358	Blackhall RocksCarr House SidingsCastle Eden Dene MouthCrimdon DeneHartlepool North SandsHartlepool North SandsHartlepool North SandsHartlepool Solf	Burnip, Mrs M. McAndrew, R.T GGG GGG McAndrew, R.T McAndrew, R.T Appleyard,		
07/08/73 1974 1980 25/06/70 1973 1975 Sep 1972	NZ4639 NZ522310 NZ44K NZ4936 NZ53C NZ498358 NZ487386	Blackhall RocksCarr House SidingsCastle Eden Dene MouthCrimdon DeneHartlepool North SandsHartlepool North SandsHartlepool North SandsHartlepool Golf CourseCourse	Burnip, Mrs M. McAndrew, R.T GGG GGG McAndrew, R.T McAndrew, R.T Appleyard, P.R.	3-	
07/08/73 1974 1980 25/06/70 1973 1975 Sep 1972 Sep 1972 1973	NZ4639 NZ522310 NZ44K NZ4936 NZ53C NZ498358 NZ4936 NZ4936 NZ4936 NZ4936 NZ4936 NZ4934	Blackhall Rocks Carr House Sidings Castle Eden Dene Mouth Crimdon Dene Hartlepool North Sands Hartlepool North Sands Hartlepool Golf Course Hartlepool Golf Course Hartlepool Slake	Burnip, Mrs M. McAndrew, R.T GGG McAndrew, R.T McAndrew, R.T Appleyard, P.R. Appleyard, P.R. GGG	3-	
07/08/73 1974 1980 25/06/70 1973 1975 Sep 1972 Sep 1972 1973	NZ4639 NZ522310 NZ44K NZ4936 NZ53C NZ498358 NZ487386 NZ4936	Blackhall RocksCarr House SidingsCastle Eden Dene MouthCrimdon DeneHartlepool North SandsHartlepool North SandsHartlepool North SandsHartlepool Golf CourseCourse	Burnip, Mrs M. McAndrew, R.T GGG GGG McAndrew, R.T McAndrew, R.T Appleyard, P.R. GGG McAndrew,	3-	
07/08/73 1974 1980 25/06/70 1973 1975 Sep 1972 Sep 1972 Sep 1972 1973	NZ4639 NZ522310 NZ44K NZ4936 NZ53C NZ498358 NZ498358 NZ4936 NZ4936 NZ4936 NZ4936 NZ4936 NZ4936 NZ4936 NZ4936 NZ4936	Blackhall Rocks Carr House Sidings Castle Eden Dene Mouth Crimdon Dene Hartlepool North Sands Hartlepool North Sands Hartlepool Golf Course Hartlepool Golf Course Hartlepool Slake Hartlepool Slake	Burnip, Mrs M. McAndrew, R.T GGG McAndrew, R.T McAndrew, R.T Appleyard, P.R. Appleyard, P.R. GGG McAndrew, R.T	3-	
07/08/73 1974 1980 25/06/70 1973 1975 Sep 1972 Sep 1972 Sep 1972 1973	NZ4639 NZ522310 NZ44K NZ4936 NZ53C NZ498358 NZ498358 NZ4936 NZ4936 NZ4936 NZ4936 NZ4936 NZ4936 NZ4936 NZ4936 NZ4936	Blackhall RocksCarr House SidingsCastle Eden Dene MouthCrimdon DeneHartlepool North SandsHartlepool North SandsHartlepool Golf CourseHartlepool Golf CourseHartlepool Slake Hawthorn HiveNorth Gare	Burnip, Mrs M. McAndrew, R.T GGG GGG McAndrew, R.T McAndrew, R.T Appleyard, P.R. GGG McAndrew,	3-	
07/08/73 1974 1980 25/06/70 1973 1975 Sep 1972 Sep 1972 1973 1973 1973	NZ4639 NZ522310 NZ44K NZ4936 NZ498358 NZ498358 NZ4936 NZ4936 NZ4936 NZ5134 NZ4446 NZ5227	Blackhall Rocks Carr House Sidings Castle Eden Dene Mouth Crimdon Dene Hartlepool North Sands Hartlepool North Sands Hartlepool Golf Course Hartlepool Golf Course Hartlepool Slake Hartlepool Slake Hawthorn Hive	Burnip, Mrs M. McAndrew, R.T GGG McAndrew, R.T McAndrew, R.T Appleyard, P.R. GGG McAndrew, R.T GGG	3-	Har
07/08/73 1974 1980 25/06/70 1973 1975 Sep 1972 Sep 1972 Sep 1972 1973	NZ4639 NZ522310 NZ44K NZ4936 NZ53C NZ498358 NZ498358 NZ4936 NZ4936 NZ4936 NZ4936 NZ4936 NZ4936 NZ4936 NZ4936 NZ4936	Blackhall RocksCarr House SidingsCastle Eden Dene MouthCrimdon DeneHartlepool North SandsHartlepool North SandsHartlepool Golf CourseHartlepool Golf CourseHartlepool Slake Hawthorn HiveNorth Gare	Burnip, Mrs M. McAndrew, R.T GGG McAndrew, R.T McAndrew, R.T Appleyard, P.R. Appleyard, P.R. GGG McAndrew, R.T	3	



Salvia verbenaca

Wild Clary

National Status None County Status Rare

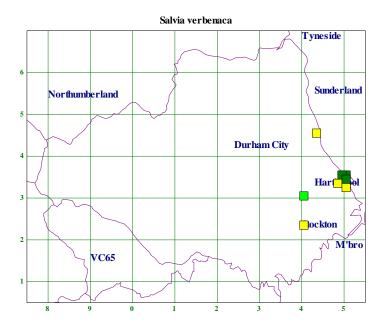
04 Jul 1997	NZ498359	Hartlepool	Lowe, Dr C.
		North Sands	
04 Jul 1997	NZ5035	Hartlepool	Mcandrew, Mr
		North Sands	R.T.
31/05/06	NZ53C	Hartlepool, Old	Cleveland
		Cemetery	Naturalists
			Field Club
Jun 1991	NZ502352	Horseshoe	Appleyard,
		Tunnel	Miss P.R.

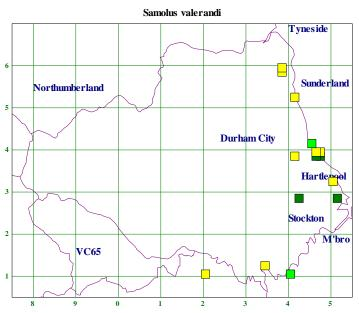
Samolus valerandi

Brookweed

National Status None County Status Rare

26 Jun	NZ4639	Blackhall Rocks	Alec Coles
1988			
28 Jun	NZ473390	Blackhall Rocks	Rev G.G.
1975			Graham
11 Jul 1973	NZ473388	Blackhall Rocks	Groom R E
05 Jul 1975	NZ473389	Blackhall Rocks	Russell
			McAndrew
06 Jul 2007	NZ47450	Blackhall Rocks	A Hunter, C M
	38448		Port and Dave
			Mitchell
22 Jul 1990	NZ4541	North Horden	Dave Mitchell,
		area	
2010	NZ42J	NZ42J	Wildflower Ark
2009	NZ5128	Tofts Farm	Wildflower Ark
		flush	





Saxifraga hirculus Marsh Saxifrage

National Status	Vulnerable
County Status	Rare

Rare in base-rich flushes in the uplands.

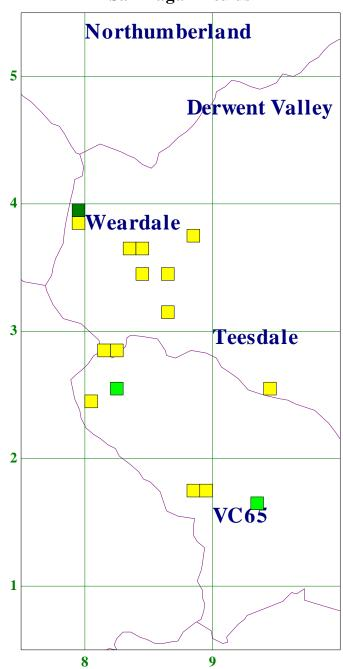
National Status	Vulnerable
County Status	Rare

Rare in base-rich flushes in the uplands.

			Horsfield D
		Cotherstone	Graham K
1992	NY9316	Moor	Webb M
19-Aug-80	NY793383	Dead Stones	GGG
		Sallygrain	
1985	NY791387	Head	Horsfield D
		Sallygrain	
01-Aug-00	NY794390	Head	Schober, M
		St Johns	
15-Jul-27	NY8634	Chapel	Lousley J.E.
1986	NY8024	Mickle Fell	Findlay, I.
1994	NY820250	Mickle Fell	Findlay, I.



Photographed in County Durham by UKWildflowers.com



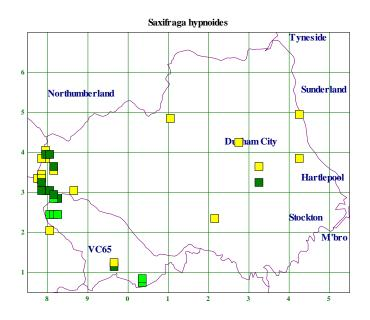
Saxifraga hirculus

Saxifraga hypnoides Mossy Saxifrage

National Status	Vulnerable
County Status	Rare

Flushed upland grassland and shaded rocks at 450 to 600 metres. There are also lowland records, mostly old.

Col N of 06/09/80Col N of Burnhope HeadGGG06/09/80NY790390Burnhope HeadGGG01/08/00NY794390Sallygrain HeadSchober. M29/04/08NY801390Sally GrainAndy Mclay1990NY8024Mickle Fell topEnglish Nature11-Jul-98NY8124Nature11-Jul-98NY8128Falcon ClintsJ L Durkin06/05/06NY813869Great Stony Hill CraigCraigJul-05NY8228Falcon ClintsJ L DurkinAug 08NY8031Cow GreenJ L Durkin1986NY9612Sleight-holme Beck Gorge SSSIEnglish Nature23/08/11NY96580 11908Sleight-holme Beck Gorge SSSIDavid Clarke1991NZ0330766.6Owen1991NZ037081Scar, LWS 6.6OwenBishop MiddlehamTomBishop MiddlehamTom				
1989NY7930Cow GreenMoira Ower1989NY7930Burnhope HeadGGG06/09/80NY790390Burnhope HeadGGG01/08/00NY794390Sallygrain HeadSchober. M29/04/08NY801390Sally GrainAndy Mclay1990NY8024Mickle Fell topEnglishNY8124NY8224Nature11-Jul-98NY8128Falcon ClintsJ L Durkin06/05/06NY813369Great Stony HillCraigJul-05NY8228Falcon ClintsJ L DurkinAug 08NY8031Cow GreenJ L Durkin1986NY9612Sleight-holmeEnglish23/08/11NY96580Sleight-holmeDavid11908Beck Gorge SSSIClarke1991NZ0330766.6Owen1991NZ037081Scar, LWS 6.6OwenBishopMiddlehamTom	Aug 08	NY795318	Dubby Sike	J L Durkin
Col N of 06/09/80Col N of Burnhope HeadGGG06/09/80NY790390Burnhope HeadGGG01/08/00NY794390Sallygrain HeadSchober. M29/04/08NY801390Sally GrainAndy Mclay1990NY8024Mickle Fell topEnglish Nature11-Jul-98NY8124Nature11-Jul-98NY8128Falcon ClintsJ L Durkin06/05/06NY813869Great Stony Hill CraigCraigJul-05NY8228Falcon ClintsJ L DurkinAug 08NY8031Cow GreenJ L Durkin1986NY9612Sleight-holme Beck Gorge SSSIEnglish Nature23/08/11NY96580 11908Sleight-holme Beck Gorge SSSIDavid Clarke1991NZ0330766.6Owen1991NZ037081Scar, LWS 6.6OwenBishop MiddlehamTomBishop MiddlehamTom	Aug 08	NY780344	Crook Burn	J L Durkin
06/09/80NY790390Burnhope HeadGGG06/09/80NY790381Burnhope HeadGGG01/08/00NY794390Sallygrain HeadSchober. M29/04/08NY801390Sally GrainAndy Mclay1990NY8024Mickle Fell topEnglishNY8124NY8124Nature11-Jul-98NY8128Falcon ClintsJ L Durkin06/05/06NY813369Great Stony HillCraigJul-05NY8228Falcon ClintsJ L DurkinAug 08NY8031Cow GreenJ L Durkin1986NY9612Sleight-holmeEnglish23/08/11NY96580Sleight-holmeDavid11908Beck Gorge SSSIClarke1991NZ0330766.6Owen1991NZ037081Scar, LWS 6.6OwenBishopMiddlehamTom	1989	NY7930	Cow Green	Moira Owen
06/09/80NY790381Burnhope HeadGGG01/08/00NY794390Sallygrain HeadSchober. M29/04/08NY801390Sally GrainAndy Mclay1990NY8024Mickle Fell topEnglish NatureNY8124NY8124Nature11-Jul-98NY8128Falcon ClintsJ L Durkin06/05/06NY813369Great Stony Hill Great Stony HillCraigJul-05NY8228Falcon ClintsJ L DurkinAug 08NY8031Cow GreenJ L Durkin1986NY9612Sleight-holme Beck Gorge SSSIDavid Clarke23/08/11NY96580 11908Sleight-holme Beck Gorge SSSIDavid Clarke1991NZ0330766.6Owen1991NZ037081Scar, LWS 6.6OwenBishop MiddlehamTomBishop MiddlehamTom			Col N of	
01/08/00NY794390Sallygrain HeadSchober. M29/04/08NY801390Sally GrainAndy Mclay1990NY8024Mickle Fell topEnglish Nature1990NY8124Nickle Fell topEnglish Nature11-Jul-98NY8128Falcon ClintsJ L Durkin06/05/06NY813369Great Stony HillCraigJul-05NY8228Falcon ClintsJ L DurkinAug 08NY8031Cow GreenJ L Durkin1986NY9612Sleight-holmeEnglish Beck Gorge SSSI23/08/11NY96580 11908Sleight-holme Beck Gorge SSSIDavid Clarke1991NZ0330766.6Owen1991NZ037081Scar, LWS 6.6OwenBishop MiddlehamTomBishop MiddlehamTom	06/09/80	NY790390	Burnhope Head	GGG
29/04/08NY801390Sally GrainAndy Mclay1990NY8024Mickle Fell topEnglish Nature1990NY8124Mickle Fell topEnglish Nature11-Jul-98NY8128Falcon ClintsJ L Durkin06/05/06NY813369Great Stony HillCraigJul-05NY8228Falcon ClintsJ L DurkinAug 08NY8031Cow GreenJ L Durkin1986NY9612Sleight-holmeEnglish Beck Gorge SSSI23/08/11NY96580 11908Sleight-holme Beck Gorge SSSIDavid Clarke1991NZ0330766.6Owen1991NZ037081Scar, LWS 6.6OwenBishop MiddlehamTomBishop MiddlehamTom	06/09/80	NY790381	Burnhope Head	GGG
1990NY8024 NY8124Mickle Fell topEnglish Nature11-Jul-98NY8128Falcon ClintsJ L Durkin11-Jul-98NY8128Falcon ClintsJ L Durkin06/05/06NY813369Great Stony HillCraigJul-05NY8228Falcon ClintsJ L DurkinAug 08NY8031Cow GreenJ L Durkin1986NY9612Sleight-holmeEnglish1986NY9612Sleight-holmeEnglish23/08/11NY96580 11908Sleight-holmeDavid Clarke1991NZ0330766.6Owen1991NZ037081Scar, LWS 6.6Owen1991NZ037081Scar, LWS 6.6Owen	01/08/00	NY794390	Sallygrain Head	Schober. M
NY8124 NY8224Nature11-Jul-98NY8128Falcon ClintsJ L Durkin06/05/06NY813369Great Stony HillCraigJul-05NY8228Falcon ClintsJ L DurkinAug 08NY8031Cow GreenJ L Durkin1986NY9612Sleight-holme Beck Gorge SSSIEnglish Nature23/08/11NY96580 11908Sleight-holme Beck Gorge SSSIDavid Clarke1991NZ0330766.6Owen1991NZ037081Scar, LWS 6.6OwenBishop MiddlehamBishop MiddlehamTom	29/04/08	NY801390	Sally Grain	Andy Mclay
NY8224NY822411-Jul-98NY8128Falcon ClintsJ L Durkin06/05/06NY813369Great Stony HillCraigJul-05NY8228Falcon ClintsJ L DurkinAug 08NY8031Cow GreenJ L Durkin1986NY9612Sleight-holmeEnglish23/08/11NY96580Sleight-holmeDavid11908Sleight-holmeDavid1991NZ0330766.6Owen1991NZ037081Scar, LWS 6.6OwenBishopMiddlehamTom	1990	NY8024	Mickle Fell top	English
11-Jul-98NY8128Falcon ClintsJ L Durkin11-Jul-98NY8128Falcon ClintsJ L Durkin06/05/06NY813369Great Stony HillCraigJul-05NY8228Falcon ClintsJ L DurkinAug 08NY8031Cow GreenJ L Durkin1986NY9612Sleight-holmeEnglish1986NY9612Sleight-holmeDavid23/08/11NY96580Sleight-holmeDavid11908Beck Gorge SSSIClarke1991NZ0330766.6Owen1991NZ037081Scar, LWS 6.6Owen1991NZ037081Scar, LWS 6.6Owen		NY8124		Nature
06/05/06NY813369Great Stony HillRobson, CraigJul-05NY8228Falcon ClintsJ L DurkinAug 08NY8031Cow GreenJ L Durkin1986NY9612Sleight-holmeEnglishBeck Gorge SSSINature23/08/11NY96580 11908Sleight-holme Beck Gorge SSSIDavid Clarke1991NZ0330766.6Owen1991NZ037081Scar, LWS 6.6OwenBishop MiddlehamBishop TomDavid Clarke		NY8224		
06/05/06NY813369Great Stony HillCraigJul-05NY8228Falcon ClintsJ L DurkinAug 08NY8031Cow GreenJ L Durkin1986NY9612Sleight-holme Beck Gorge SSSIEnglish Nature23/08/11NY96580 11908Sleight-holme Beck Gorge SSSIDavid Clarke23/08/11NY96580 11908Sleight-holme Beck Gorge SSSIDavid Clarke1991NZ0330766.6Owen1991NZ037081Scar, LWS 6.6Owen1991NZ037081Scar, LWS 6.6Owen	11-Jul-98	NY8128	Falcon Clints	J L Durkin
Jul-05NY8228Falcon ClintsJ L DurkinAug 08NY8031Cow GreenJ L Durkin1986NY9612Sleight-holme Beck Gorge SSSIEnglish Nature23/08/11NY96580 11908Sleight-holme Beck Gorge SSSIDavid Clarke23/08/11NY96580 11908Sleight-holme Beck Gorge SSSIDavid Clarke1991NZ0330766.6Owen1991NZ037081Scar, LWS 6.6Owen1991NZ037081Scar, LWS 6.6Owen				Robson,
Aug 08NY8031Cow GreenJ L Durkin1986NY9612Sleight-holme Beck Gorge SSSIEnglish Nature23/08/11NY96580 11908Sleight-holme Beck Gorge SSSIDavid Clarke23/08/11NY96580 11908Sleight-holme Beck Gorge SSSIDavid Clarke1991NZ0330766.6Owen1991NZ037081Scar, LWS 6.6Owen1991NZ037081Scar, LWS 6.6Owen	06/05/06	NY813369	Great Stony Hill	Craig
1986NY9612Sleight-holme Beck Gorge SSSIEnglish Nature23/08/11NY96580 11908Sleight-holme Beck Gorge SSSIDavid Clarke23/08/11NY96580 11908Sleight-holme Beck Gorge SSSIDavid Clarke1991NZ0330766.6Owen1991NZ0330766.6Owen1991NZ037081Scar, LWS 6.6OwenBishop MiddlehamTomDavid Clarke	Jul-05	NY8228	Falcon Clints	J L Durkin
Beck Gorge SSSINature23/08/11NY96580 11908Sleight-holme Beck Gorge SSSIDavid Clarke1991NZ0330766.6Owen1991NZ037081Scar, LWS 6.6Owen1991NZ037081Scar, LWS 6.6Owen	Aug 08	NY8031	Cow Green	J L Durkin
23/08/11NY96580 11908Sleight-holme Beck Gorge SSSIDavid Clarke1991NZ0330766.6Owen1991NZ037081Scar, LWS 6.6Owen1991NZ037081Scar, LWS 6.6Owen	1986	NY9612	Sleight-holme	English
11908Beck Gorge SSSIClarke1991NZ033076The Stang, Hope Scar, LWSMoira J. Owen1991NZ037081The Stang, Hud Scar, LWS 6.6Moira J. Owen1991NZ037081Scar, LWS 6.6Owen			Beck Gorge SSSI	Nature
Image: Constraint of the stang, Hope Scar, LWSMoira J.1991NZ0330766.6Owen1991NZ037081Scar, LWS 6.6Owen1991NZ037081Scar, LWS 6.6OwenBishop MiddlehamTomTom	23/08/11	NY96580	Sleight-holme	David
1991Hope Scar, LWS 6.6Moira J. Owen1991NZ0330766.6Owen1991NZ037081Scar, LWS 6.6OwenBishop MiddlehamTom		11908	Beck Gorge SSSI	Clarke
1991Hope Scar, LWS 6.6Moira J. Owen1991NZ0330766.6Owen1991NZ037081Scar, LWS 6.6OwenBishop MiddlehamTom			The Stang,	
1991NZ0330766.6Owen1991NZ037081The Stang, Hud Scar, LWS 6.6Moira J. OwenBishop MiddlehamTom			•	Moira J.
1991 NZ037081 Scar, LWS 6.6 Owen Bishop Middleham Tom	1991	NZ033076	6.6	Owen
Bishop Middleham Tom			The Stang, Hud	Moira J.
Middleham Tom	1991	NZ037081	Scar, LWS 6.6	Owen
i i i i i i i i i i i i i i i i i i i			Bishop	
09-Jul-00 NZ3332 Quarry area Spowart			Middleham	
	09-Jul-00	NZ3332	Quarry area	Spowart
30/03/80 NZ427497 Seaham Burnip, M.	30/03/80	NZ427497	Seaham	Burnip, M.



Scandix pecten-veneris Shepherd's Needle

National Status County Status Critically Endangered Extinct

A cornfield weed in the 19th century, not seen since 1982.

1982	NZ3442	Sherburn Hill	GGG
	1982	1982 NZ3442	1982 NZ3442 Sherburn Hill

Scleranthus annuus

Annual Knawel

National Status	Endangered
County Status	Rare

Very rare in Durham, on sandy soils. There are only two recent sites.

08/10/10	NZ16446344	Path Head Quarry	JL
	NZ16436343		Durkin
	NZ16616348		
23/05/04	NZ166636	Path Head Quarry	McLay A
			A&G
2008	NZ407641	Souter Lighthouse	Young

Conservation- Path Head Quarry is a Gateshead Council Local Wildlife Site.

Scutellaria minor Lesser Skullcap

National Status None County Status Scarce Scutellaria minor Tyneside 6 Sunderland Northumberland 5 Derwent Valley Durham City 4 Weardale Hartlepool 3 Teesdal Stockton 2 N M'bro VC65 1 5 8 9 1 2 3 4 0

L

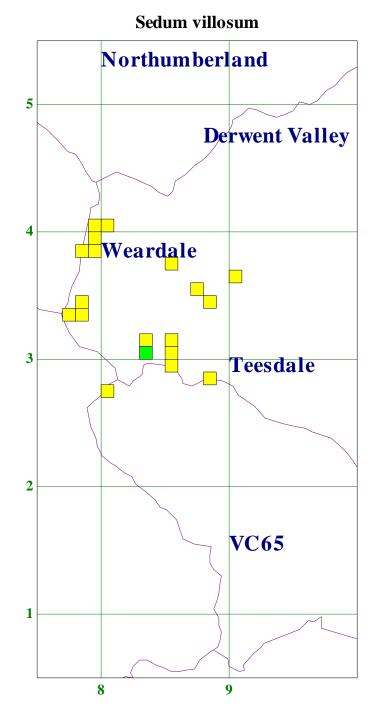
			Humphries
15/09/89	NZ02S	Arn Gill Wood	BM
21/06/11	NY999483	Feldon Burn	A McLay
		Frog Bog	English
1989	NZ0630	Wood SSSI	Nature
		Hamsterley	
		Forest CWS	Valerie
Feb-92	NZ069303	6.25	Standen
2001	NZ1757	Gibside	J L Durkin
		Harehope	
12/07/10	NZ007486	Burn	A McLay
		Hedleyhope	
05/08/90	NZ147412	Fell	GGG
		Malton	
		Nature	
10/08/05	NZ1845	Reserve	A & G Young
		North Grain	
03/07/11	NZ044328	Beck	A McLay
			McCutcheon
15-Jul-97	NZ007485	NZ007485	D.E.
30-Jul-08	NZ0151	Pow Hill Heath	Andy Mclay
			English
1986	NZ009517	Pow Hill SSSI	Nature
			Graham, Rev
02/08/86	NZ069304	Bedburn Beck	G.G.
		Thornhope	McCutcheon,
1983	NZ043393	Beck	D.E.

Sedum villosum Hairy Stonecrop

National Status County Status Near threatened Declining, possibly extinct.

There are a number of records from upper Weardale and Teesdale, but none are recent.

06 Sep 80	NY7938	Burnhope Head	GGG
19 Aug 80	NY7938	Burnhope Seat	GGG
06 Sep 80	NY73Z	Col north of	GGG
		Burnhope Head	
08 Aug 80	NY778336	Crookburn Foot	Burnip, M.
19 Aug 80	NY793383	Dead Stones	GGG
1972	NY7834	Harwood	Proctor, Rev
		Common	H.G.
24 Jun 78	NY781339	Holdenhurth	Burnip, M.
		Band	
03 Aug 69	NY855303	Knott Hill	Bradshaw, Dr
			M.E.
14 Sep 78	NY799404	Nag's Head	Wiggington,
			M.J.
06 Jul 76	NY832311	Peghorn Lodge	Bradshaw, Dr
			M.E.
1979	NY835306	Peghorn Lodge	Sykes, M.
06 Sep 80	NY794390	Sallygrain Head	GGG
1968	NY8529	Wheysike	Elkington, Dr
			т.т.
27 Jul 96	NY8330	Widdybank	McCutcheon,
		Pasture	D.E.



Sesleria caerulea

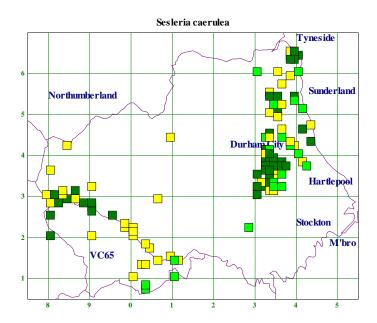
Blue Moor Grass

National StatusScarceCounty StatusFound in 69 tetrads.

Frequent both on the carboniferous limestone of Teesdale and on the magnesian limestone of lowland Durham.

County Durham has a significant proportion of the national distribution of this species.





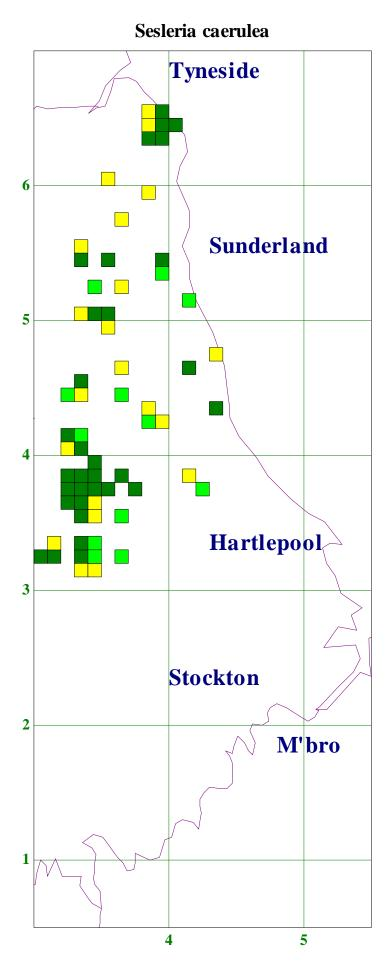
Magnesian Limestone sites

		A181 at	
		Wheatley Hill	John Durkin
14	NI72620	bypass, north side	and Julie
14-Jun-05	NZ3638	side	Stobbs
		A191 Signing	M Appleby,
		A181, Signing Bank, central	P Hannaby, A Lees,
15-Jun-05	NZ345396	reservation	J Stobbs
13-5411-05	112343330	A181, Signing	Julie Stobbs
		Bank, north	and Paul
15-Jun-05	NZ342398	verge.	Hannaby
		Aycliffe	11011100
		Quarry CWS	Valerie
Jul-91	NZ281220	7.12	Standen
		B1432 opp	
		Richardson's	
		Garden	John Durkin
		Centre, east	and Julie
13-Jun-06	NZ412464	verge	Stobbs
09-Jul-00	NZ3231	Bishop	Spowart, Mr
		Middleham	T.J.
29/05/11	NZ330325	Bishop	John Liam
	NZ330326	Middleham	Durkin
	NZ330327	Quarry SSSI	
	NZ331325		
	NZ331326		
	NZ331327		
	NZ331328		
	NZ332324		
	NZ332325		
	NZ332326		
	NZ332327		
		Bishop	
		Middleham,	
		east verge	
20/05/44	NI7220225	alongside	
29/05/11	NZ330325	reserve.	John Durkin
15/07/10	NZ341383	Cassop Quarry	A McLay
	NZ321386	<u>,</u>	Alison Hiles
22/07/08		Cassop Vale	
29/04/07	NZ340383	Cassop Vale	DTNFC
15/07/10	NZ336383	Cassop Vale	A McLay
29/05/11	NZ339382	Cassop Vale	John Liam
	NZ343383	SSSI	Durkin
29/06/09	NZ338387	Cassop Vale	Alison Hiles
05-Aug-70	NZ413388	Castle Eden	GGG
		Castle Eden	English

		Claubauab	
		Claxheugh Rock & Ford	
		Limestone	Mitchell, Mr
1988	NZ3657	Quarry SSSI	D.N.
1500	1123037	Cold	Dirti
		Hesledon,	
		east verge	John Durkin
		limestone	and Julie
25-Apr-06	NZ412463	exposure.	Stobbs
		Coxhoe Bank	J Durkin & J
21-Jun-05	NZ330365	Top verge	Stobbs
		Coxhoe	
		Quarry Wood	J Durkin and
21-Jun-05	NZ324360	verge	Julie Stobbs
08-Nov-		Easington	
06	NZ434436	Colliery	Andy Mclay
May-98	NZ4237	Eden Vale	J Durkin
10 6 04	NI7263330	Elderberry	
10-Sep-91	NZ362328	Farm Ferryhill Cut	GGG J Stobbs & V
1999	NZ302328	CWS 7.3	Standen
1000	11202320	Fishburn	Juniori
		Grassland	English
1992	NZ3632	SSSI	Nature
		Fulwell and	
		Carley Hill	English
1987	NZ3859	Quarries SSSI	Nature
		Garmonds-	
		way Moor	
29-Jun-06	NZ339333	Quarry	Andy Mclay
		Garmonds-	
		way Moor Quarry CWS	Valerie
Jul-91	NZ339334	7.13	Standen
541.51	112000001	Garmonds-	otuniacii
		way Triangle	Graham,
Aug-94	NZ340339	CWS 7.30	G.G.
23/06/10	NZ389655	Harton	Julia
		Downhill	Quinonez
08-Jul-09	NZ355545	Hastings Hill	J L Durkin
08-Jul-09	NZ353544	Hastings Hill	J L Durkin
		Herrington	English
1983	NZ3652	Hill SSSI	Nature
20/05/00	NI7224454	High Moorsley	
29/05/88	NZ334456	quarry	Coles, A.
28/06/07	NZ333455	High Moorsley quarry	Alex Staddon
06-Aug-80	NZ344505	Houghton Cut	GGG
25-Jul-06	NZ343504		
		Houghton Hill Houghton	Andy Mclay
01-Jul-09	NZ3450	Houghton	McLay, A
01-Jul-09	NZ3550		McLay, A
Sep-99	NZ391659	Man Haven	Owen, MJ
14 Jul 2010	NZ3964	Marsden Hall	John O'Reilly
	NI7205645	Quarry Marsdon Hall	-
12-Jun-08	NZ395645	Marsden Hall	A & G

		Quarry	Young
28/06/10	NZ4064	Marsden Lime	Julia
		Kilns	Quinonez
		Merry Knowle	Graham,
11-Sep-80	NZ345319	Quarry CWS 7.5	Rev G G.
		Merry Knowle	Valerie
Jul-91	NZ345320	Quarry CWS 7.5	Standen
22/06/10	NZ334543	Penshaw Hill	McLay, A
Jul-98	NZ365445	Pig Hill SSSI	Coles, A.
			English
1992	NZ365444	Pig Hill SSSI	Nature
20-Jun-92	NZ3244	Pittington	Boyce, R.
2005	NI72227	Old	52
2005	NZ3237	Quarrington Quarrington	E3
		Hill and	
		Coxhoe Bank	
02-Aug-06	NZ331376	Plantation	Andy Mclay
01/07/10	NZ332373	Quarrington	D Mitchell
	NZ341375	Hill	
		Grasslands	
		SSSI	
		Raisby Hill	John Liam
11-Aug-09	NZ335355	Grassland SSSI	Durkin
40/07/07	N7007055	Raisby Hill	CM Port and
10/07/07	NZ337355	Grassland SSSI	R Jackson
		Red Briar Bank,	
18-May-		Quarrington	
80	NZ329386	Hill	GGG
		Rough Furze	
		Quarry CWS	
11-Aug-09	NZ318324	7.27	J L Durkin
		Running	
		Waters	
22-Aug-06	NZ334403	Quarry	Andy Mclay
2010	NZ419519	Ryhope	J L Durkin
2010		Denemouth	
18-Aug-92	NZ413465	Seaham	GGG Alex
26/07/07	NZ329418	Sherburn Hill	Staddon
	112323410	Sherburn Hill,	John Liam
11-Sep-07	NZ326418	west	Durkin
•	NZ3872	South Shields	J Durkin &
26-Apr-06	6382	Golf Course	Julie Stobbs
	NZ3960	South Shields	HS/FC for E3
18-Aug-05	6377	Golf Course	Ecology
20/11/08	NZ300329	The Carrs SSSI	Alison Hiles
14/06/06	NZ310326	Thrislington	G Young
10-Jul-80	NZ318327	Thrislington	GGG
28-Jun-80	NZ318330	Thrislington	Graham,
	NZ319329		Rev G.G.
	NZ319331		
10-Jun-07	NZ3132	Thrislington	A & G Young

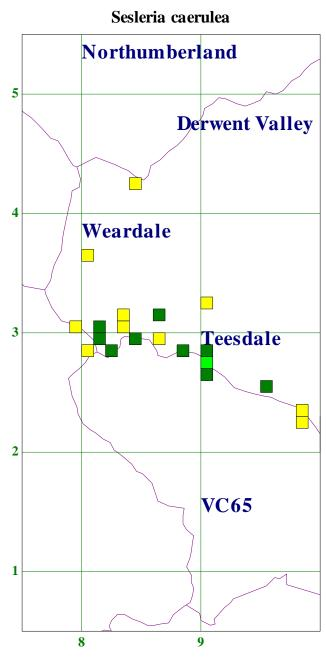
		Town Kelloe	Hunter,
12-Aug-09	NZ3537	Bank SSSI	Amanda
		Trimdon	English
1992	NZ3635	Quarry SSSI	Nature
		Tunstall	Graham,
1992	NZ395538	Cutting	Rev G.G.
10-Jul-99	NZ392546	Tunstall Hills	Coles, A.
15/07/08	NZ392540	Tunstall Hills	Alison Hiles
		Tuthill Quarry	English
1994	NZ388429	SSSI	Nature
	NZ4011	Whitburn	HS/FC for E3
08-Sep-05	6441	Golf Course	Ecology
		Wingate	
19-Jun-04	NZ3737	Quarry	A & G Young



Dales sites

0		
NY7930	Cow Green	Moira Owen
		Wood, D&
NY8429	Cetry Bank	Woods, M
		1 & C
NY8328	Cronkley Fell	O'Reilly
NZ003218	Great Wood	GGG
		Wood, D &
NY8828	High Force	Woods, M
NZ0213	Kilmond Scar	English
NZ0313	SSSI	Nature
NY8631	Langdon Beck	Schober, M
NZ003218	Great Wood	GGG
NY8166		
2943	Red Sike	A & G Young
		Wild Flower
NY903280	Winch Bridge	Society
NY8150	Slapestone	
3042	Sike	A & G Young
	The Stang,	
	Hope Scar,	Moira J.
NZ033076	CWS 6.6	Owen
	The Stang,	
	Hud Scar,	Moira J.
NZ037081	CWS 6.6	Owen
NZ037081 NZ111145	CWS 6.6 Whorlton	Owen GGG
	Whorlton	
	Whorlton Winch Bridge	GGG
	Whorlton Winch Bridge	GGG
	NY8429 NY8328 NZ003218 NZ003218 NY8828 NZ0213 NZ0313 NZ0313 NY8631 NY8631 NY8631 NY8631 NY8631 NY8631 NY8166 2943 NY8166 2943 NY8166 2943	NY8429Cetry BankNY8328Cronkley FellNZ003218Great WoodNY8828High ForceNZ013Kilmond ScarNZ0313SSSINY8631Langdon BeckNZ003218Great WoodNY8631Eargdon BeckNY8166Red Sike2943Kel SikeNY903280Winch BridgeNY8150Slapestone3042SikeThe Stang, Hope Scar, CWS 6.6The Stang,





Night Flowering Catchfly

National Status	Vulnerable	National Status	None	
County Status	Extinct	County Status	Rare	
				7

Formerly frequent in the east of the county, the only modern records are from wild flower meadow seed mixes.

1999	Cleadon Hills	NZ3863	Boyce, Mr R.	
------	----------------------	--------	--------------	--

Silene uniflora

Sea Campion

National Status None County Status Rare

Aug 2005	NZ3964	Marsden (Old Hall) Quarry, LNR	E3
2009	NZ4935	Hart Warren Railway Embankment	Martin Allen

Sium latifolium Greater Water-parsnip

National StatusEndangeredCounty StatusExtinct

Recorded from a pond near Friar's Goose, in Gateshead, in the Winch (1805) and Baker and Tate (1867) Floras, but never subsequently. There is a Winch specimen in the Great North Museum.

No recent records

Sorbus rupicola

Rock Whitebeam

National Status	Scarce
County Status	Scarce

In upper Teesdale, mainly on vertical crags in the gorge of the Tees downstream of High Force. Most are shrub sized, with the largest trees at the main vc65 site, Holwick Scar. The total population is 70 to 80 plants.

High Force, below waterfall, south side (vc65). This is the main site on the vc65 side of the Tees, with 20-30 plants, including the largest trees. Access here is very difficult. Identification material was sampled from the top of the cliff, and the rough count done with binoculars from the Durham side of the river. There may also be *Sorbus aria* or another *Sorbus* here.

High Force, below waterfall, north side near High Force Hotel (vc66), one shrub, seen with binoculars.

Dine Holm Scar, above High Force, one tree 2007 Dr Margaret Bradshaw.


Crags below Winch Bridge. This is the main site on the vc66 side, with 40 plants. Access to the trees here is feasible when the river is low. They can also be viewed from the vc65 side of the river. There is a single, much larger tree on the south side.

One shrub on the south bank of theTees just above Winch Bridge, found by Stuart Hedley.

There is a single planted tree just north of the Bowlees Visitor Centre.

Holwick Scars vc65. Six trees on the upper part of the scars, access here is very difficult. Identification material was sampled from the top of the cliff, and the count done with binoculars from below. These trees have more apiculate leaves than the Rock Whitebeams elsewhere in Teesdale.

24/10/13	NY881284(some)	High	John Durkin
		Force,	
		south side	
	NY880283(most)	of river	
		River Tees	
		banks,	
Aug-07	NY88502857	High Force	John Durkin
01/09/07	NY90202693	Holwick	John Durkin
	NY90582671	Scars	
	NY90272692		
		Holwick	Lucy
17/08/11	NY9000227035	Scars	Hollingworth
	NY90328		
24/10/13	27942	Low Force	John Durkin
		Winch	John Durkin
		Bridge	
	NY906276	Crags,	
13/10/10		south side	
		Dine Holm	
2007	NY8628	Scar	M Bradshaw
		Winch	
		Bridge,	
13/10/10	NY90572762	south side	John Durkin
-, -, -		Winch	John Durkin
		Bridge	
		Crags	
		(west	
24/10/13	NY90702765	limit)	
		Winch	John Durkin
		Bridge	
		Crags (east	
24/10/13	NY90812748	limit)	
_ , _ 0, 10		Bowlees	
		Visitor	
24/10/13	NY90692821	Centre	John Durkin
24/10/13	11130032021	Centre	



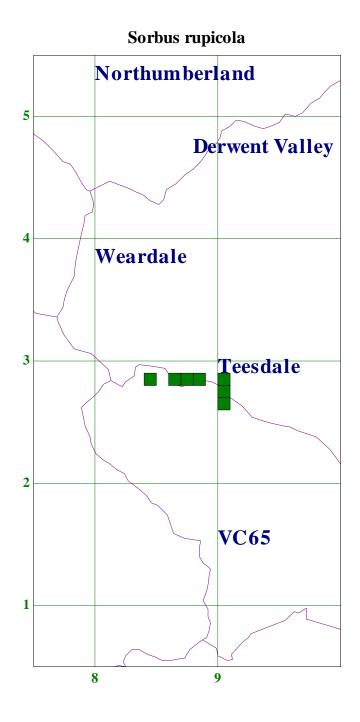
Rock Whitebeams, vc65 below High Force.



Rock Whitebeam habitat, VC65 on the left, below High Force.



Holwick Scar (Lucy Hollingworth).



Sparganium angustifolium Floating Bur-reed

National Status None County Status Rare

23/07/06	NZ03V	Hamsterley Forest	DTNFC
2011	NY990347	Bollihope	Shimwell, Dr
		Common, reservoir	D.W.
		near Juniper Banks	

Stellaria neglecta Greater Chickweed

National Status	None
County Status	Scarce, declining.

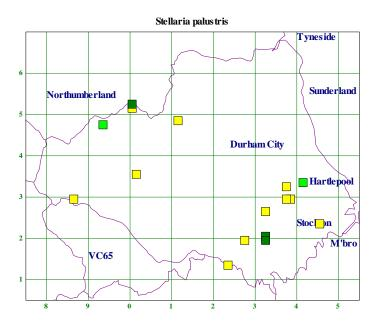
No recent records.

		Bowlhole	
1974	NZ3709	Wood	Burnip, M.
		Low	Wiggington
1976	NZ242133	Coniscliffe	M.J.
		Low	Wiggington
01/05/76	NZ373101	Middleton	M.J.
		Mount	Worthington
26/09/70	NZ268163	Pleasant	Miss H.
		Newsham	Bungard, Dr
26/05/91	NZ390110	Wood	S.J.

Stellaria palustris Marsh Stitchwort

National Status Vulnerable County Status Rare

Mainly in the River Skerne lowlands.



21 Sep 1981	NZ277196	Coatham	Graham, G.G.
		Grange Marsh	
31 Aug 2011	NZ008523	Hunter House	J L Durkin
24 Aug 1991	NY9347	Nookton Burn	Graham, G.G.
2010	NZ3219	NZ3219	Bradshaw,
			Michael
1984	NZ415334	Pike Whin Bog	English Nature
		SSSI	
Jul 1999	NZ414333	Pike Whin	Coles, Mr A.
		Moor	
14 May	NZ379294	Redcar Carrs	GGG
1981			

Stellaria pallida Lesser Chickweed

National Status	None
County Status	Scarce, declining.

No recent records.

02/06/83	NZ489364	Hart Warren	GGG
		North Gare	Appleyard,
05/05/87	NZ536283	Breakwater, nr.	P.R.
		North Gare	McAndrew
10/05/87	NZ537284	Breakwater	R.T.
		Seaton Golf	
24/04/91	NZ528292	Links	GGG

Stratiotes aloides Water Soldier

National StatusNear ThreatenedCounty StatusRare hortal

A rare hortal well established and flowering at Norwood Nature Park, in a pond created and planted for the Gateshead Garden Festival. Also established at Carter Moor, Eaglescliffe, and about 6 other sites.



Teucrium chamaedrys Wall Germander

National Status	Rare
County Status	Rare

Known since 1868 at Marsden Old Hall Quarry LWS. There are patches on the cliffs and on rocky ground.

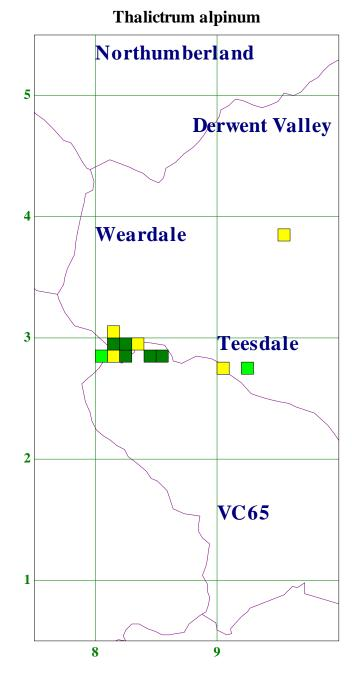
30 Jun 2007	NZ39606450	Marsden Hall Quarry	A & G Young
14 Jul 2010	NZ396645	Marsden Hall	John
		Quarry	O'Reilly

Thalictrum alpinum Alpine Meadow Rue

National StatusA "Scottish" speciesCounty StatusRare

Teesdale has a large proportion of the English distribution of this plant.

]
	NY8176	Cow Green	
22/08/07	2971	exclosure	A & G Young
			Wild Flower
22/06/05	NY8528	Cronkley Fell	Society
02/07/06	NY82J	Cronkley Fell	J & C O'Reilly
18/06/06	NY8428	Cronkley Fell	CNFC
		Low Ravelin	
		verge with	Malaria
Jun-91	NY925274	lead spoil, CWS 6.01	Valerie Standen
Juli-91	NT925274	Widdybank	Peacock,
09/06/91	NY8129	Fell	Miss H.
1976	NY813294	Widdybank	M Bradshaw
	NY813295	Fell	& Alison
	NY813296		Jones
	NY814294		
	NY814295	-	
	NY814296		
	NY815294	-	
	NY815295		
	NY815296		
	NY814299	-	
	NY815299		
	NY819290		
	NY818290		
	NY818291		
	NY816292		
	NY820288		
	NY820289	1	
	NY821288	1	
	NY821289	1	
	NY819289	1	
	NY818289	1	
		Above Wild	M Schober
15/09/09	NY824295	Scar	



Tilia platyphyllos

Large Leaved Lime

National Status County Status Scarce Scarce, planted

There are planted trees in a number of woodlands, for example at Rowlands Gill, Chester Dene, Ray Gill Wood and Hawthorn Dene. There is an old multi-stemmed tree on the riverbank at Winlaton Mill.

Tofieldia pusilla Scottish Asphodel

National StatusA "Scottish" speciesCounty StatusScarce

This species is included in the Rare Plant Register because, while it is not scarce in Great Britain, Durham has most of the English population.

In montane flushes and by upland burns in upper Teesdale.

Tofieldia pusilla

 Northum berland

 Derwent Valley

 Weardale

 Teesdale

 VC65

 VC65



9

8

		Allotment SW	John
07/08/09	NY850300	of Sayer Hill	O'Reilly
30/06/06	NY8429	Cetry Bank	Wood, D &
	NY815305	Cow Green	Woods, M
02/07/95	NY816295	Cow Green	Young, G.
22/08/07	NY8125	Cow Green	A & G Young
01/06/03	NY817296	Red Sike	A & G Young
18/06/06	NY82P	Cronkley Fell	CNFC
10/00/00	NY84128	cronkicy ren	John
12/08/09	30954	Sand Sike	O'Reilly
•••	NY84338		John
08-Jul-09	30938	Sand Sike	O'Reilly
26-Jun-91	NY818294	Widdybank	Rich, Dr T.
1976	NY809303	Widdybank Fell	М
	NY813294		Bradshaw
	NY813295		& Alison
	NY813296		Jones
	NY814293		
	NY814294		
	NY814295		
	NY814296		
	NY815292		
	NY815292		
	NY815295		
	NY815296		
	NY818290		
	NY819289		
	NY819290		
	NY820288		
	NY820289		
	NY821289		
	NY821290		
03-Jul-09	NY8331	Widdybank Fell	M Schober
10/09/13	NY8151	Slapestone	J L Durkin
	3043	Sike	and SNH
	NY8150		
	3043 NY8150		
	3042		
	3072	Widdybank	Graham,
15-Sep-81	NY846302	Pasture	Rev G G.
2008	NY837299	Widdybank	Jeremy
	NY847304	Pasture	Roberts
		Widdybank	Graham,
01-Jul-84	NY839299	Pasture	Rev G G.
		Widdybank	McCutcheo
27-Jul-96	NY8330	Pasture	n D.E.

Torilis nodosa Knotted Hedge-Parsley

National Status No County Status So

None Scarce Turritis glabra

Tower Mustard

National Status County Status Endangered Extinct

There are no recent records.

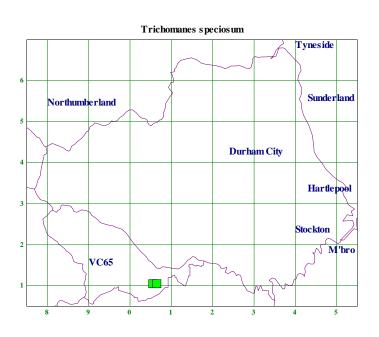
16 Jun 1999	NZ506247	Greatham	Jenkins, Mr J.
		Creek	
14 Jun 1996	NZ510252	ICI Number 4	Coles, A.
	NZ517245	Brinefields	
06 Jan 1993	NZ4011	Aislaby Wood	Lowe, Dr C.

Trichomanes (Vandenboschia) speciosa Killarney Fern

National StatusVulnerable. Habs Regs.County StatusRare

Known only as the gametophyte from the Brignall Banks area of the River Greta. There is similar habitat in upper Deepdale and below the Sneap at the Derwent Gorge NNR.

29/11/99	NZ062108	Gill Beck,	A D Headley
		Brignall Banks	
29/11/99	NZ055103	Hening Wood,	A D Headley
		Brignall Banks	



Trichophorum cespitosum Northern Deergrass

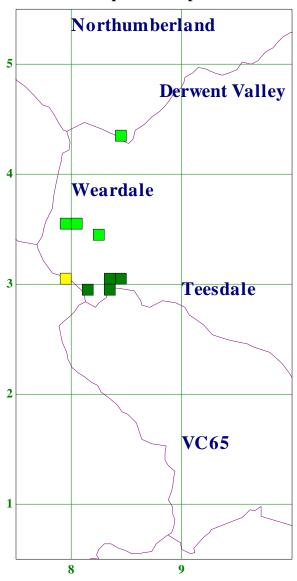
Trichophorum x foersteri Hybrid Deergrass

National Status	Nationally Rare
County Status	Rare

The hybrid was identified from a British Museum specimen from Widdybank, collected in 1905, by T J Foggitt.

Both Northern Deergrass and the hybrid were discovered at Widdybank Pasture in 2008, (J Roberts) and at Red Syke, NY8129, in 2010 (MEB).

The distribution of this plant in County Durham is still largely unknown.



Trichophorum cespitosum

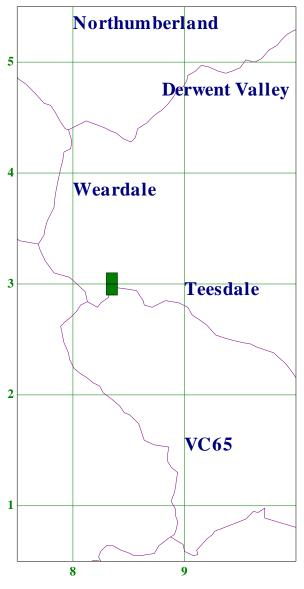
Species

2008	NY837299	Widdybank Fell	Jeremy Roberts
2008	NY847304	Widdybank	Jeremy Roberts
2008	NY837304	Widdybank	Jeremy Roberts
2008	NY835303	Widdybank	Jeremy Roberts
2008	NY842301	Widdybank	Jeremy Roberts
		Pasture	
2010	NY8129	Red Syke	MEB

Hybrid

2008	NY837299	Widdybank Fell	Jeremy Roberts
2008	NY837304	Widdybank	Jeremy Roberts

Trichophorum cespitosum nothosubsp. foersteri



Trifolium striatum

Knotted Clover

National StatusNoneCounty StatusScarce, declining.

The Usworth record is from a "wild flower seed mix"

		Hart	
15/06/85	NZ4835	Station	Appleyard, P.R.
21/08/09	NZ319587	Usworth	J L Durkin
		Whitburn	J L Durkin
1986	NZ402645	Golf Course	
		Whitburn	J L Durkin
1997	NZ402644	Golf Course	

Valerianella dentata Narrow-fruited Cornsalad

National Status Endangered County Status Rare

The most recent record is in 1974.

11/09/74 NZ363145	High Goosepool	Burnip, M.
-------------------	----------------	------------

Scarce

Railway Track,

plum trees area

David

Green

-

Verbascum lychnitis White Mullein

National Status

1999

Ulex gallii

Western Gorse

National Status County Status

None Rare

04 Sep 76	NZ133395	Hedleyhope Colliery	Graham, Mrs P.S.
15 Sep 77	NZ270431	D.L.I. Museum	Hall, Mr D.

	County S	otatus	Rare	
	10/07/09	NZ2461	Gateshead	J L Durkin
	10/07/09	NZ2557	Tyne Yard	J L Durkin
ĺ	10/07/09	NZ2656	Tyne Yard	J L Durkin
			Stockton-	
			Darlington	

NZ344140

Utricularia vulgaris Greater Bladderwort

National Status None County Status Rare

24/04/2011	Ryton Willows,	NZ1523	J L Durkin
	Glebe Pond	6495	
Jul 1968	Slapestone Sike	NY8130	Bellamy, Prof D.J.
26 Aug 1996	Stargate	NZ1663	McCutcheon
			D.E.

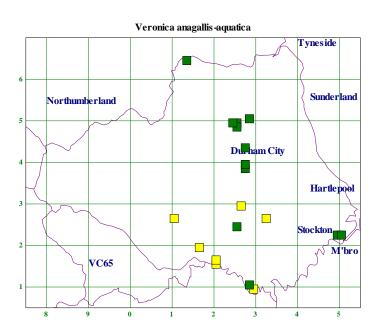


Veronica anagallis-aquatica Blue Water-speedwell

National StatusNoneCounty StatusScarce, declining as a
native, but often planted.

Planted sites now (2013) take this species out of the RPR criteria. This is the case with several aquatic species.

09 Jul 2007	NZ1364	Clara Vale	Pollinger, Mr. B.
		Nature Reserve	
15 Jun 2004	NZ249491	Waldridge Fell	John Durkin
		Ponds	
2006	NZ2507	Daisy Hill, N to	John Durkin
	4902	S, 4 th	
2006	NZ2509	Daisy Hill, N to	John Durkin
	4898	S, 6th	
2006	NZ2511	Daisy Hill, N to	John Durkin
	4894	S, 7th, =big	
		pond	
01 Jul 2004	NZ257242	School Aycliffe	John Durkin
		LNR	
21 Jun 2011	NZ2738	Butterby	John Durkin
		Oxbow SSSI	
21 Jun 2011	NZ2739	Butterby	John Durkin
		Oxbow SSSI	
2004	NZ2743	Barkers Haugh,	John Durkin
		long pond	
21 Jul 2009	NZ2810	Hell Kettles	Simpson, Gordon
			and Dyke, Judith
2008	NZ284500	Chester le Street	John Durkin
		riverside pond	
28/08/08	NZ4922	Haverton Hill	John Durkin
28/08/08	NZ5022	Saltholme Pools	L.L. D. L.L.



Vicia lathyroides Spring Vetch

National Status None County Status Rare

02 May 1972	NZ499356	Hartlepool	Mcandrew, RT
		North Sands	
02 May 1972	NZ502352	Hartlepool Slake	GGG
30 Jul 2000	NZ5328	Seaton Sands	DTNFC

Vicia sylvatica

Wood Vetch

Viola canina

National Status

County Status

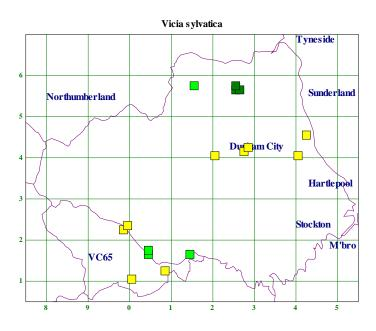
Heath Dog Violet

Near Threatened

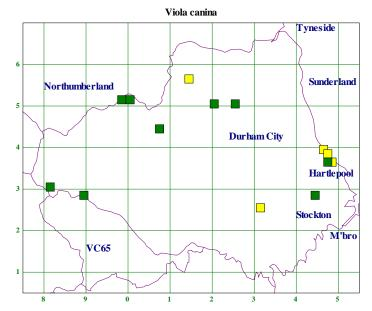
Scarce

National Status County Status None Scarce, declining.

10-Jun-98	NZ142162	Winston Bridge	DTNFC
2012	NZ047171	Flatts Wood	Fal Sarker
02-Jul-92	NZ044170	Flatts Wood	Peacock, H.
23-Jun-94	NZ046169	Flatts Wood	Sykes, M.
1991	NZ157575	Lintzford	Boyce, R.
1972	NZ2842	Pelaw Wood	Halfhide JE
15-Jul-09	NZ258571	Tyne Yard	J L Durkin
15-Jul-09	NZ260569	Tyne Yard	J L Durkin



07/05/05	NY8130	Widdybank Fell	DTNFC
		B6277, W of	Keith Bowie,
		Ettersgill	Keith
		junction, N	Cunningham,
29/05/03	NY891284	verge	Frank Daly.
		N of Carrick's	Keith Bowie,
		Corner, minor	Keith
		road, east	Cunningham,
05/06/03	NY983519	verge.	Frank Daly.
		B6306, S of	Keith Bowie,
		Pow Hill	Keith
		Country Park,	Cunningham,
05/06/03	NZ001511	east verge.	Frank Daly.
Jun-04	NZ070444	Burnhill	Stobbs, J. et
		Junction &	al.
		Longburn Ford	
		LWS 1.51	
		Ousterley	John Durkin
		Wood LWS	and Julie
May-02	NZ207508	1.50	Stobbs
		Sunderland	Graham
06/07/00	NZ4428	Lodge Wood	Megson
			Graham
May-00	NZ4736	Hart railway	Megson





Viola rupestris Teesdale Violet

National Status	Nationally Rare
County Status	Rare

Open and eroded areas in short turf on the sugar limestone of Widdybank Fell. Formerly also at Slapestone Sike, now under the Cow Green Reservoir.

County Durham has a significant proportion of the national distribution of this species.

Conservation- All of the sites are in the Upper Teesdale Nature Reserve.

		Cow Green	Ann &
		Nature Trail,	Gordon
21/05/08	NY817296	Exclosure	
Jul-05		Falcon Clints	Young J L Durkin
	NY820281		
1995	NY8130	Rod's Vein	Findlay, I.
	NIV 04 0 2 0 4		Wood, D&
01-Jul-06	NY819291	Widdybank Fell	Woods, M
			Wood, Mr
02-Jul-93	NY8229	Widdybank Fell	D.C.
		Widdybank	
		Fell, clearing	Ann &
		up from Red	Gordon
21/05/08	NY81812938	Sike	Young
		Above Wild	M Schober
15/09/09	NY824295	Scar	
1976	NY810302	Widdybank Fell	М
	NY810303		Bradshaw
	NY811302		& Alison
	NY812302		Jones
	NY814296		
	NY814297		
	NY815295		
	NY815296		
	NY815297		
	NY816294		
	NY817290		
	NY817291		
	NY818289		
	NY818290		
	NY818291		
	NY819289		
	NY819290		
	NY820288		
	NY820289		
	NY821288		

Viola rupestris x riviniana Hybrid Violet

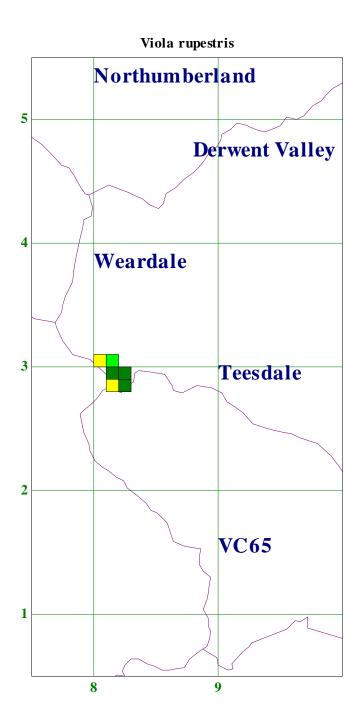
National Status Vulnerable County Status Rare

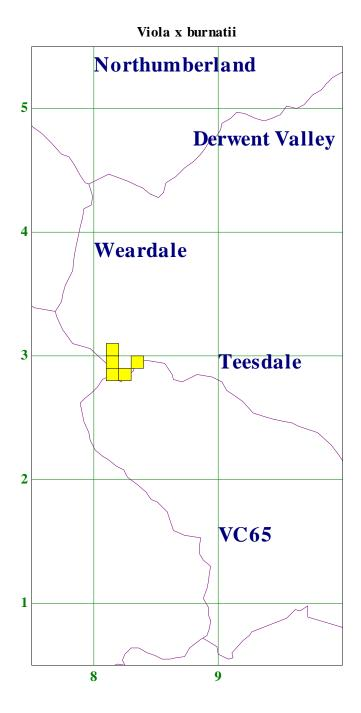
County Durham has a significant proportion of the national distribution of this hybrid.

On the sugar limestone at Widdybank Fell with the *rupestris* parent. There are no recent records.

Conservation- Most of the sites are in the Upper Teesdale Nature Reserve.

1977	NY8329	Widdybank Farm	Bradshaw, Dr ME
1976	NY814297	Widdybank	M Bradshaw &
	NY810302	Fell	Alison Jones
	NY810303	1	
	NY820288		
	NY820289		
	NY819289]	
	NY818290		



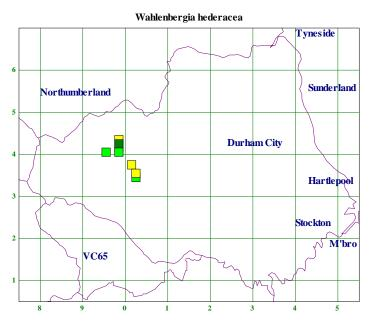


Wahlenbergia hederacea Ivy-leaved Bellflower

National Status I County Status

Near Threatened Scarce

Well established in Weardale, in the upper part of Stanhope Burn and at Fine Burn.



		Burnhope	McCutcheon,
05/09/98	NY9840	Burn	D.E.
		Stanhope	A and G
25/07/98	NY984(5)429(0)	Burn	Young
27/07/08	NY985419	Stanhope	Andy Mclay
		Burn	
	NY985421		
31/07/02	NY985(5)428(0)	Stanhope	A & G Young
	NY985(0)428(5)	Burn	
		Fine Burn	Valerie
Jul-91	NZ025344	LWS 3.0.8	Standen



Photographed in County Durham by UKWildflowers.com

Woodsia ilvensis Oblong Woodsia

National Status	Endangered
Local Status	Rare, re-introduced

County Durham has a significant proportion of the national distribution of this species.

This fern was known from Falcon Clints and from Cronkley Scar from 1821 until the last specimens were collected, perhaps as late as 1950.

It has recently been re-introduced by Natural England to some of its former sites, using plants of Scottish, Welsh and Lake District origin. A good proportion have survived, but there is no sign of second generation plants yet.

		Falcon	
		Clints,	
		behind old	John Liam
10/09/13	NY81602847	sheep-fold	Durkin
		Cronkley	John Liam
09/09/13	NY8329	Fell	Durkin

Zostera marina

Common Eelgrass

National Status County Status Near Threatened Extinct

Edges of salt marshes.

No recent records

Conservation- All of the sites are in the Upper Teesdale Nature Reserve.



Dwarf Eelgrass

National Status County Status Vulnerable Extinct

Edges of salt marshes.

No recent records

Bibliography

Baker, J.G. & Tate, G.R. (1868) A new flora of Northumberland and Durham, with sketches of its climate and physical geography. Trans. Nat. Hist. Soc. Northumb., 2, 1-316. (available in modern reprints and free downloads).

Bradshaw, Margaret E. (ed) (2003) The Natural History of Upper Teesdale Durham Wildlife Trust

Cope, Tom and Gray, Alan (2009) Grasses of the British Isles BSBI

Durham Wildlife Trust (2007) *MAGical Meadows and the Durham Magnesian Limestone.* Durham Wildlife Trust.

Graham, G. G., (1988). *The Flora and Vegetation of County Durham,* Durham County Conservation Trust.

Lawrence, Ian (1994) A Guide to the Wild Flowers of Cleveland Cleveland County Council

Lowe, Christopher, (1990) Plants of Upper Teesdale Christopher Lowe

Rose, F & O'Reilly C (2006). The Wild Flower Key. Frederick Warne, London.

Stace, C. (2010). New Flora of the British Isles. Cambridge University Press, Cambridge. 3rd ed.

Stewart, A, Pearman, D A and Preston, C D (1994) Scarce Plants in Britain JNCC

Swan, G. A., (1993). *Flora of Northumberland*. The Natural History Society of Northumbria, Newcastle-upon-Tyne.

Wigginton, M J (1999) British Red Data Books 1 Vascular Plants JNCC

Winch, N. J, Thornhill, J and Waugh, R. (1805) *"The botanists guide through the counties of Northumberland and Durham".* Hodgson.

Winch, N.J. (1831) Flora of Northumberland and Durham. T. & J. Hodgson. Newcastle. (available as a download pdf from Flora of North East England)

Site Index

Beacon Hill, 15, 97, 109, 140 Billingham Bottoms, 17, 124 **Bishop Auckland**, 37, 47, 94 Bishop Middleham, 72, 73, 155, 159 **Bishop Middleham Quarry**, 72, 97 Blackhall, 38, 44, 64, 95, 104, 140, 150 Blackhall Rocks, 38, 64, 95, 104, 140, 150 Blue House Gill, 44, 64, 140, 146 **Bollihope**, 105, 118 Bowlees, 20, 29, 47, 59, 130, 137, 143, 165, 166 Brasside, 104, 123, 127 Brockers Gill, 20, 22, 29, 32, 33, 34, 36 Burnhope Head, 155, 158 Burnhope Reservoir, 100 Burnhope Seat, 70, 158 Cassop Vale, 8, 59, 66, 140, 159, 160 Castle Eden Dene, 8, 63, 125, 131, 146, 148, 150, 160 Cauldron Snout, 35, 70, 137 Cetry Bank, 46, 47, 53, 55, 77, 85, 99, 107, 142, 162, 171 **Chopwell**, 94, 148 Cornriggs, 21 Cow Green, 37, 52, 53, 85, 115, 155, 169, 171, 179 Crimdon Dene, 15, 44, 124, 150 Crimdon Denemouth, 15, 104 Cronkley Bridge, 22, 47, 48, 77, 87, 141 Cronkley Fell, 54, 55, 56, 68, 73, 80, 86, 88, 89, 102, 105, 107, 115, 131, 137, 141, 162, 169, 171, 182 Cronkley Scar, 26, 35, 105, 133, 137, 182 Darlington, 7, 10, 18, 59, 134, 140, 174 Dead Stones, 153, 158 Deepdale, 8, 81, 94, 122, 148, 172 Dent Bank, 26, 29, 35, 48, 137 Dine Holm Scar, 165 Eaglescliffe, 37, 168 Eggleston, 21, 22, 26, 29, 48, 105, 115, 143, 148 **Egglestone Abbey**, 148 Falcon Clints, 53, 55, 80, 105, 111, 133, 135, 141, 155, 179, 182 Flatts Wood, 29, 33, 48, 94, 97 Folly Top, 21, 29, 30 Force Garth, 26, 30, 32 Forest-in-Teesdale, 30, 53, 65, 76, 80, 118, 142

Gateshead, 4, 10, 13, 156, 163, 168, 174 Gibside, 13, 94, 111, 148 Great Wood, 137, 162 Greatham, 15, 16, 17, 45, 149 Greatham Creek, 45, 149 Greenabella, 17, 44 Hamsterley, 9, 22, 23, 28, 83, 105, 111, 137, 146 Hamsterley Forest, 9, 83, 105, 111, 137, 146 Hannah's Meadows, 21, 65 Hart Warren, 15, 16, 44, 66, 74, 97, 110, 120, 138 Hartlepool, 10, 15, 16, 59, 60, 138, 150 Hartlepool Golf Course, 138, 150 Hartlepool Slake, 15, 60, 150 Harton Downhill, 10, 109 Harwood, 9, 21, 26, 30, 31, 35, 53, 76, 85, 87, 136, 142, 144, 158 Hawthorn, 3, 8, 63, 66, 97, 125, 148, 150, 169 Hells Kettles, 124 High Force, 48, 76, 105, 106, 111, 131, 137, 138, 144, 162, 165, 166 Holwick, 26, 27, 30, 33, 35, 36, 87, 106, 138, 165 Holwick Head Bridge, 26, 27, 35, 36, 138 Holwick Scars, 106, 165 Horden, 44, 63, 64, 97 Horsleyhope, 65, 130 Ireshopeburn, 23, 69 Killhope, 115, 118, 123 Kilmond Scar, 109, 162 Knitsley Fell, 106, 111 Lands Wood, 94 Langdon Beck, 20, 21, 27, 28, 29, 30, 31, 36, 46, 48, 85, 87, 107, 115, 142, 143, 144, 162 Low Force, 48, 87, 165 Marsden Hall Quarry, 160, 168 Mickle Fell, 56, 57, 87, 115, 116, 118, 153, 155 Middleton in Teesdale, 21, 27, 30, 31, 77, 98, 149 Middleton Quarry, 48, 88, 141 Nag's Head, 158 Newbiggin, 31, 33, 34, 59, 123 North Gare, 15, 44, 49, 150 Paddock Hill, 94 Path Head Quarry, 156

Peghorn Lodge, 98, 158 Pike Whin, 167 **Pittington**, 66, 160 Pont Burn Wood, 95 Raisby, 66, 69, 72, 160 Red Sike, 55, 77, 102, 114, 115, 142, 162, 171, 179 Redcar Carrs, 167 River Tees, 2, 9, 22, 27, 40, 43, 45, 52, 77, 106, 111, 138, 144, 148, 165 **Rookhope Burn**, 33, 76, 77 **Running Waters**, 161 Ryton Willows, 13, 37, 95 Sand Sike, 48, 53, 77, 85, 142, 171 Seal Sands, 15, 17 Seaton Carew, 91, 95, 145, 150 Seaton Sands, 16 Slapestone Sike, 77, 99, 102, 111, 162, 179 Slit Wood. 59, 115 South Tyneside, 10, 124 Stanhope Burn, 181 Stargate, 174 Stockton, 10, 17, 18, 45, 174 Sunderland, 10, 12, 15, 45, 49, 62, 177 Sunderland Cleugh, 62 Swinhope, 23, 32, 88 Temple Park, 119 The Stang, 155, 162 Thornley Wood, 88, 95

Thrislington, 8, 55, 59, 66, 72, 109, 130, 140, 161 Town Kelloe, 140, 161 Tunstall Hills, 44, 66, 67, 97, 161 Tunstall Reservoir, 23, 100 Tyne Yard, 13, 83, 174 Underhurth, 32 verge, 20, 21, 22, 25, 28, 29, 30, 31, 32, 33, 59. 65. 84. 105. 118. 159. 160. 169. 177 Verge, 22, 31, 32, 59, 62, 115 Warren House, 44 West Newlandside, 62, 66 Westgate, 23, 24, 26 Whey Sike, 46, 80, 107, 143 Whorlton, 48, 91, 95, 162 Widdybank, 27, 36, 46, 47, 48, 49, 53, 54, 55, 76, 77, 80, 85, 88, 98, 99, 102, 107, 114, 131, 141, 142, 158, 169, 171, 172, 173, 177, 179 Widdybank Fell, 136, 141, 171, 179 Wildscar, 46, 53 Winch Bridge, 8, 10, 22, 32, 34, 36, 43, 76, 77, 106, 113, 130, 136, 138, 162, 165, 166 Wingate Quarry, 161 Winston, 149 Witton-le-Wear, 59, 115 Wolsingham, 24, 84, 115 Wylam, 13, 37, 74